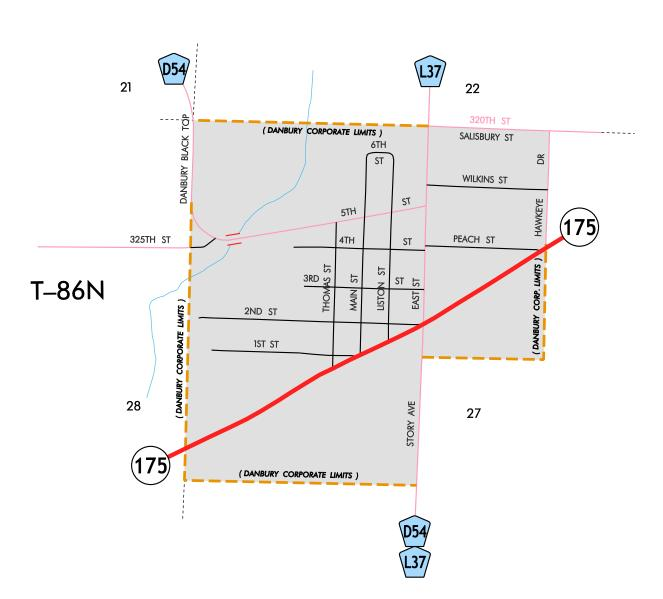
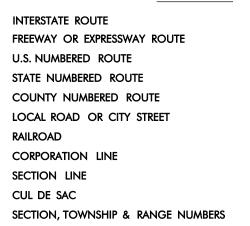
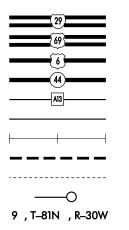
R-42W






LEGEND





SCALE IN MILES .5 0.75



HIGHWAY AND STREET MAP OF

DANBURY IOWA

PREPARED BY

IOWA DEPARTMENT OF TRANSPORTATION
DIVISION OF PLANNING AND PROGRAMMING
OFFICE OF TRANSPORTATION DATA

PHONE (515) 239–1289
IN COOPERATION WITH

UNITED STATES DEPARTMENT OF TRANSPORTATION FEDERAL HIGHWAY ADMINISTRATION

97–1817