

Iowa Mississippi River Parkway Commission IOWA GREAT RIVER ROAD **DESIGNATED ROUTE UPDATE**

DES MOINES COUNTY MAP SET

September 25, 2014

Prepared by:





The 2015 Corridor Management Plan Library for the Iowa Great River Road A comprehensive collection of data, research findings, reports, maps, and presentations which provide additional detail and support for the 2015 Corridor Management Plan of the Iowa Great River Road. Each document is referenced with a lettered icon and title. Document files can be downloaded at <u>www.iowadot.gov/iowasbyways/IAGRR-CMP.html</u> and www.ddaforum.com/DocumentLibrary.aspx.



Iowa Great River Road Designated Route Update Map atlases for the ten Iowa Great River Road counties illustrating the routing of the Byway.



Summary Report of Representative Intrinsic Qualities and Resources, Tabulation and Map Sets Report, tabulations and map county atlases of the intrinsic resources of the Iowa Great River Road.

Condition of the Road Report A review of the existing conditions associated with the Iowa Great Road using 14 key topics recommended by the Federal Highway Administration.



Iowa Great River Road Document Library An extensive listing of a wide variety of reference documents pertaining to the Mississippi River as well as the National and Iowa Great River Road.

Report of Spring 2012 Stakeholder Meetings

The 2013 Iowa Great River Road Visitor Survey

The 2013 Iowa Great River Road Resident Survey



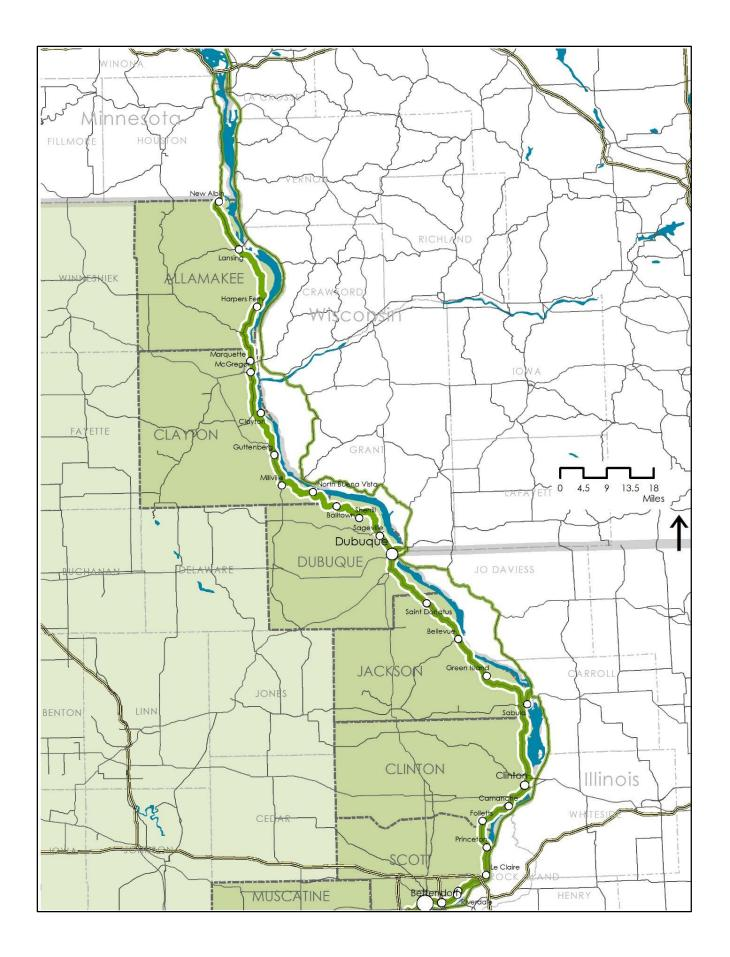
Great River Road Interpretive Plan and Tool Kit A comprehensive guide for themes and stories for interpreting the entire Great River Road.

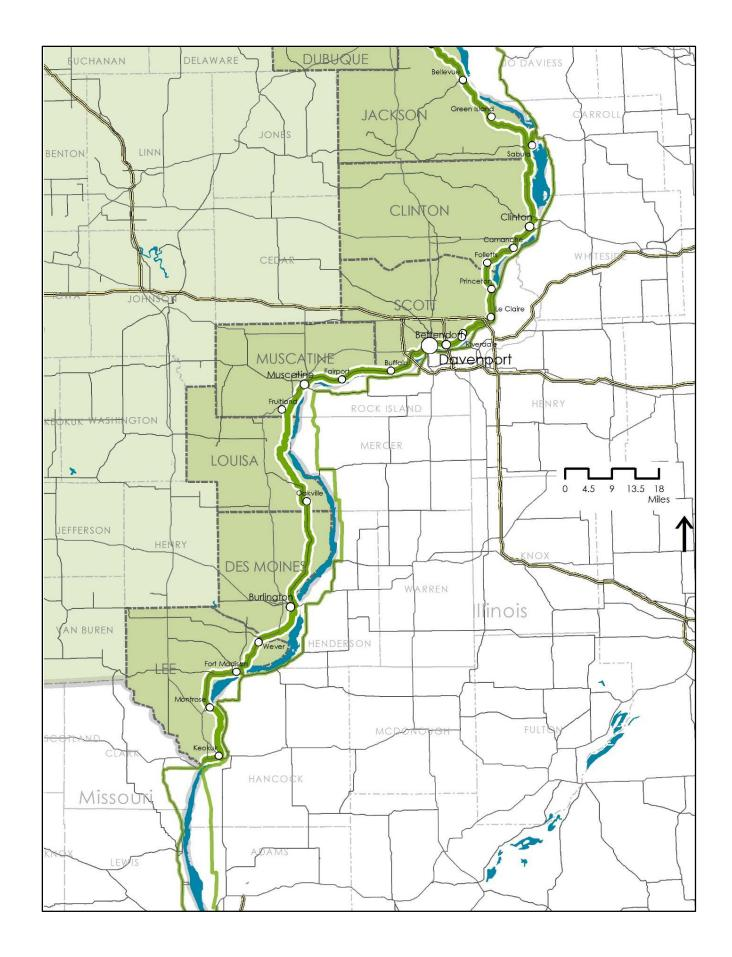
Iowa Great River Road Route Traffic Data and Safety Report A tabular presentation of traffic data and safety indicators for segments of the owa Great River Road prepared by the Iowa Department of Transportation.

Report of Spring 2014 Stakeholder Meetings

Iowa Mississippi River Parkway Commission Stakeholder List

Core Management Directions, Actions, and Financial Considerations Detailed background and descriptions of Actions and financial considerations supporting the Core Management Directions of the Iowa Great River Road.





August 25, 2014 Revised: September 16, 2014 Revised: September 25, 2014

Iowa Great River Road

Prepared by: David L. Dahlquist Associates Draft for review purposes only

Recommended Extensions and Realignments for the Official Designated Route

Allamakee C	County		
Extensions:	ID Code	Map Page	Description
	AL-01	AL 5 of 16	In Lansing, extend route from IA 26 (IA GRR) east to state border via IA 9.
Realignments:			
No Realignm	ents Reco	mmended	

Clayton Cour	nty		
Extensions:	ID Code	Map Page	Description
	CY-01	CY 2 of 19	In Marquette, extend route from IA 76 (IA GRR) east to state border via US 18 and connecting ramps.
Realignments:	ID Code	Map Page	Description
	CY-01	CY 11 of 19	In Guttenberg, realign IA GRR route from the intersection of Broadway Street and N 3rd Street (IA GRR) to travel east on Broadway Street to its intersection with River Park Drive then south on River Park Drive to its intersection with Hayden Street (IA GRR). This realignment would provided travelers with extended visibility of the Mississippi River.
	CY-02	CY 18 of 19	In the vicinity of North Buena Vista, realign the route to continue on Great River Road (C9Y) and not use Snake Street and Walnut Street.
	CY-03	CY 12 of 19	In Guttenberg, realign IA GRR route from the intersection of River Park Drive and Schiller Street (IA GRR) to travel south on River Park Drive to its intersection with Koerner Street then west on Koerner Street to its intersection with US 52 (IA GRR). This realignment would provided travelers with extended visibility of the Mississippi River and direct access to the Guttenberg Municipal MarinaA project funded in part by a NSBP grant.

Extensions:	ID Code	Map Page	Description
	DU-01	DU 11 and 12	In Dubuque, extend route from intersections of US 61 with East 9th Street and
		of 17	East 11th Street (IA GRR) northeast to state border via US 61.
	DU-02 DU 11 of 17		In Dubuque, extend route from US 61, US 52, AND US 151 (IA GRR) east to
			state border via US 20 and its connecting streets.
Realignments:			

Jackson Co	unty					
Extensions:	ID Code	Map Page	Description			
	JA-01	JA 17 and 18 of 19	In and near Sabula, extend route from intersection of US 52 and IA 64 (IA GRR) east and north to state border via US 52 and IA 64.			
Realignments:	Realignments:					
No Realignm	ents Reco	mmended				

Clinton Coun	ty		
Extensions:	ID Code	Map Page	Description
	CL-01	CL 6 of 13	In Clinton, extend route from intersection of US 67 and IA 136 (IA GRR) east to state border via IA 136.
	CL-02	CL 7 of 13	In Clinton, extend route from intersection of US 67 and US 30 (IA GRR) east to state border via US 30.
Realignments:	ID Code	Map Page	Description

CL-01	CL 10 of 13	In Comanche, reali
		Boulevard.

Extensions:	ID Code	Map Page	Description
	SC-01	SC 6 of 21	In Le Claire, exten state border via I-8
	SC-02	SC 11 of 21	In Bettendorf, exte and I-74 (IA GRR) ramps.
	SC-03	SC 14 of 21	In Davenport, exte Avenue and West West River Drive (and associated ex
	SC-04	SC 13 of 21	In Davenport, exte on Iowa Street to t E. 2nd Street to th state border.

No Realignments Recommended

Extensions:	ID Code	Map Page	Description
	MU-01	MU 9 of 12	In Muscatine, extension southeast to state
Realignments:			

Louisa County	
Extensions:	
No Extensions Recommended	
Realignments:	
No Realignments Recommended	

Des Moines (County			
Extensions:	ID Code	Map Page	Description	
	DM-01	DM 10 of 15	In Burlington, exter state border via US	
Realignments:	ID Code	Map Page	Description	
	DM-01	DM 11 of 15	To address the lon Memorial Park, a r Avenue and South intersection of Mac Avenue to the inter proposed realignm When the South M designating the Pa	

Extensions:	ID Code	Map Page	Description
			In Fort Madison, ex
	LE-01	LE 4 of 18	IA 2
			In Keokuk, extend r
	LE-02	LE 16 of 18	GRR) southeast to
Realignments:			
No Realignm	ents Reco	mmended	

lign IA GRR route existing now on US 67 to Washington

nd route from interchange of US 67 and I-80 (IA GRR) south to -80 and associated exit and entrance ramps.

tend route from interchange of US 67 (Grant and State Streets) <) south to state border via I-74 and associated exit and entrance

tend route from intersections of US 67 and US 61 Bus (Western it River Drive) (IA GRR) and the intersection of Brown Street and (IA GRR) south to state border via US 67 (Centennial Bridge) ixit and entrance ramps.

tend route from intersection of US 67 and Iowa Street, then north the intersection of Iowa Street and E. 2nd Street. Then east on he Arsenal Bridge continuing south across Arsenal Bridge to

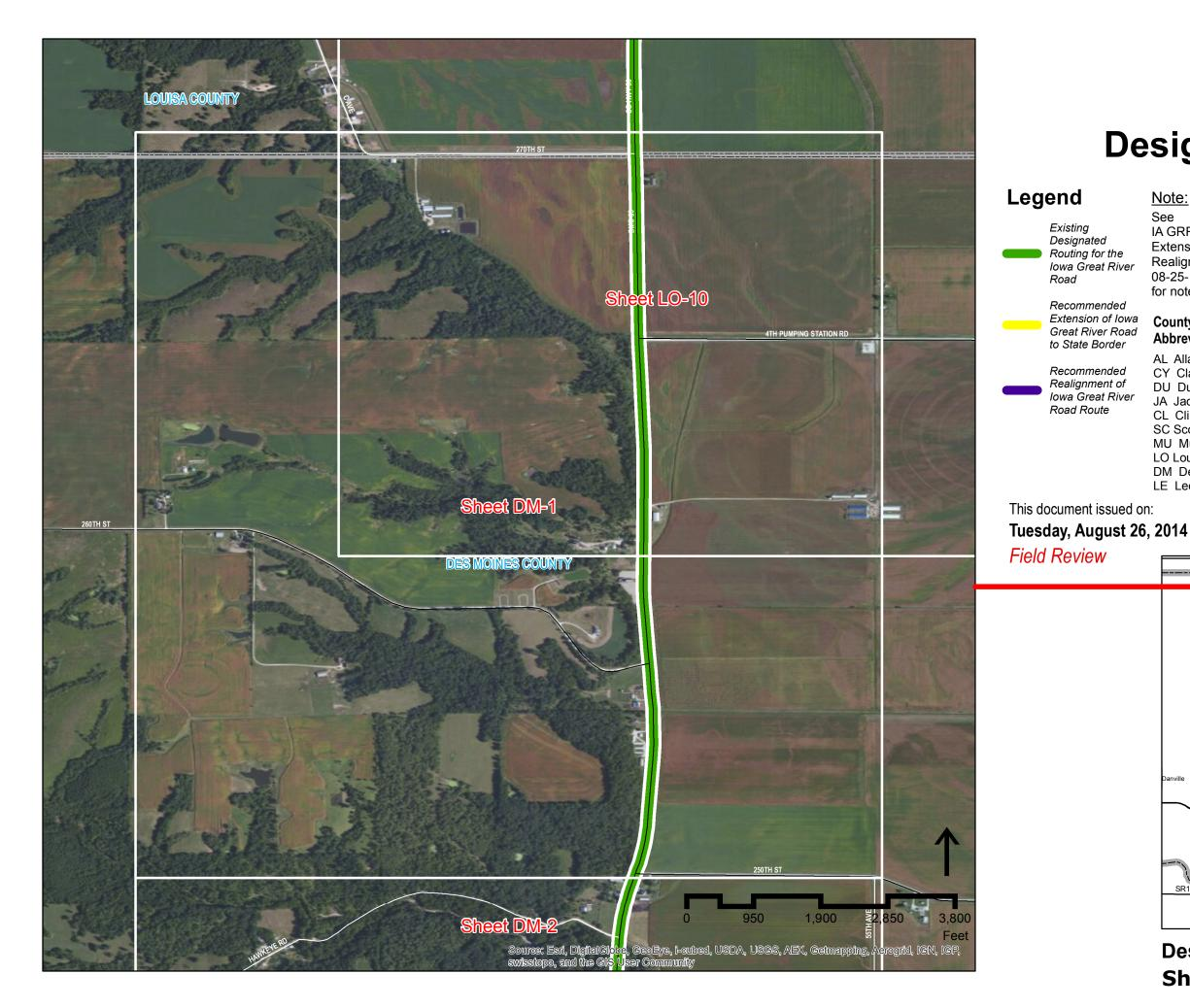
tend route from Intersection of IA 92 and IA 30 (IA GRR) e border via IA 90.

end route from North Main Street and X99 (IA GRR) east to JS 34.

ong term closure of the South Main Street bridge in Dankward realignment is recommended from the intersection of Madison th Main Drive (IA GRR) north along Madison Avenue to the adison Avenue and Harrison Avenue, then east on Harrison resection of Harrison Avenue and South Main Street where the ment would join the existing designated route of the IA GRR. Main Street bridge in the Park is reopened to vehicle traffic, Park route can be considered.

xtend route from US 61 (IA GRR) southeast to state border via

route from intersection of N 4th Street and Main Street (IA o state border via US 136



Iowa Great River Road National Scenic Byway



Designated Route Update

DAVID L. DAHLQUIST ASSOCIATES, LLC

Origin of geo-data: Iowa DOT, ESRI, Inc., and David L. Dahlquist Associates.

The opinions, findings, and conclusions expressed in this publication are those of the author and not necessarily those of the Iowa Department of Transportation or of the Federal Highway Administration.

Note:

See IA GRR Route Extension and **Realignment Report** 08-25-14 for notes

County Abbreviations

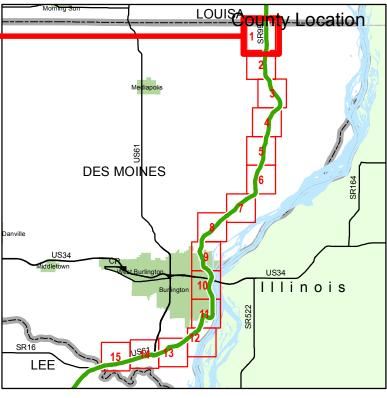
AL Allamakee

- CY Clayton
- DU Dubuque
- JA Jackson CL Clinton
- SC Scott
- MU Muscatine
- LO Louisa
- DM Des Moines
- LE Lee

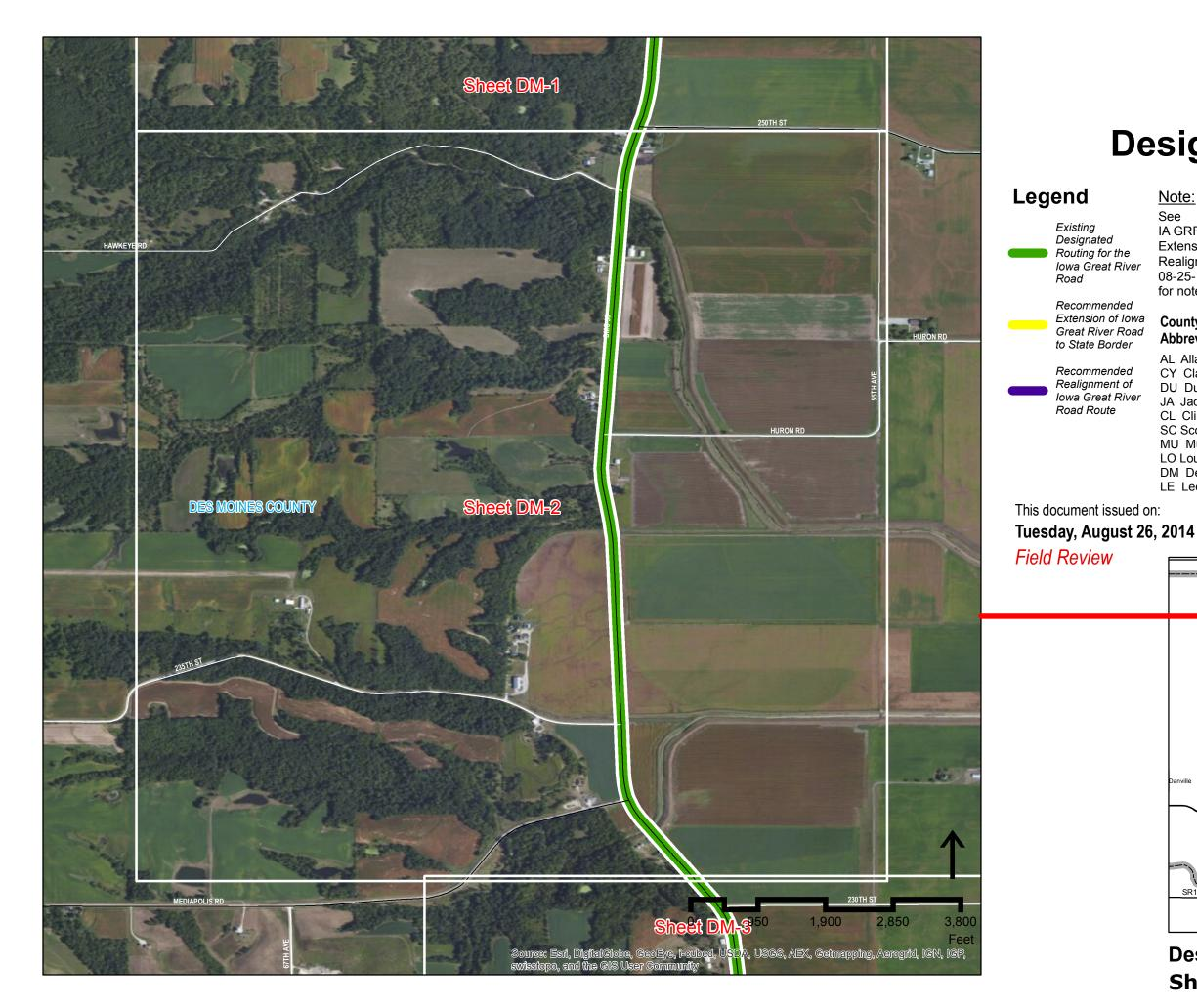
State Location

1





Des Moines County Sheet DM 1 of 15



Iowa Great River Road National Scenic Byway



Designated Route Update

Note:

See IA GRR Route Extension and **Realignment Report** 08-25-14 for notes

County Abbreviations

AL Allamakee

- CY Clayton
- DU Dubuque
- JA Jackson
- CL Clinton
- SC Scott
- MU Muscatine
- LO Louisa
- DM Des Moines LE Lee

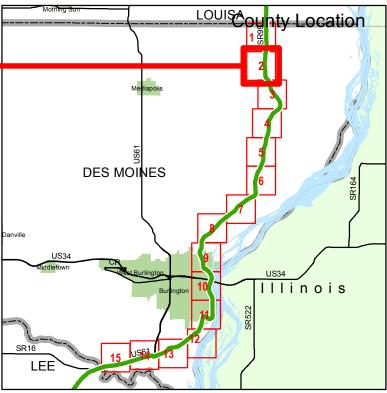
DAVID L. DAHLQUIST ASSOCIATES, LLC

Origin of geo-data: Iowa DOT, ESRI, Inc., and David L. Dahlquist Associates.

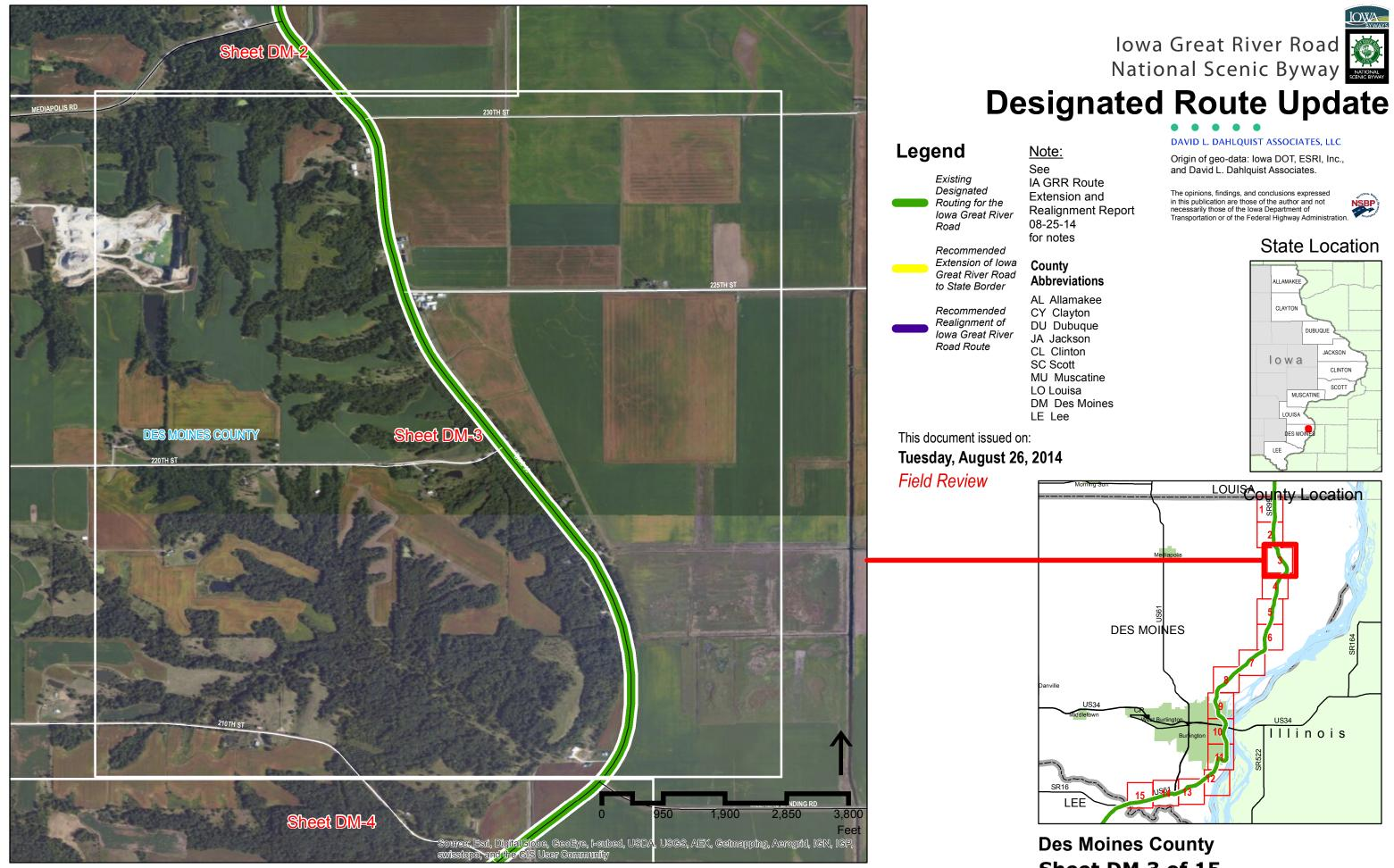
The opinions, findings, and conclusions expressed in this publication are those of the author and not necessarily those of the Iowa Department of Transportation or of the Federal Highway Administration.







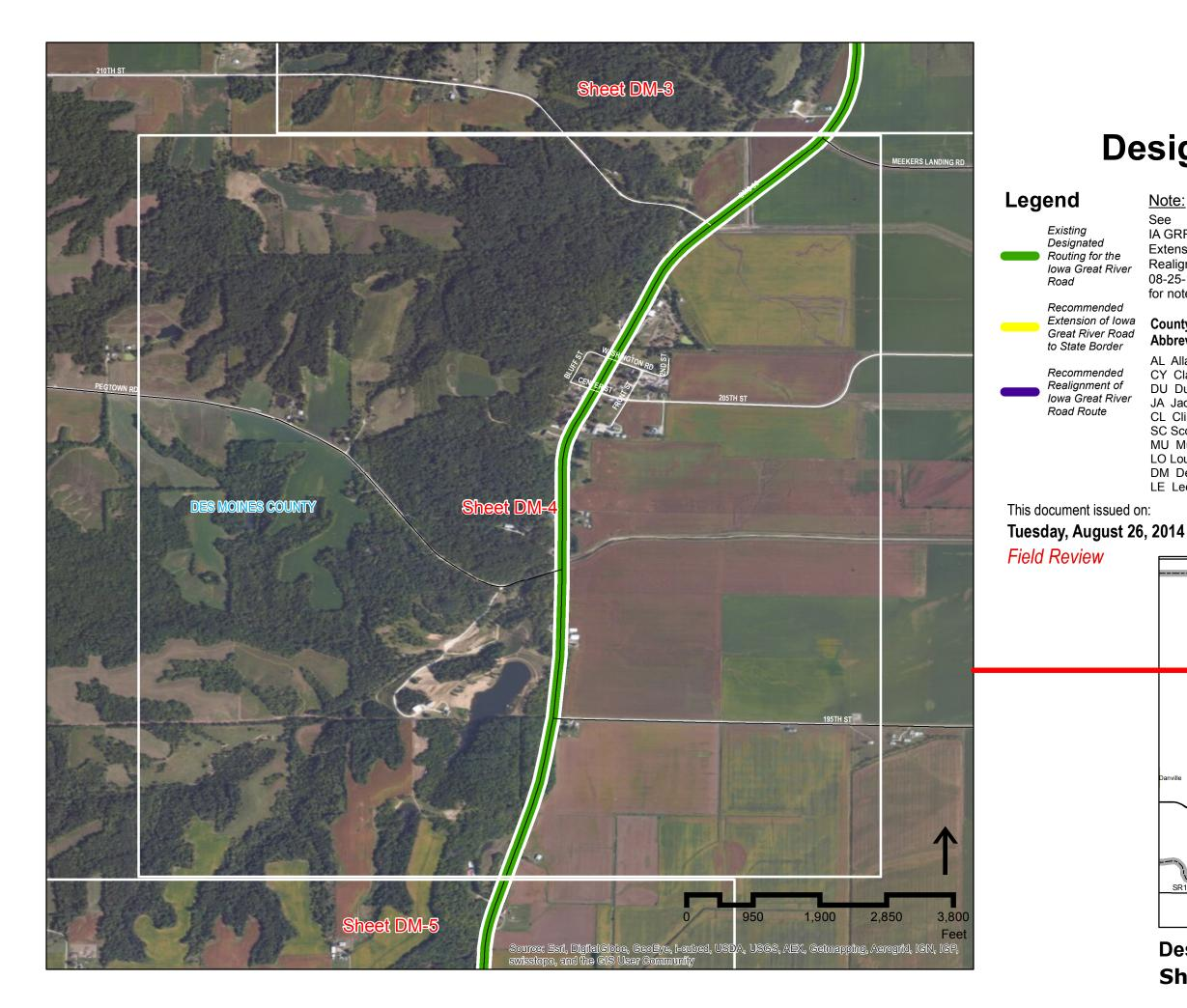
Des Moines County Sheet DM 2 of 15







Sheet DM 3 of 15





NSE

Designated Route Update

DAVID L. DAHLQUIST ASSOCIATES, LLC

Origin of geo-data: Iowa DOT, ESRI, Inc., and David L. Dahlquist Associates.

The opinions, findings, and conclusions expressed in this publication are those of the author and not necessarily those of the Iowa Department of

Transportation or of the Federal Highway Administration.

Note:

See IA GRR Route Extension and **Realignment Report** 08-25-14 for notes

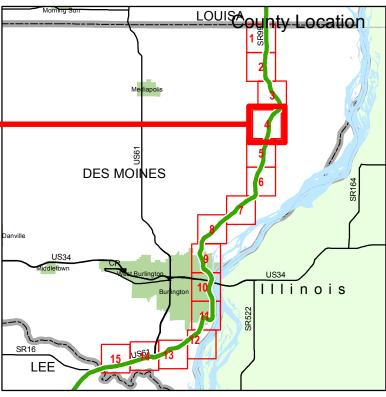


AL Allamakee

- CY Clayton
- DU Dubuque JA Jackson
- CL Clinton
- SC Scott
- MU Muscatine
- LO Louisa
- DM Des Moines
- LE Lee







Des Moines County Sheet DM 4 of 15

State Location

DUBUQUE

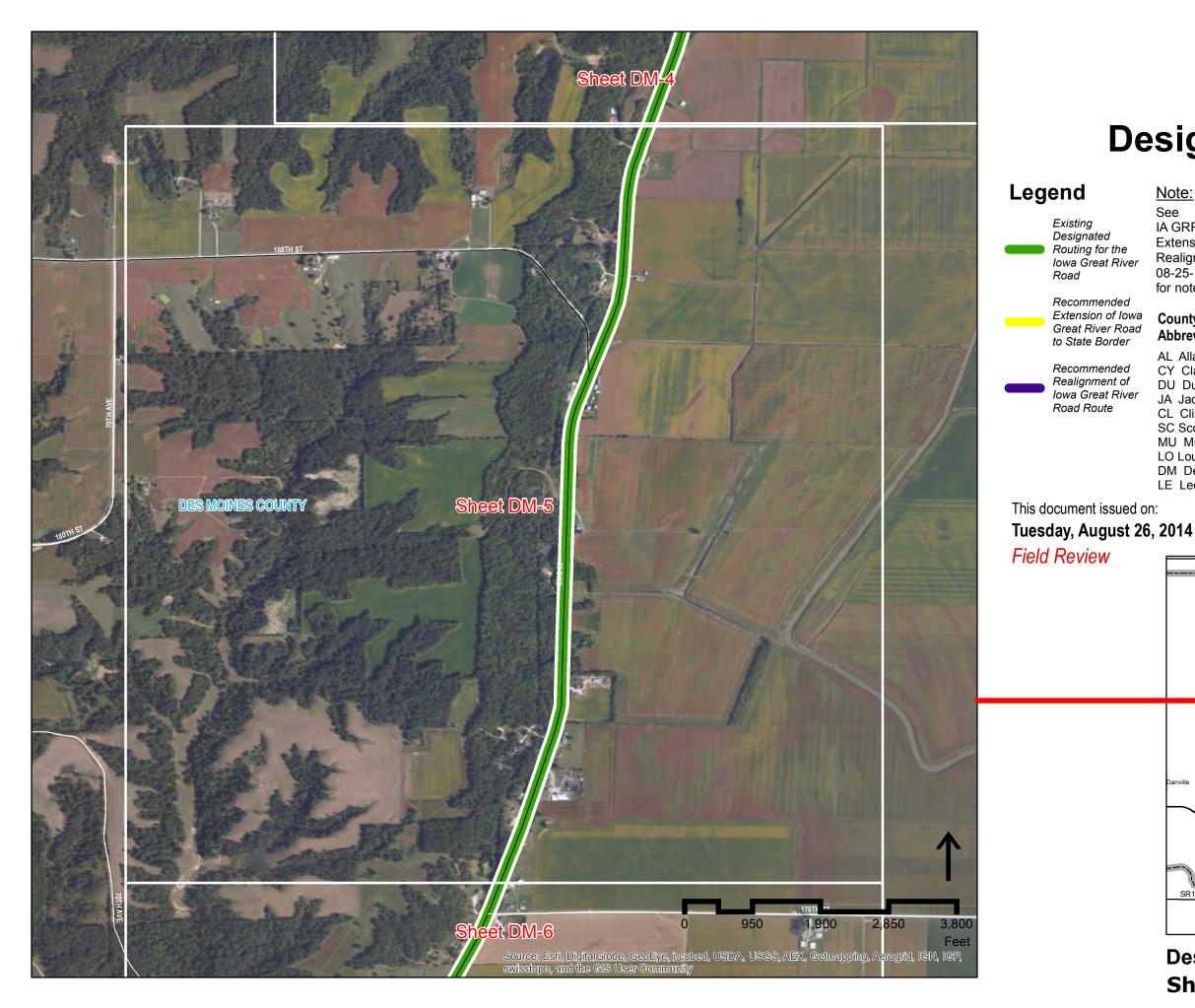
JACKSON

CUNTON

SCOTI

ALL AMAKE

CLAYTO





Designated Route Update

Note:

See IA GRR Route Extension and **Realignment Report** 08-25-14 for notes

County Abbreviations

AL Allamakee

- CY Clayton
- DU Dubuque
- JA Jackson
- CL Clinton
- SC Scott
- MU Muscatine
- LO Louisa
- DM Des Moines
- LE Lee

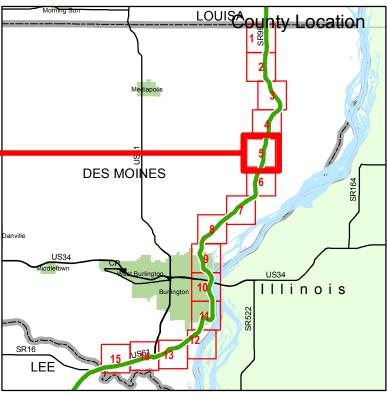
DAVID L. DAHLQUIST ASSOCIATES, LLC

Origin of geo-data: Iowa DOT, ESRI, Inc., and David L. Dahlquist Associates.

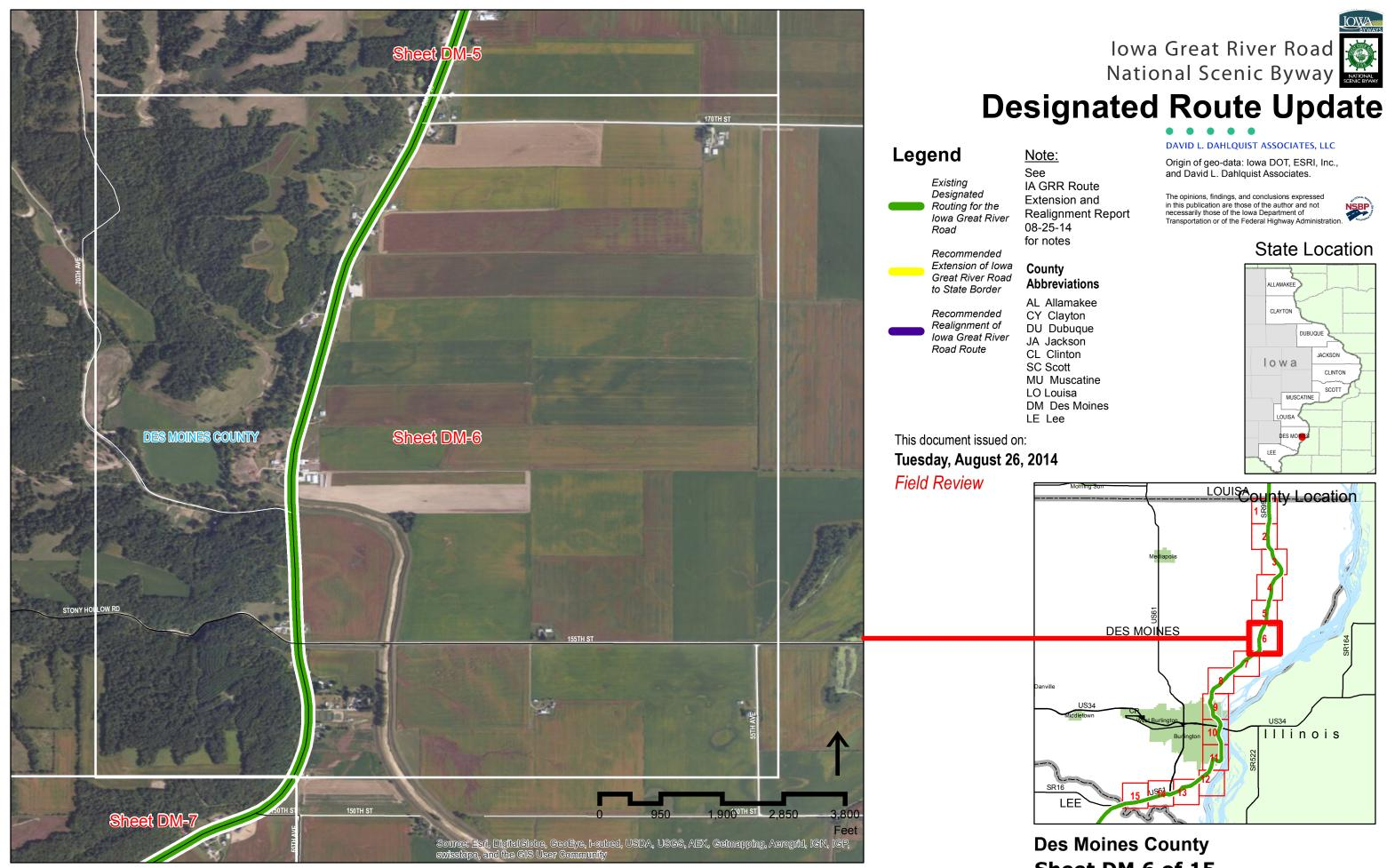
The opinions, findings, and conclusions expressed in this publication are those of the author and not necessarily those of the Iowa Department of Transportation or of the Federal Highway Administration.







Des Moines County Sheet DM 5 of 15

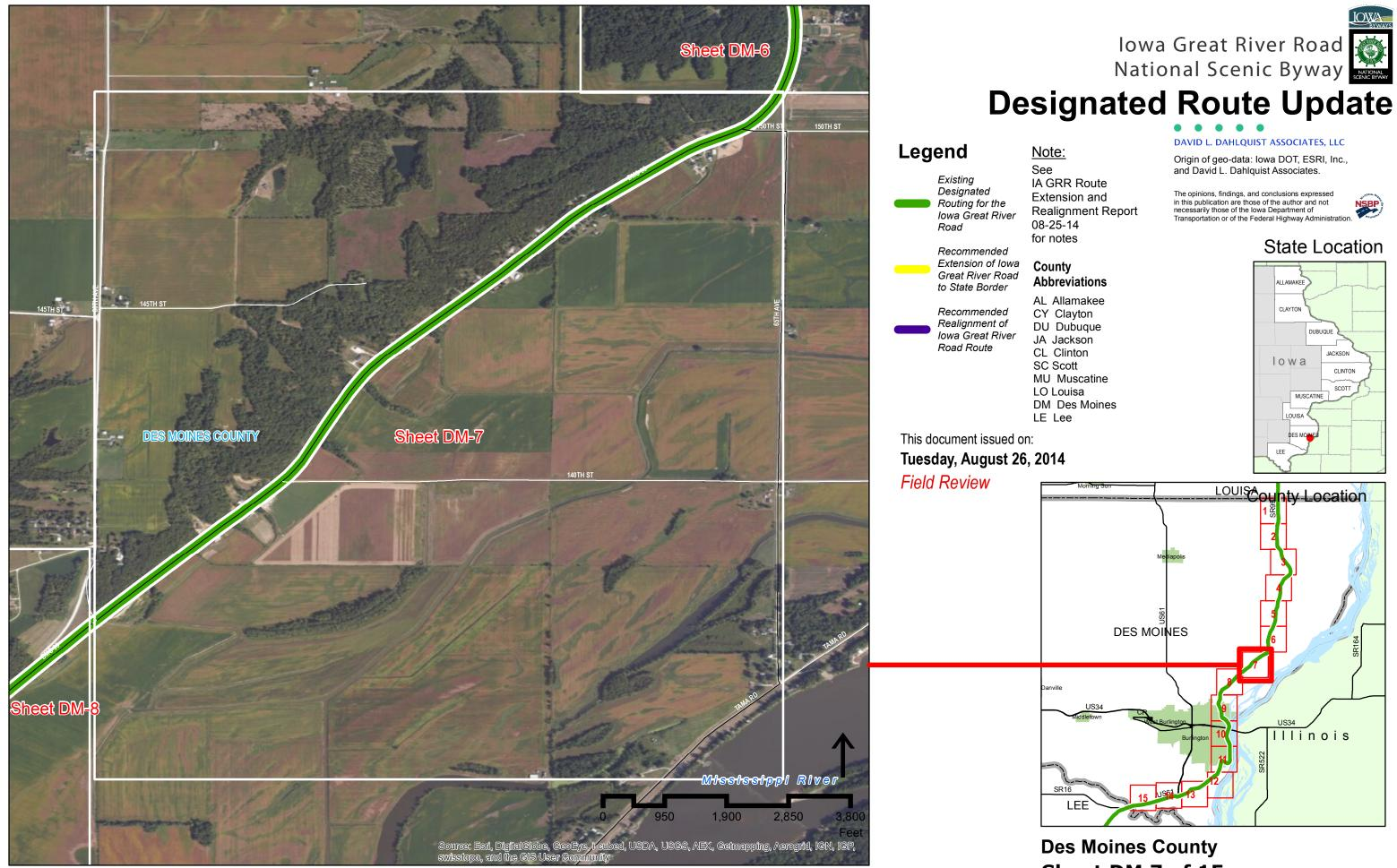








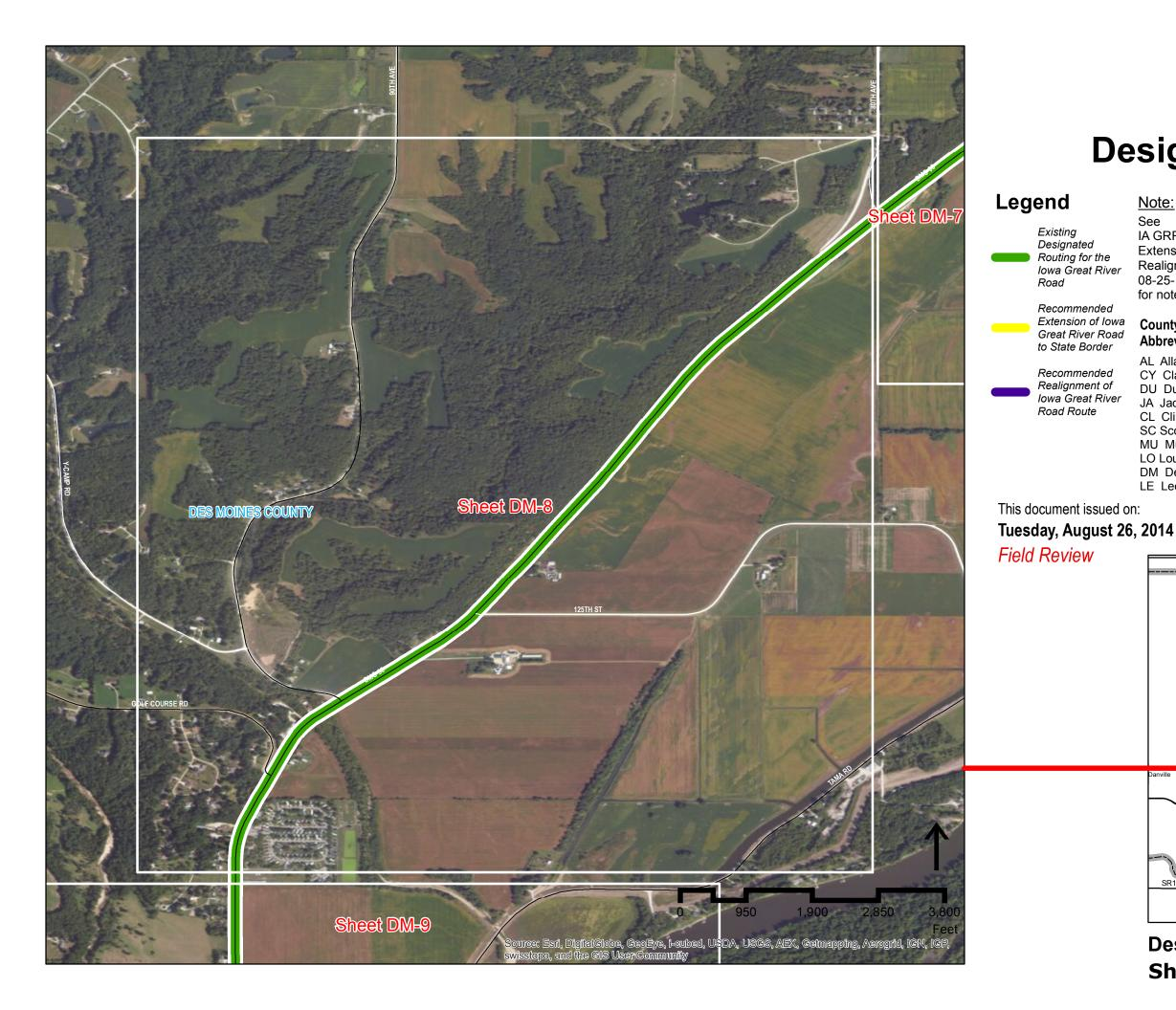
Sheet DM 6 of 15







Sheet DM 7 of 15





Designated Route Update

Note:

See IA GRR Route Extension and **Realignment Report** 08-25-14 for notes

County Abbreviations

AL Allamakee

- CY Clayton
- DU Dubuque
- JA Jackson CL Clinton
- SC Scott
- MU Muscatine
- LO Louisa DM Des Moines
- LE Lee

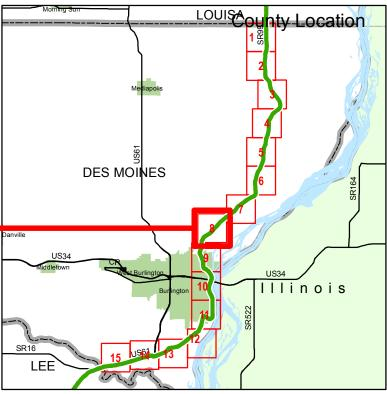
DAVID L. DAHLQUIST ASSOCIATES, LLC

Origin of geo-data: Iowa DOT, ESRI, Inc., and David L. Dahlquist Associates.

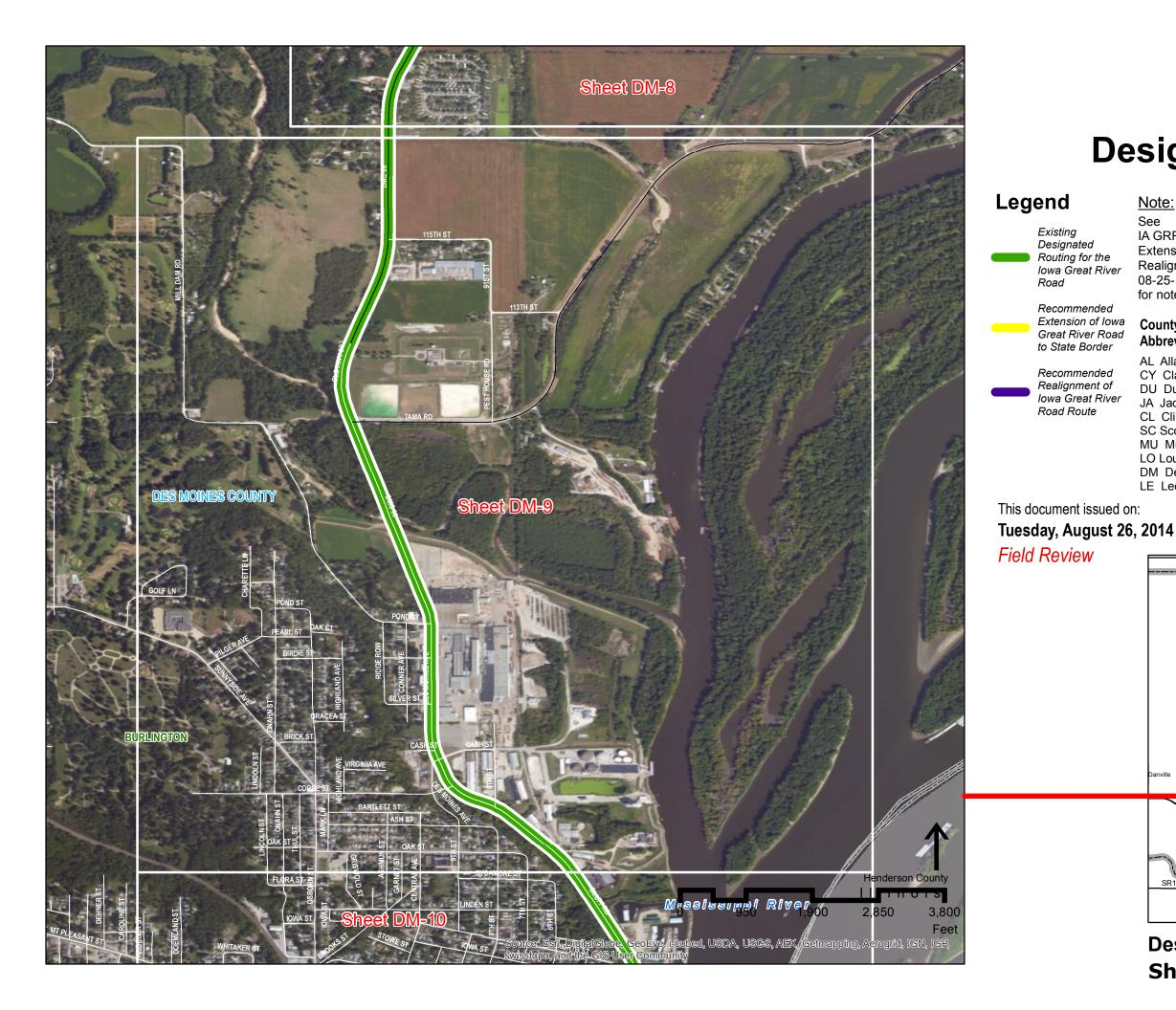
The opinions, findings, and conclusions expressed in this publication are those of the author and not necessarily those of the Iowa Department of Transportation or of the Federal Highway Administration.







Des Moines County Sheet DM 8 of 15





Designated Route Update

Note:

See IA GRR Route Extension and **Realignment Report** 08-25-14 for notes

County Abbreviations

AL Allamakee

- CY Clayton
- DU Dubuque
- JA Jackson CL Clinton
- SC Scott
- MU Muscatine
- LO Louisa
- DM Des Moines
- LE Lee

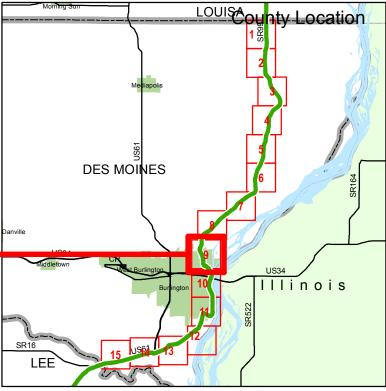
DAVID L. DAHLQUIST ASSOCIATES, LLC

Origin of geo-data: Iowa DOT, ESRI, Inc., and David L. Dahlquist Associates.

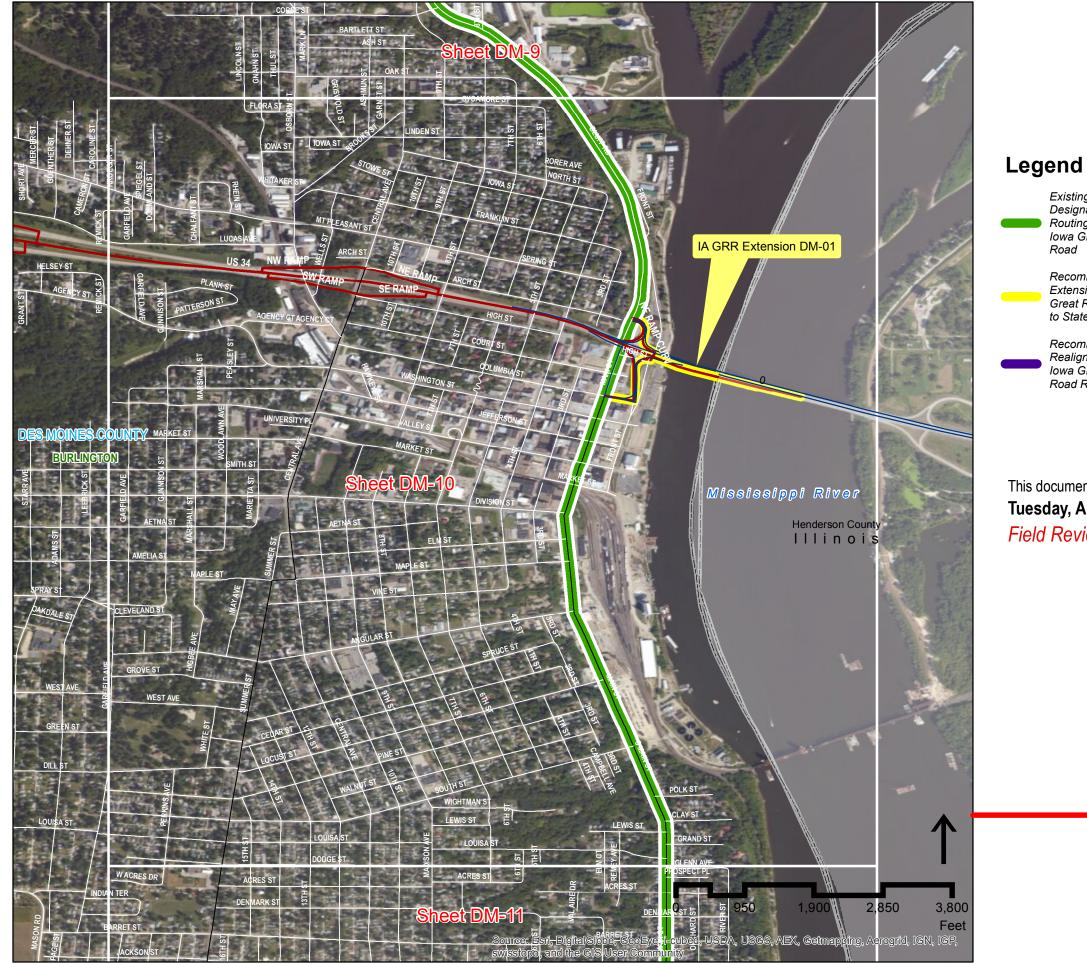
The opinions, findings, and conclusions expressed in this publication are those of the author and not necessarily those of the Iowa Department of Transportation or of the Federal Highway Administration.







Des Moines County Sheet DM 9 of 15



Note: See Existing Designated IA GRR Route Extension and Routing for the **Realignment Report** Iowa Great River 08-25-14 Road for notes Recommended Extension of Iowa County Great River Road Abbreviations to State Border AL Allamakee Recommended CY Clayton Realignment of DU Dubuque Iowa Great River JA Jackson Road Route CL Clinton SC Scott MU Muscatine LO Louisa

This document issued on: Tuesday, August 26, 2014 Field Review

Iowa Great River Road



Designated Route Update

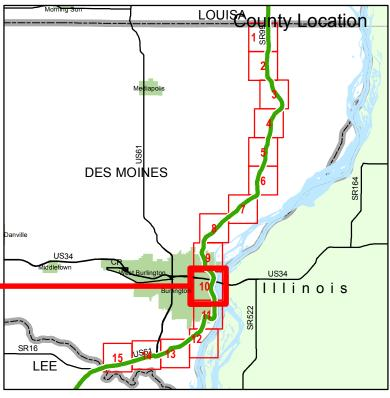
DAVID L. DAHLQUIST ASSOCIATES, LLC

Origin of geo-data: Iowa DOT, ESRI, Inc., and David L. Dahlquist Associates.

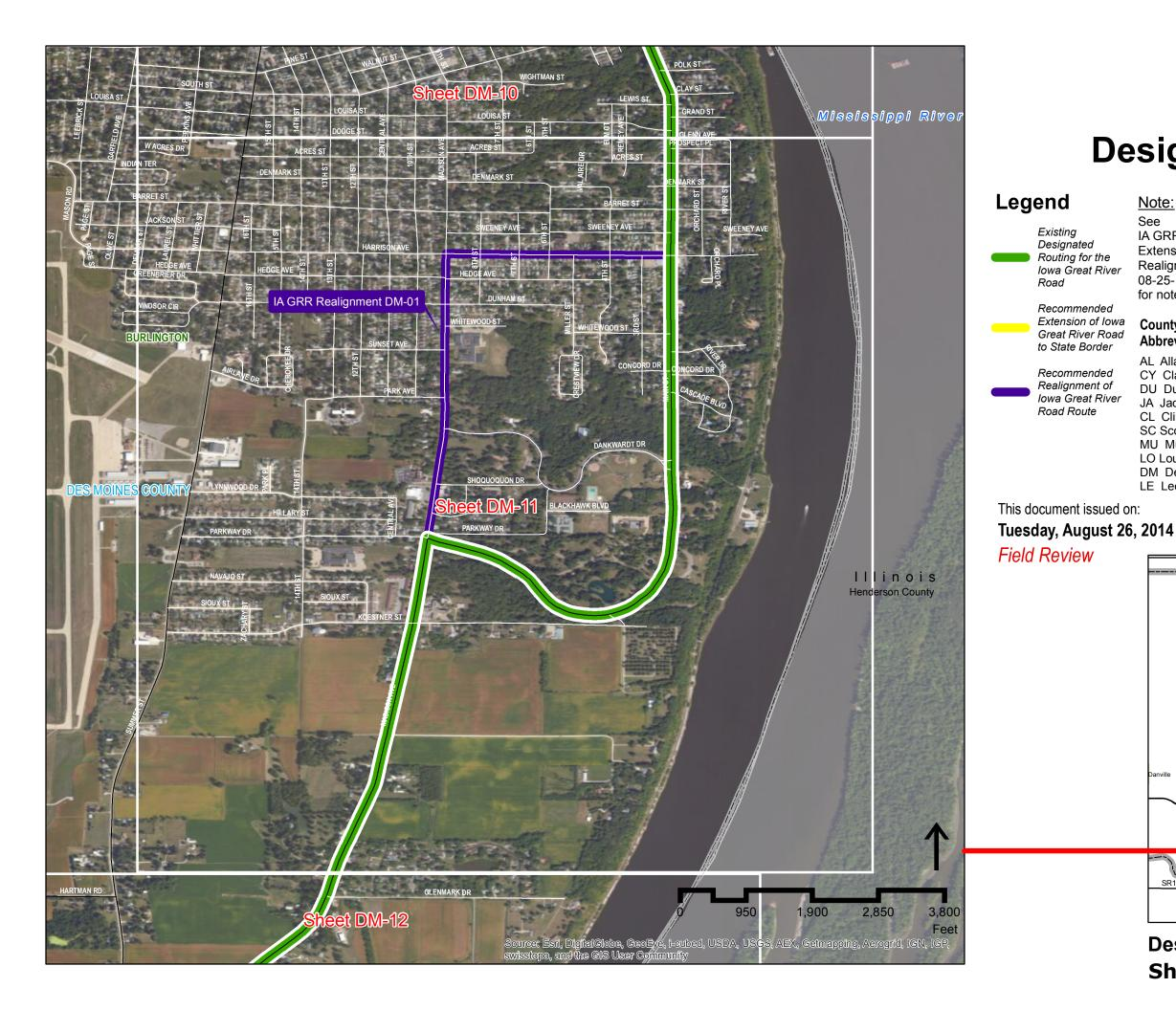
- DM Des Moines
- LE Lee

The opinions, findings, and conclusions expressed in this publication are those of the author and not necessarily those of the Iowa Department of Transportation or of the Federal Highway Administration. State Location





Des Moines County Sheet DM 10 of 15





Designated Route Update

Note:

See IA GRR Route Extension and **Realignment Report** 08-25-14 for notes

County Abbreviations

AL Allamakee

- CY Clayton
- DU Dubuque
- JA Jackson CL Clinton
- SC Scott
- MU Muscatine
- LO Louisa DM Des Moines
- LE Lee

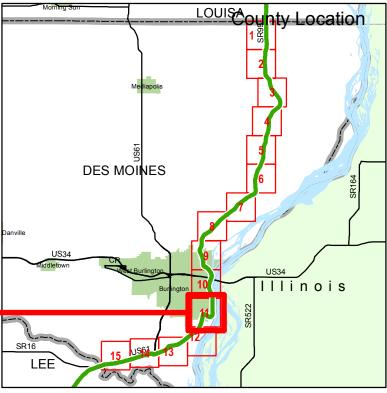
DAVID L. DAHLQUIST ASSOCIATES, LLC

Origin of geo-data: Iowa DOT, ESRI, Inc., and David L. Dahlquist Associates.

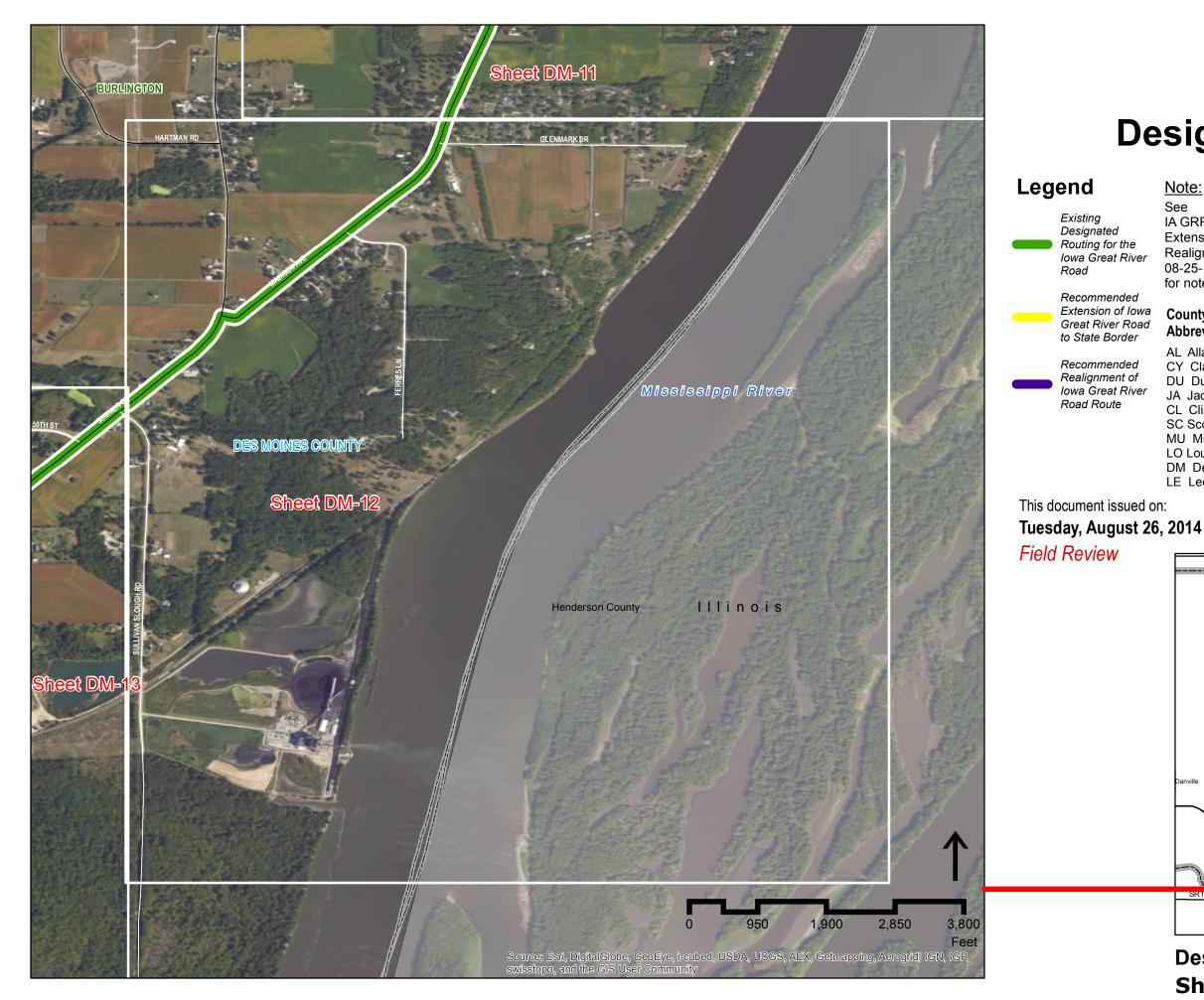
The opinions, findings, and conclusions expressed in this publication are those of the author and not necessarily those of the Iowa Department of Transportation or of the Federal Highway Administration.







Des Moines County Sheet DM 11 of 15





Designated Route Update

DAVID L. DAHLQUIST ASSOCIATES, LLC

Origin of geo-data: Iowa DOT, ESRI, Inc., and David L. Dahlquist Associates.

The opinions, findings, and conclusions expressed in this publication are those of the author and not necessarily those of the Iowa Department of

Transportation or of the Federal Highway Administration.

Note:

See IA GRR Route Extension and **Realignment Report** 08-25-14 for notes

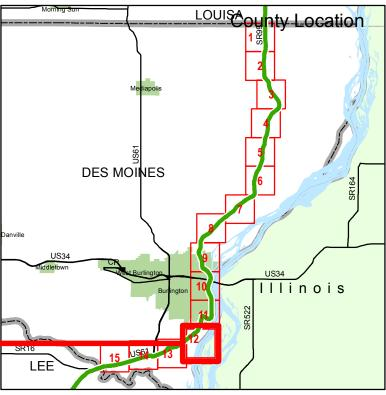
State Location



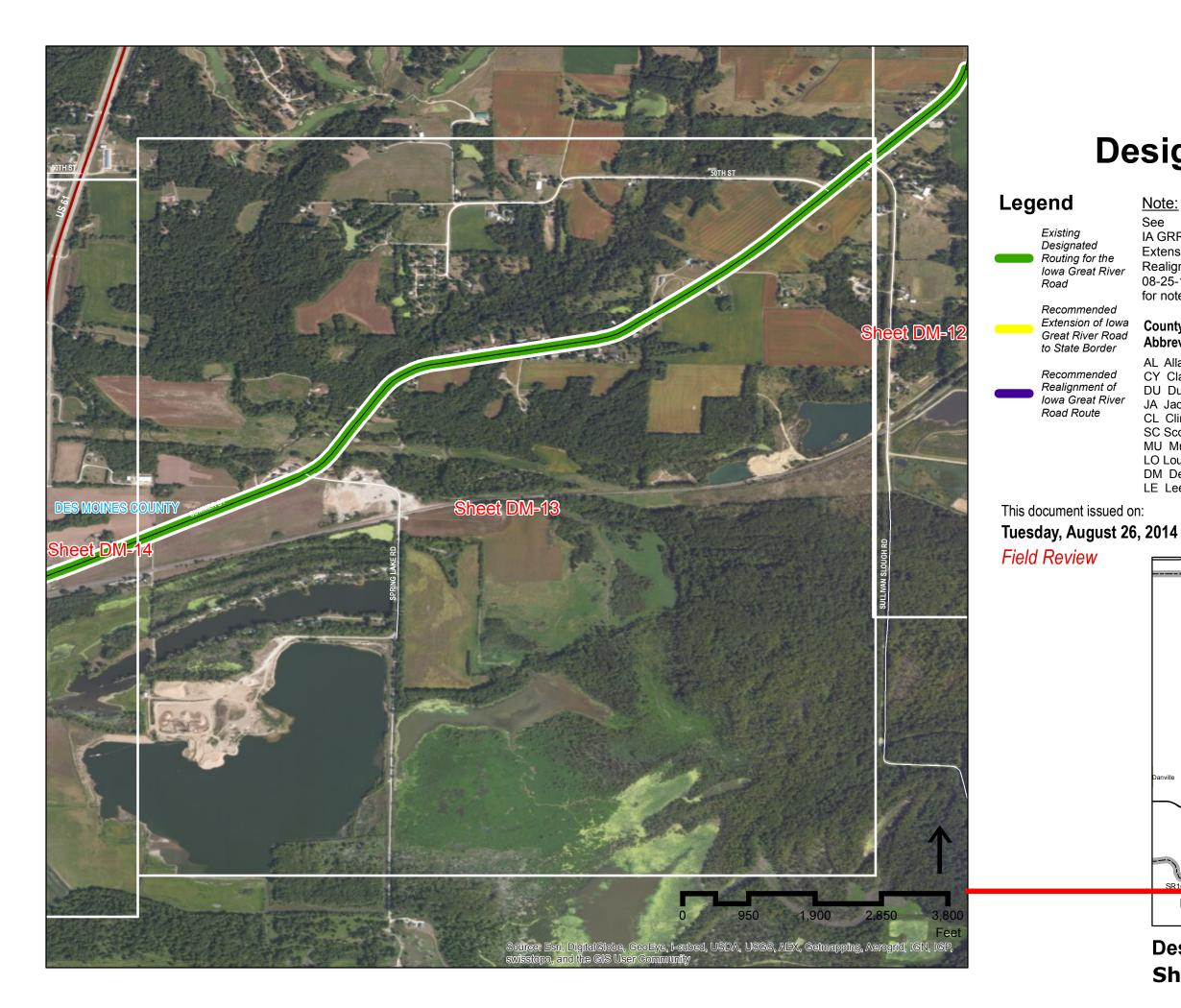
AL Allamakee

- CY Clayton
- DU Dubuque JA Jackson
- CL Clinton
- SC Scott
- MU Muscatine
- LO Louisa
- DM Des Moines
- LE Lee





Des Moines County Sheet DM 12 of 15





Designated Route Update

Note:

See IA GRR Route Extension and **Realignment Report** 08-25-14 for notes

County Abbreviations

AL Allamakee

- CY Clayton
- DU Dubuque
- JA Jackson CL Clinton
- SC Scott
- MU Muscatine
- LO Louisa DM Des Moines
- LE Lee

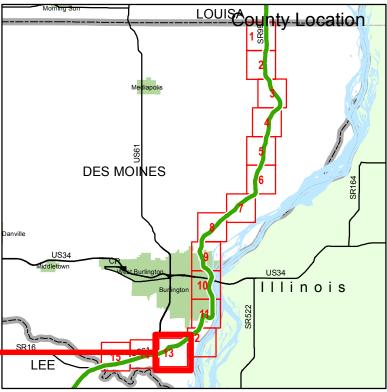
DAVID L. DAHLQUIST ASSOCIATES, LLC

Origin of geo-data: Iowa DOT, ESRI, Inc., and David L. Dahlquist Associates.

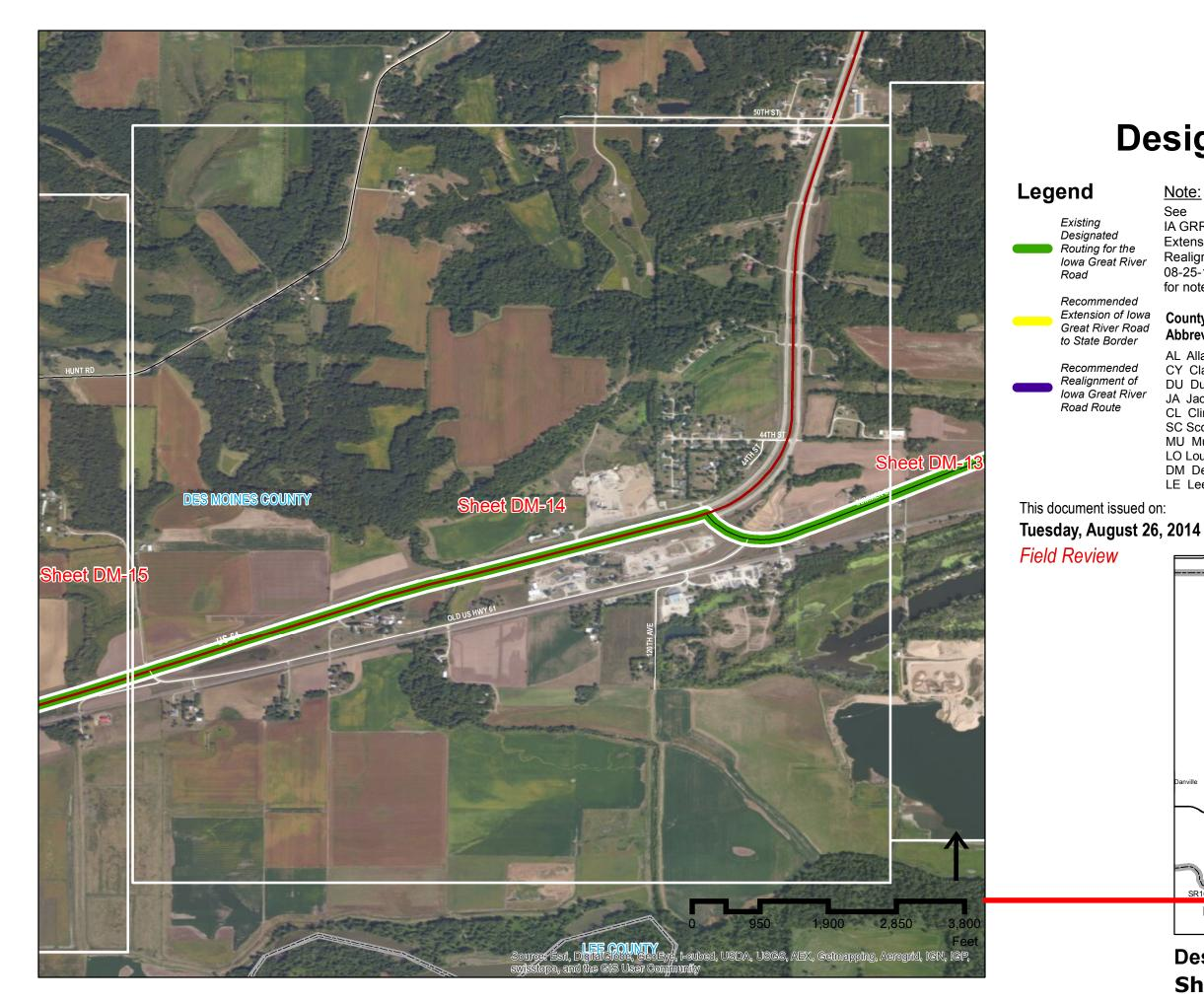
The opinions, findings, and conclusions expressed in this publication are those of the author and not necessarily those of the Iowa Department of Transportation or of the Federal Highway Administration.







Des Moines County Sheet DM 13 of 15





Designated Route Update

Note:

See IA GRR Route Extension and **Realignment Report** 08-25-14 for notes

County Abbreviations

AL Allamakee

- CY Clayton
- DU Dubuque
- JA Jackson
- CL Clinton SC Scott
- MU Muscatine
- LO Louisa DM Des Moines
- LE Lee

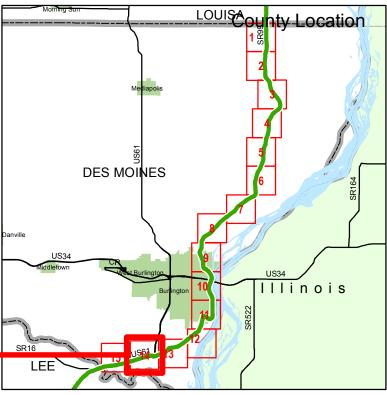
DAVID L. DAHLQUIST ASSOCIATES, LLC

Origin of geo-data: Iowa DOT, ESRI, Inc., and David L. Dahlquist Associates.

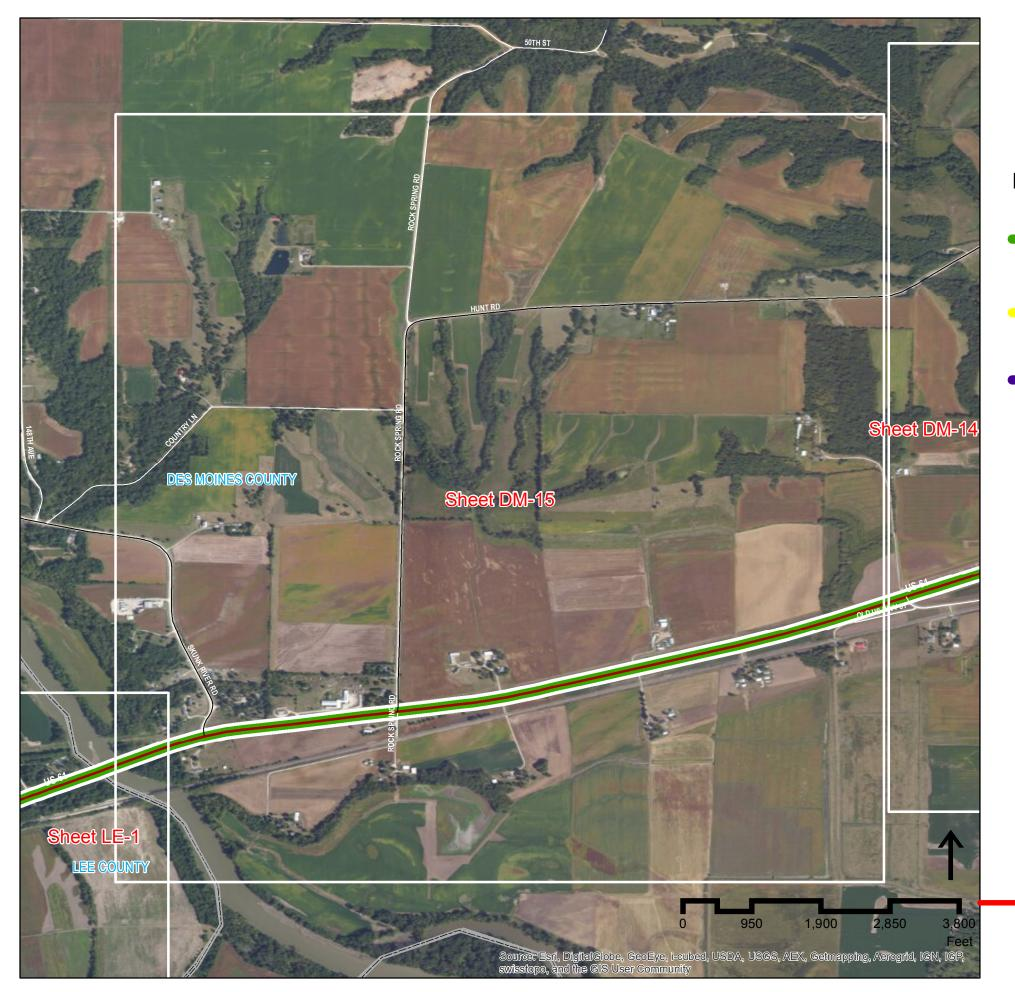
The opinions, findings, and conclusions expressed in this publication are those of the author and not necessarily those of the Iowa Department of Transportation or of the Federal Highway Administration.







Des Moines County Sheet DM 14 of 15



Designated Route Update

Legend Note: See Existing Designated IA GRR Route Extension and Routing for the **Realignment Report** Iowa Great River 08-25-14 Road for notes Recommended Extension of Iowa County Great River Road Abbreviations to State Border AL Allamakee Recommended CY Clayton Realignment of DU Dubuque Iowa Great River JA Jackson Road Route CL Clinton SC Scott MU Muscatine LO Louisa DM Des Moines LE Lee

This document issued on: Tuesday, August 26, 2014 Field Review

Iowa Great River Road



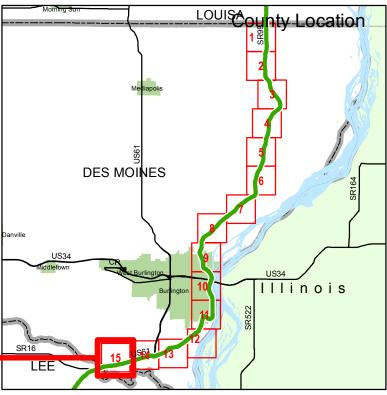
DAVID L. DAHLQUIST ASSOCIATES, LLC

Origin of geo-data: Iowa DOT, ESRI, Inc., and David L. Dahlquist Associates.

The opinions, findings, and conclusions expressed in this publication are those of the author and not necessarily those of the Iowa Department of Transportation or of the Federal Highway Administration.







Des Moines County Sheet DM 15 of 15