

Iowa Mississippi River Parkway Commission IOWA GREAT RIVER ROAD DESIGNATED ROUTE UPDATE

JACKSON COUNTY MAP SET

September 25, 2014



Prepared by:





The 2015 Corridor Management Plan Library for the Iowa Great River Road

A comprehensive collection of data, research findings, reports, maps, and presentations which provide additional detail and support for the 2015 Corridor Management Plan of the lowa Great River Road. Each document is referenced with a lettered icon and title.

Document files can be downloaded at www.iowadot.gov/iowasbyways/IAGRR-CMP.html and www.ddaforum.com/DocumentLibrary.aspx.



Iowa Great River Road Designated Route Update

Map atlases for the ten lowa Great River Road counties illustrating the routing of the Byway.



Summary Report of Representative Intrinsic Qualities and Resources, Tabulation and Map Sets

Report, tabulations and map county atlases of the intrinsic resources of the Iowa Great River Road.



Condition of the Road Report

A review of the existing conditions associated with the Iowa Great Road using 14 key topics recommended by the Federal Highway Administration.



Iowa Great River Road Route Traffic Data and Safety Report

A tabular presentation of traffic data and safety indicators for segments of the lowa Great River Road prepared by the Iowa Department of Transportation.



Iowa Great River Road Document Library

An extensive listing of a wide variety of reference documents pertaining to the Mississippi River as well as the National and Iowa Great River Road.



Report of Spring 2012 Stakeholder Meetings

A complete report of the production, results, and public direction provided during the Spring 2012 Stakeholder Meetings.



The 2013 Iowa Great River Road Visitor Survey

Summary report, detailed result tabulation, and survey instrument for the 2013 lowe Great River Road Visitor Survey.



The 2013 Iowa Great River Road Resident Survey

Summary report, detailed result tabulation, and survey instrument for the 2013 Iowa Great River Road Resident Survey.



Report of Spring 2014 Stakeholder Meetings

A complete report of the production, results, and public direction provided during the Spring 2014 Stakeholder Meetings.



Iowa Mississippi River Parkway Commission Stakeholder List

A tabular presentation of the contact listing for the lowa Mississippi River Parkway Commission current as of January 2015. (Available upon request to the Commission)



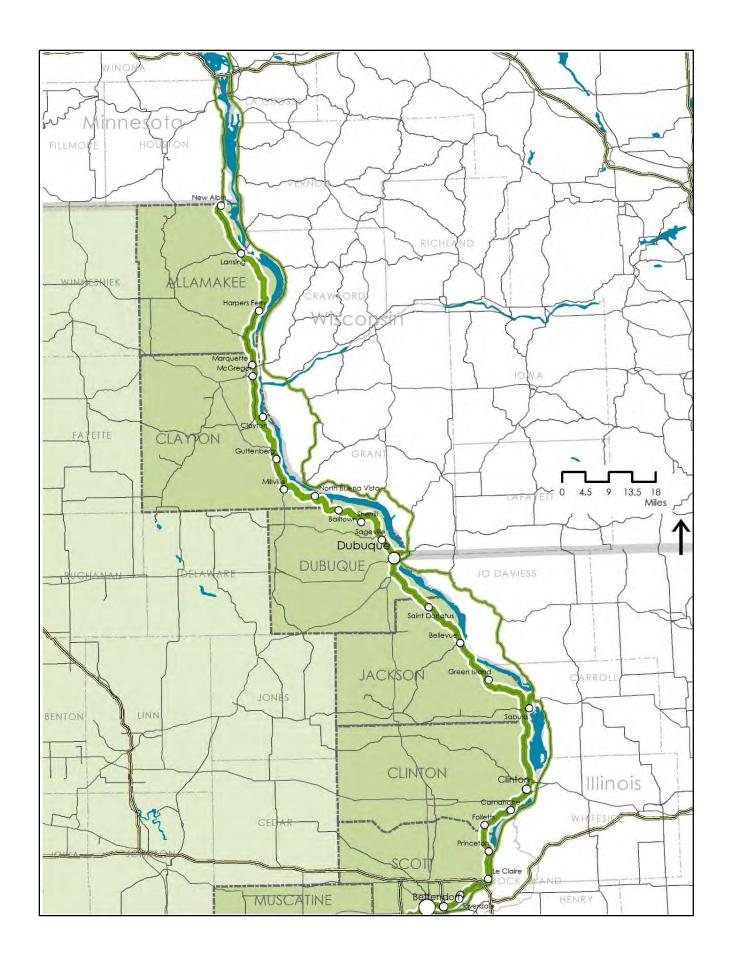
Core Management Directions, Actions, and Financial Considerations

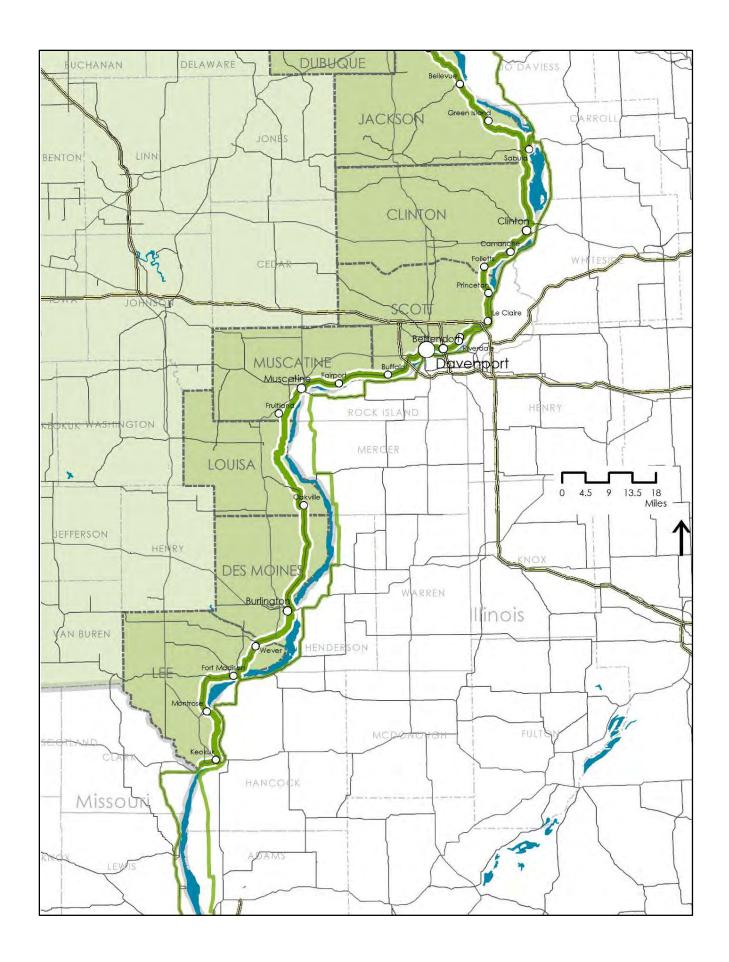
Detailed background and descriptions of Actions and financial considerations supporting the Core Management Directions of the Iowa Great River Road.



Great River Road Interpretive Plan and Tool Kit

A comprehensive guide for themes and stories for interpreting the entire Great River Road.





August 25, 2014 Revised: September 16, 2014 Revised: September 25, 2014

Iowa Great River Road

Prepared by: David L. Dahlquist Associates Draft for review purposes only Recommended Extensions and Realignments for the Official Designated Route

Extensions:	ID Code Map Page	Description	
	AL-01	AL 5 of 16	In Lansing, extend route from IA 26 (IA GRR) east to state border via IA 9.
Realignments:			

Clayton Cou	nty		
Extensions:	ID Code	Map Page	Description
	CY-01	CY 2 of 19	In Marquette, extend route from IA 76 (IA GRR) east to state border via US 18 and connecting ramps.
Realignments:	ID Code	Map Page	Description
	CY-01	CY 11 of 19	In Guttenberg, realign IA GRR route from the intersection of Broadway Street and N 3rd Street (IA GRR) to travel east on Broadway Street to its intersection with River Park Drive then south on River Park Drive to its intersection with Hayden Street (IA GRR). This realignment would provided travelers with extended visibility of the Mississippi River.
	CY-02	CY 18 of 19	In the vicinity of North Buena Vista, realign the route to continue on Great River Road (C9Y) and not use Snake Street and Walnut Street.
	CY-03	CY 12 of 19	In Guttenberg, realign IA GRR route from the intersection of River Park Drive and Schiller Street (IA GRR) to travel south on River Park Drive to its intersection with Koerner Street then west on Koerner Street to its intersection with US 52 (IA GRR). This realignment would provided travelers with extended visibility of the Mississippi River and direct access to the Guttenberg Municipal MarinaA project funded in part by a NSBP grant.

Extensions:	ID Code	Map Page	Description
	DU-01		In Dubuque, extend route from intersections of US 61 with East 9th Street and East 11th Street (IA GRR) northeast to state border via US 61.
	DU-02		In Dubuque, extend route from US 61, US 52, AND US 151 (IA GRR) east to state border via US 20 and its connecting streets.

Extensions:	ID Code	Map Page	Description
	JA-01	JA 17 and 18	In and near Sabula, extend route from intersection of US 52 and IA 64 (IA GRR)
		of 19	east and north to state border via US 52 and IA 64.

Clinton Coun	Clinton County C					
Extensions:	ID Code	Map Page	Description			
	CL-01	CL 6 of 13	In Clinton, extend route from intersection of US 67 and IA 136 (IA GRR) east to state border via IA 136.			
	CL-02	CL 7 of 13	In Clinton, extend route from intersection of US 67 and US 30 (IA GRR) east to state border via US 30.			
Realignments:	ID Code	Map Page	Description			

	CL-01	CL 10 of 13	In Comanche, realign IA GRR route existing now on US 67 to Washington Boulevard.
--	-------	-------------	--

Extensions:	ID Code	Map Page	Description
	SC-01	SC 6 of 21	In Le Claire, extend route from interchange of US 67 and I-80 (IA GRR) south to state border via I-80 and associated exit and entrance ramps.
	SC-02	SC 11 of 21	In Bettendorf, extend route from interchange of US 67 (Grant and State Streets) and I-74 (IA GRR) south to state border via I-74 and associated exit and entrance ramps.
	SC-03	SC 14 of 21	In Davenport, extend route from intersections of US 67 and US 61 Bus (Western Avenue and West River Drive) (IA GRR) and the intersection of Brown Street and West River Drive (IA GRR) south to state border via US 67 (Centennial Bridge) and associated exit and entrance ramps.
	SC-04	SC 13 of 21	In Davenport, extend route from intersection of US 67 and Iowa Street, then north on Iowa Street to the intersection of Iowa Street and E. 2nd Street. Then east on E. 2nd Street to the Arsenal Bridge continuing south across Arsenal Bridge to state border.

Extensions:	ID Code	Map Page	Description
	MU-01	MU 9 of 12	In Muscatine, extend route from Intersection of IA 92 and IA 30 (IA GRR) southeast to state border via IA 90.
Realignments:			

Louisa County	0
Extensions:	
No Extensions Recommended	
Realignments:	
No Realignments Recommended	

Extensions:	ID Code	Map Page	Description
	DM-01	DM 10 of 15	In Burlington, extend route from North Main Street and X99 (IA GRR) east to state border via US 34.
Realignments:	ID Code	Map Page	Description
	DM-01	DM 11 of 15	To address the long term closure of the South Main Street bridge in Dankward Memorial Park, a realignment is recommended from the intersection of Madisor Avenue and South Main Drive (IA GRR) north along Madison Avenue to the intersection of Madison Avenue and Harrison Avenue, then east on Harrison Avenue to the intersection of Harrison Avenue and South Main Street where the proposed realignment would join the existing designated route of the IA GRR. When the South Main Street bridge in the Park is reopened to vehicle traffic, designating the Park route can be considered.

Lee County	David San		
Extensions:	ID Code	Map Page	Description
	LE-01	LE 4 of 18	In Fort Madison, extend route from US 61 (IA GRR) southeast to state border via IA 2
	LE-02	LE 16 of 18	In Keokuk, extend route from intersection of N 4th Street and Main Street (IA GRR) southeast to state border via US 136
Realignments:			
No Realignm	ents Reco	mmended	





Legend

Existing
Designated
Routing for the
lowa Great River
Road

Recommended Extension of Iowa Great River Road to State Border

Recommended Realignment of Iowa Great River Road Route

Note:

See IA GRR Route Extension and Realignment Report 08-25-14 for notes

County Abbreviations

AL Allamakee CY Clayton

DU Dubuque JA Jackson

CL Clinton SC Scott

MU Muscatine LO Louisa

DM Des Moines LE Lee

LE L

This document issued on:

Field Review

Tuesday, August 26, 2014

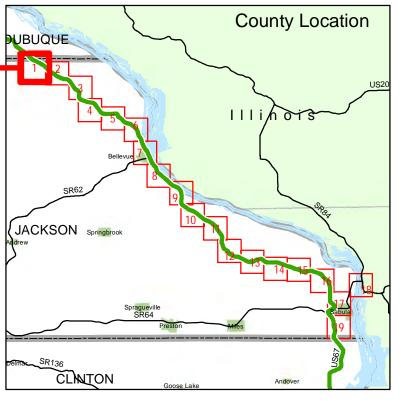
DAVID L. DAHLQUIST ASSOCIATES, LLC

Origin of geo-data: Iowa DOT, ESRI, Inc., and David L. Dahlquist Associates.

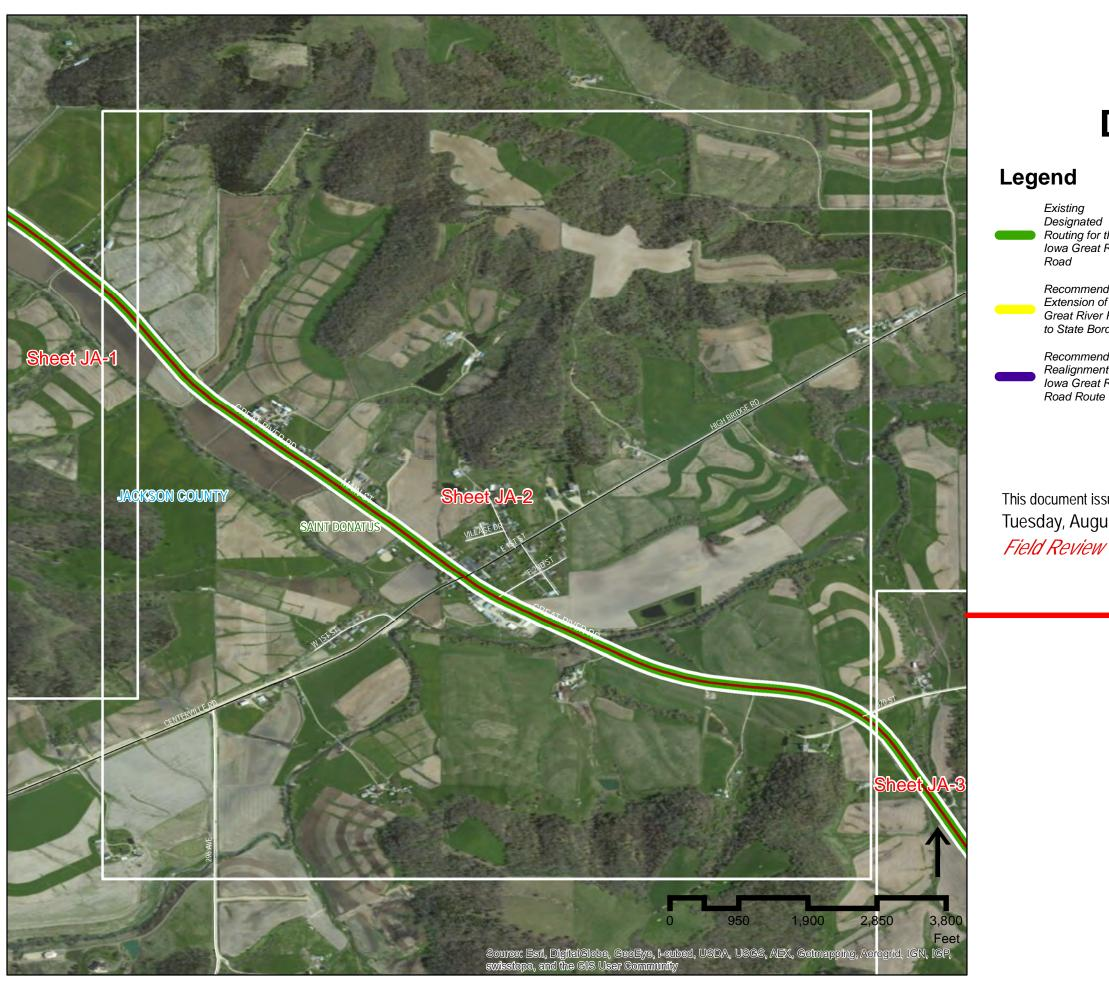
The opinions, findings, and conclusions expressed in this publication are those of the author and not necessarily those of the lowa Department of Transportation or of the Federal Highway Administration.

State Location





Jackson County Sheet JA 1 of 19





Legend

Existing Designated Routing for the Iowa Great River Road

Recommended Extension of Iowa Great River Road to State Border

Recommended Realignment of Iowa Great River Road Route

Note:

See IA GRR Route Extension and Realignment Report 08-25-14 for notes

County Abbreviations

AL Allamakee CY Clayton

DU Dubuque JA Jackson

CL Clinton SC Scott

MU Muscatine LO Louisa DM Des Moines

LE Lee

This document issued on:

Tuesday, August 26, 2014

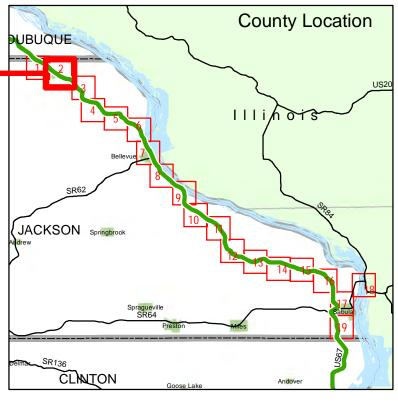
DAVID L. DAHLQUIST ASSOCIATES, LLC

Origin of geo-data: Iowa DOT, ESRI, Inc., and David L. Dahlquist Associates.

The opinions, findings, and conclusions expressed in this publication are those of the author and not necessarily those of the lowa Department of Transportation or of the Federal Highway Administration.

State Location





Jackson County Sheet JA 2 of 19





Legend

Existing
Designated
Routing for the
lowa Great River
Road

Recommended Extension of Iowa Great River Road to State Border

Recommended Realignment of lowa Great River Road Route

Note:

See IA GRR Route Extension and Realignment Report 08-25-14 for notes

County Abbreviations

Abbreviations AL Allamakee

CY Clayton DU Dubuque

JA Jackson CL Clinton

SC Scott

MU Muscatine LO Louisa

DM Des Moines

LE Lee

This document issued on:

Tuesday, August 26, 2014

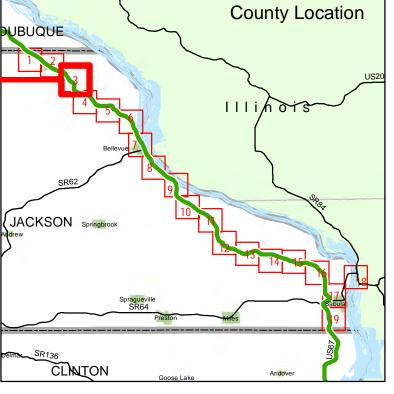
Field Review

DAVID L. DAHLQUIST ASSOCIATES, LLC

Origin of geo-data: Iowa DOT, ESRI, Inc., and David L. Dahlquist Associates.

The opinions, findings, and conclusions expressed in this publication are those of the author and not necessarily those of the lowa Department of Transportation or of the Federal Highway Administration.





Jackson County Sheet JA 3 of 19





Legend

Existing Designated Routing for the Iowa Great River Road

> Recommended Extension of Iowa Great River Road to State Border

Recommended Realignment of Iowa Great River Road Route

Note:

See IA GRR Route Extension and Realignment Report 08-25-14 for notes

County Abbreviations

AL Allamakee CY Clayton

DU Dubuque JA Jackson

CL Clinton

SC Scott MU Muscatine

LO Louisa DM Des Moines

LE Lee

This document issued on:

Field Review

Tuesday, August 26, 2014

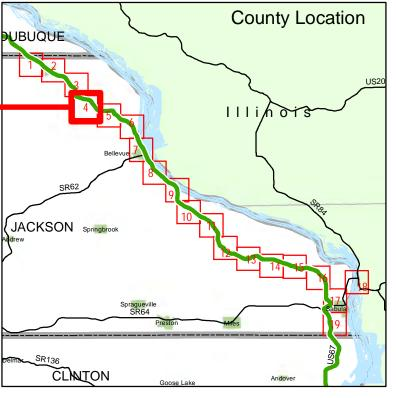
DAVID L. DAHLQUIST ASSOCIATES, LLC

Origin of geo-data: Iowa DOT, ESRI, Inc., and David L. Dahlquist Associates.

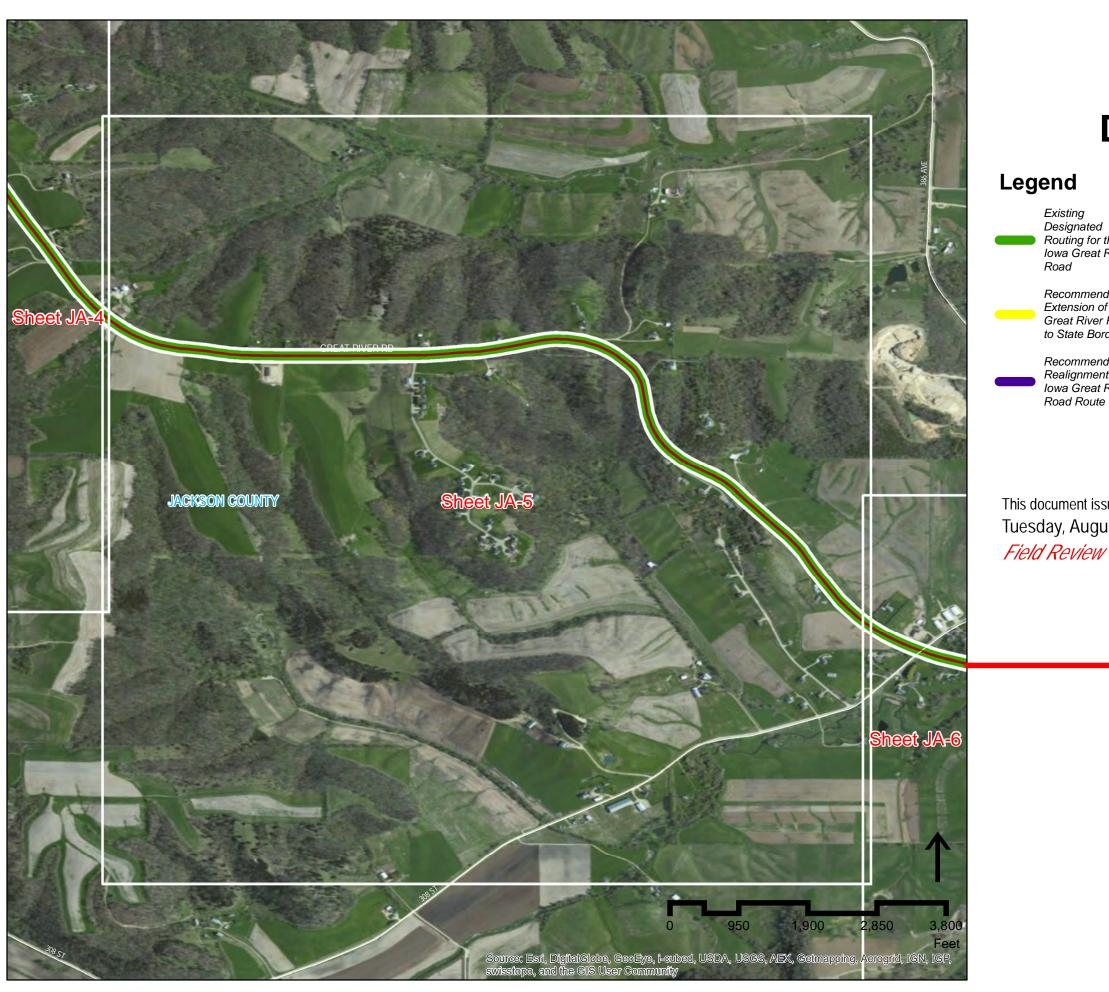
The opinions, findings, and conclusions expressed in this publication are those of the author and not necessarily those of the lowa Department of Transportation or of the Federal Highway Administration.

State Location





Jackson County Sheet JA 4 of 19





Legend

Existing Designated Routing for the Iowa Great River Road

> Recommended Extension of Iowa Great River Road to State Border

Recommended Realignment of Iowa Great River Road Route

Note:

See IA GRR Route Extension and Realignment Report 08-25-14 for notes

County Abbreviations

AL Allamakee CY Clayton

DU Dubuque JA Jackson

CL Clinton SC Scott MU Muscatine

LE Lee

LO Louisa DM Des Moines

This document issued on:

Tuesday, August 26, 2014

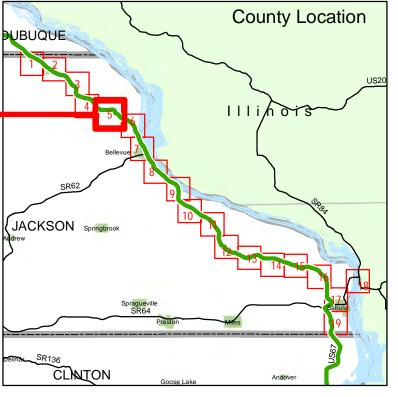
DAVID L. DAHLQUIST ASSOCIATES, LLC

Origin of geo-data: Iowa DOT, ESRI, Inc., and David L. Dahlquist Associates.

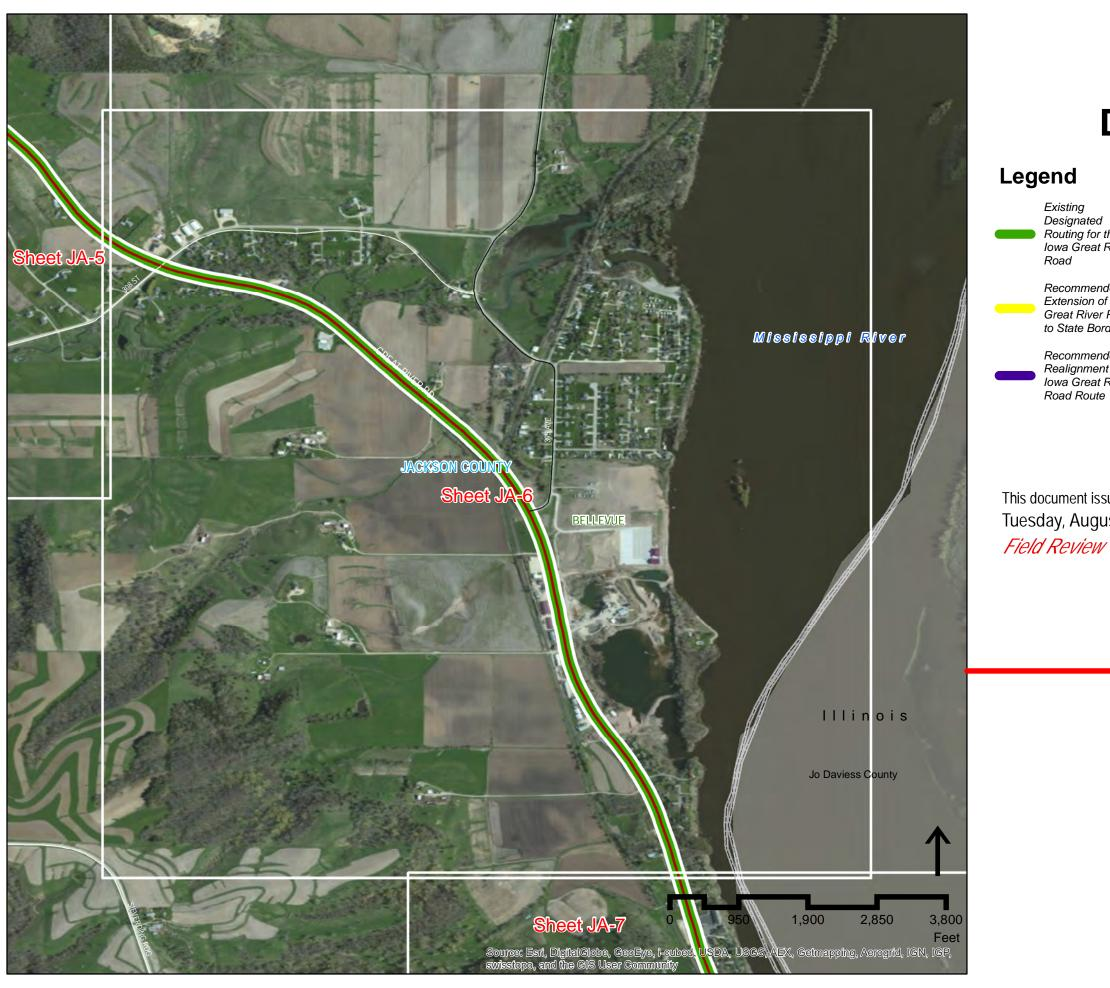
The opinions, findings, and conclusions expressed in this publication are those of the author and not necessarily those of the lowa Department of Transportation or of the Federal Highway Administration.

State Location





Jackson County Sheet JA 5 of 19





DAVID L. DAHLQUIST ASSOCIATES, LLC

The opinions, findings, and conclusions expressed in this publication are those of the author and not necessarily those of the lowa Department of Transportation or of the Federal Highway Administration.

State Location

Designated Route Update

Legend

Existing Designated Routing for the Iowa Great River Road

Recommended Extension of Iowa Great River Road to State Border

Recommended Realignment of Iowa Great River Road Route

Note:

See IA GRR Route Extension and Realignment Report 08-25-14

County Abbreviations

CY Clayton

CL Clinton

MU Muscatine LO Louisa

LE Lee

This document issued on:

Tuesday, August 26, 2014

Origin of geo-data: Iowa DOT, ESRI, Inc., and David L. Dahlquist Associates.

for notes

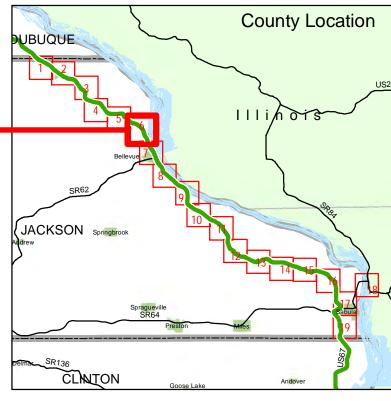
AL Allamakee

DU Dubuque JA Jackson

SC Scott

DM Des Moines

lowa MUSCATINE



Jackson County Sheet JA 6 of 19







Legend

Existing Designated Routing for the Iowa Great River Road

Recommended Extension of Iowa Great River Road to State Border

Recommended Realignment of Iowa Great River Road Route

County

See IA GRR Route

Extension and Realignment Report

08-25-14

for notes

Note:

Abbreviations AL Allamakee CY Clayton

DU Dubuque JA Jackson

CL Clinton SC Scott MU Muscatine

LO Louisa DM Des Moines LE Lee

This document issued on:

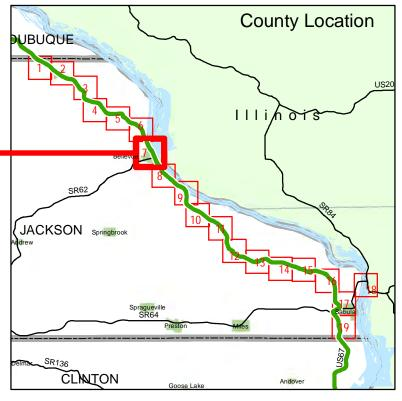
Tuesday, August 26, 2014 Field Review

DAVID L. DAHLQUIST ASSOCIATES, LLC

Origin of geo-data: Iowa DOT, ESRI, Inc., and David L. Dahlquist Associates.

The opinions, findings, and conclusions expressed in this publication are those of the author and not necessarily those of the lowa Department of Transportation or of the Federal Highway Administration.

State Location lowa MUSCATINE



Jackson County Sheet JA 7 of 19





Legend

Existing Designated Routing for the Iowa Great River Road

Recommended Extension of Iowa Great River Road to State Border

Recommended Realignment of Iowa Great River Road Route

> MU Muscatine LO Louisa DM Des Moines LE Lee

Note:

See IA GRR Route

Extension and Realignment Report

Abbreviations

AL Allamakee

CY Clayton

JA Jackson

CL Clinton

SC Scott

DU Dubuque

08-25-14

for notes

County

This document issued on: Tuesday, August 26, 2014

Field Review

DAVID L. DAHLQUIST ASSOCIATES, LLC

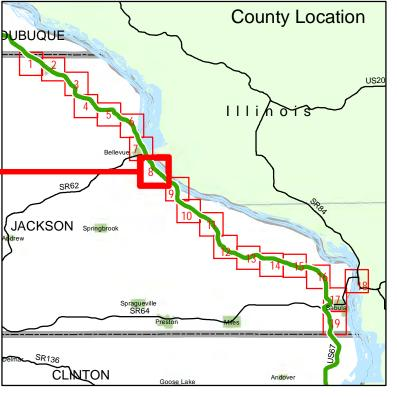
Origin of geo-data: Iowa DOT, ESRI, Inc., and David L. Dahlquist Associates.

The opinions, findings, and conclusions expressed in this publication are those of the author and not necessarily those of the lowa Department of Transportation or of the Federal Highway Administration.

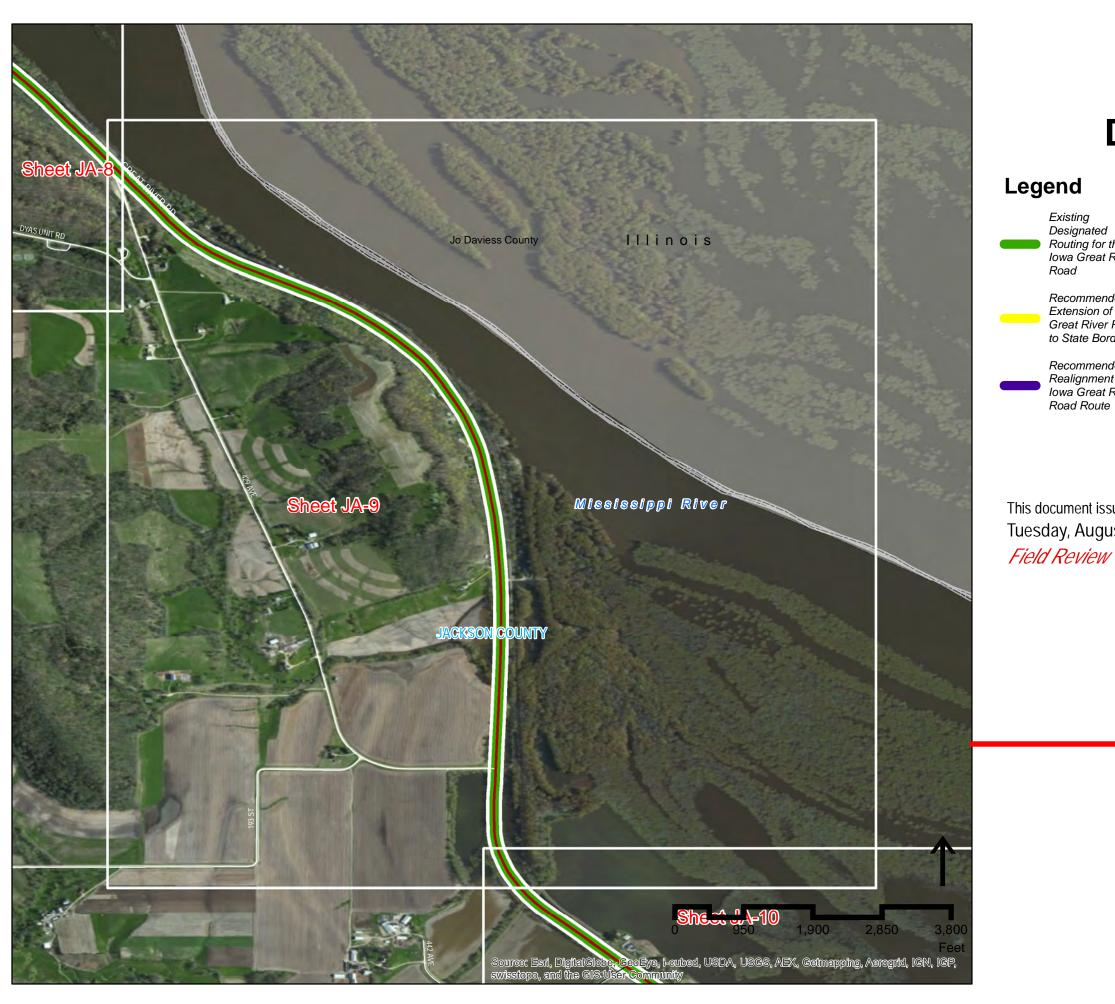


State Location





Jackson County Sheet JA 8 of 19





Legend

Existing Designated Routing for the Iowa Great River Road

Recommended Extension of Iowa Great River Road to State Border

Recommended Realignment of Iowa Great River Road Route

County

08-25-14

for notes

IA GRR Route

Extension and

Realignment Report

Note:

See

Abbreviations AL Allamakee

CY Clayton DU Dubuque JA Jackson

CL Clinton SC Scott

MU Muscatine LO Louisa

DM Des Moines LE Lee

This document issued on:

Tuesday, August 26, 2014

DAVID L. DAHLQUIST ASSOCIATES, LLC

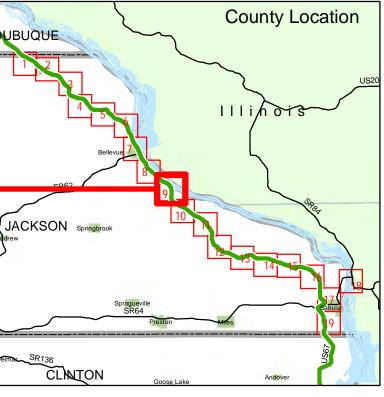
Origin of geo-data: Iowa DOT, ESRI, Inc., and David L. Dahlquist Associates.

The opinions, findings, and conclusions expressed in this publication are those of the author and not necessarily those of the lowa Department of Transportation or of the Federal Highway Administration.

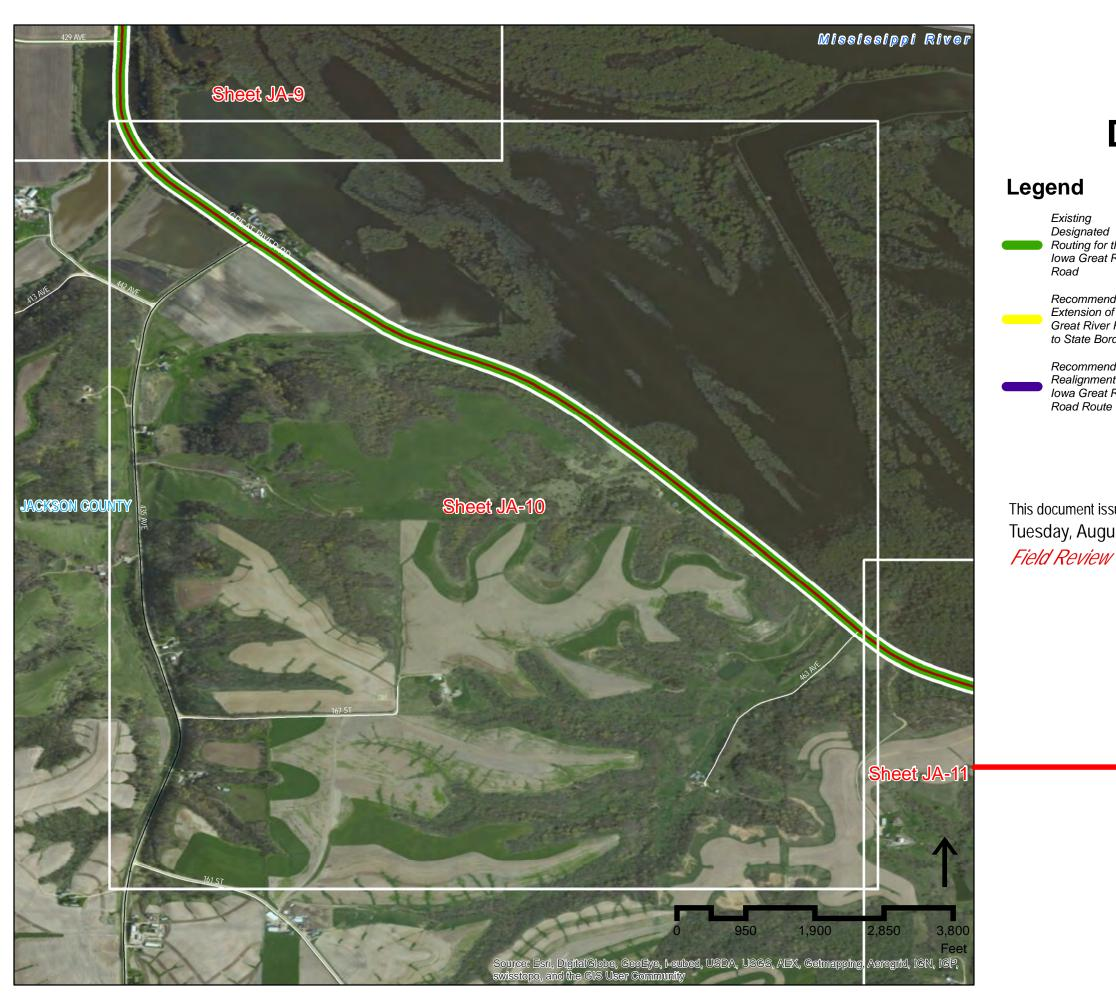


State Location





Jackson County Sheet JA 9 of 19





DAVID L. DAHLQUIST ASSOCIATES, LLC

Designated Route Update

Legend

Existing Designated Routing for the Iowa Great River Road

Recommended Extension of Iowa Great River Road to State Border

Recommended Realignment of Iowa Great River Road Route

Note:

See IA GRR Route Extension and Realignment Report 08-25-14 for notes

County Abbreviations

AL Allamakee CY Clayton DU Dubuque

JA Jackson CL Clinton

SC Scott MU Muscatine

LO Louisa DM Des Moines

LE Lee This document issued on:

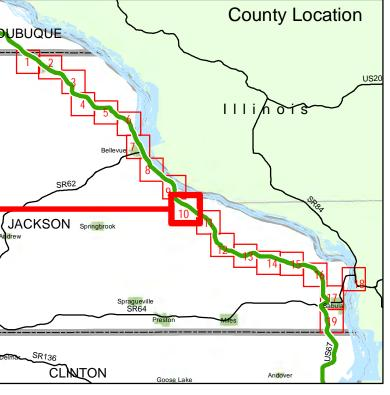
Tuesday, August 26, 2014

Origin of geo-data: Iowa DOT, ESRI, Inc., and David L. Dahlquist Associates.

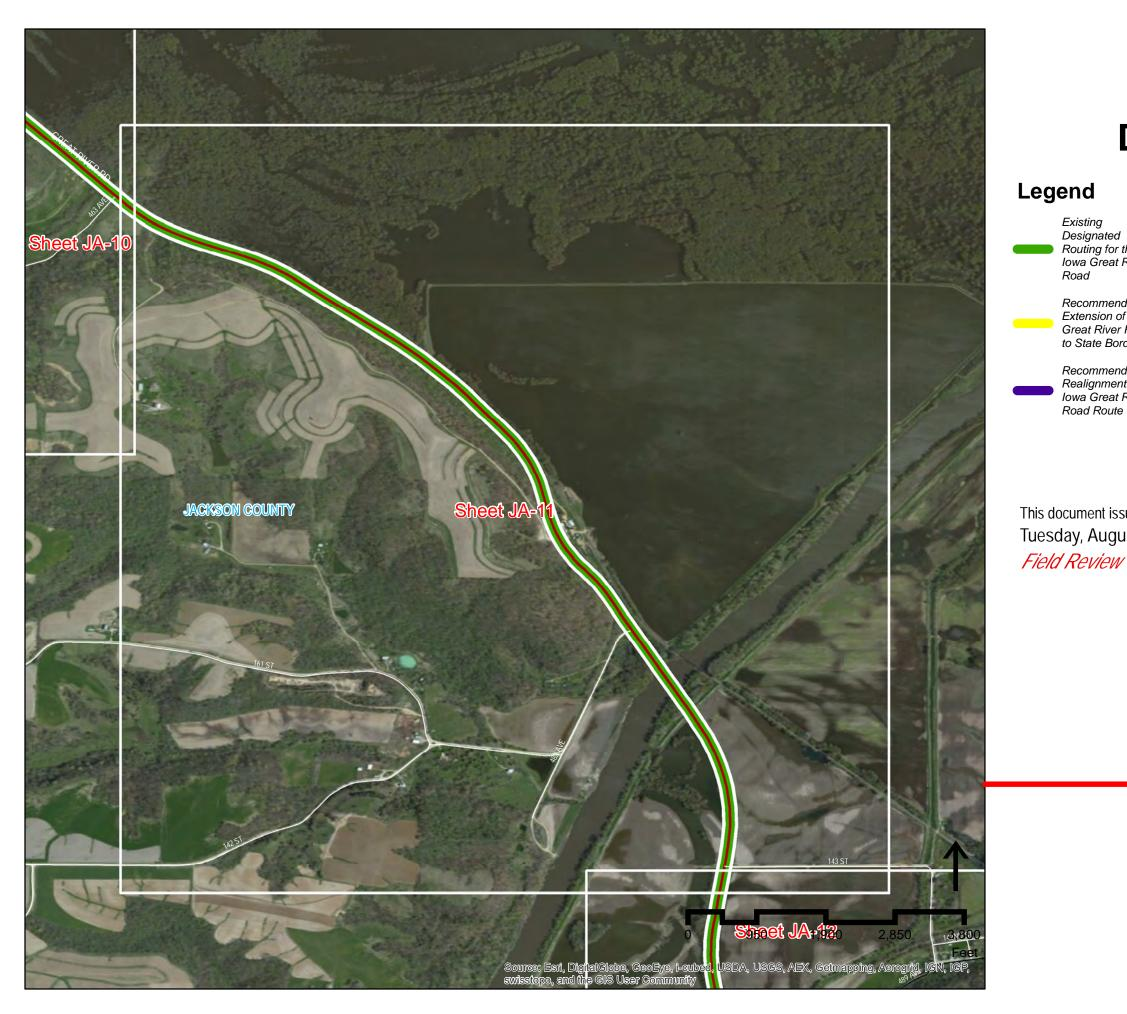
The opinions, findings, and conclusions expressed in this publication are those of the author and not necessarily those of the lowa Department of Transportation or of the Federal Highway Administration.

State Location





Jackson County Sheet JA 10 of 19





Legend

Existing Designated Routing for the Iowa Great River Road

> Recommended Extension of Iowa Great River Road to State Border

Recommended Realignment of Iowa Great River Road Route

Note:

See IA GRR Route Extension and Realignment Report 08-25-14 for notes

County Abbreviations

AL Allamakee CY Clayton DU Dubuque

JA Jackson CL Clinton

SC Scott MU Muscatine LO Louisa

DM Des Moines

LE Lee

This document issued on:

Tuesday, August 26, 2014

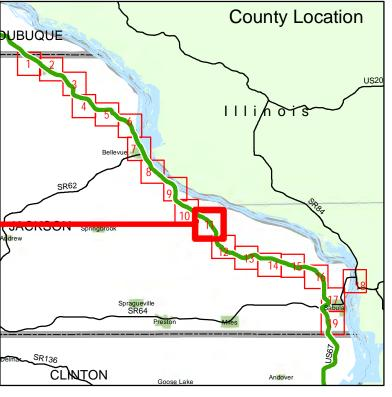
DAVID L. DAHLQUIST ASSOCIATES, LLC

Origin of geo-data: Iowa DOT, ESRI, Inc., and David L. Dahlquist Associates.

The opinions, findings, and conclusions expressed in this publication are those of the author and not necessarily those of the lowa Department of Transportation or of the Federal Highway Administration.

State Location





Jackson County Sheet JA 11 of 19





Legend

Existing
Designated
Routing for the
lowa Great River
Road

Recommended Extension of Iowa Great River Road to State Border

Recommended Realignment of Iowa Great River Road Route

Note:

See IA GRR Route Extension and Realignment Report 08-25-14 for notes

County Abbreviations

AL Allamakee CY Clayton

DU Dubuque JA Jackson

CL Clinton SC Scott

MU Muscatine LO Louisa DM Des Moines

LE Lee

This document issued on:

Tuesday, August 26, 2014

Field Review

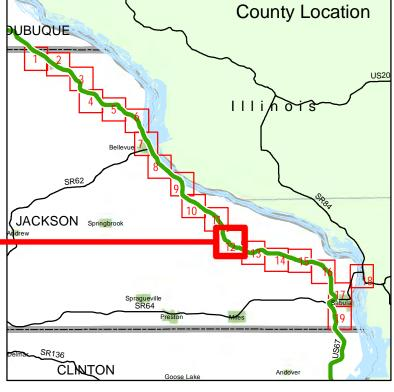
DAVID L. DAHLQUIST ASSOCIATES, LLC

Origin of geo-data: Iowa DOT, ESRI, Inc., and David L. Dahlquist Associates.

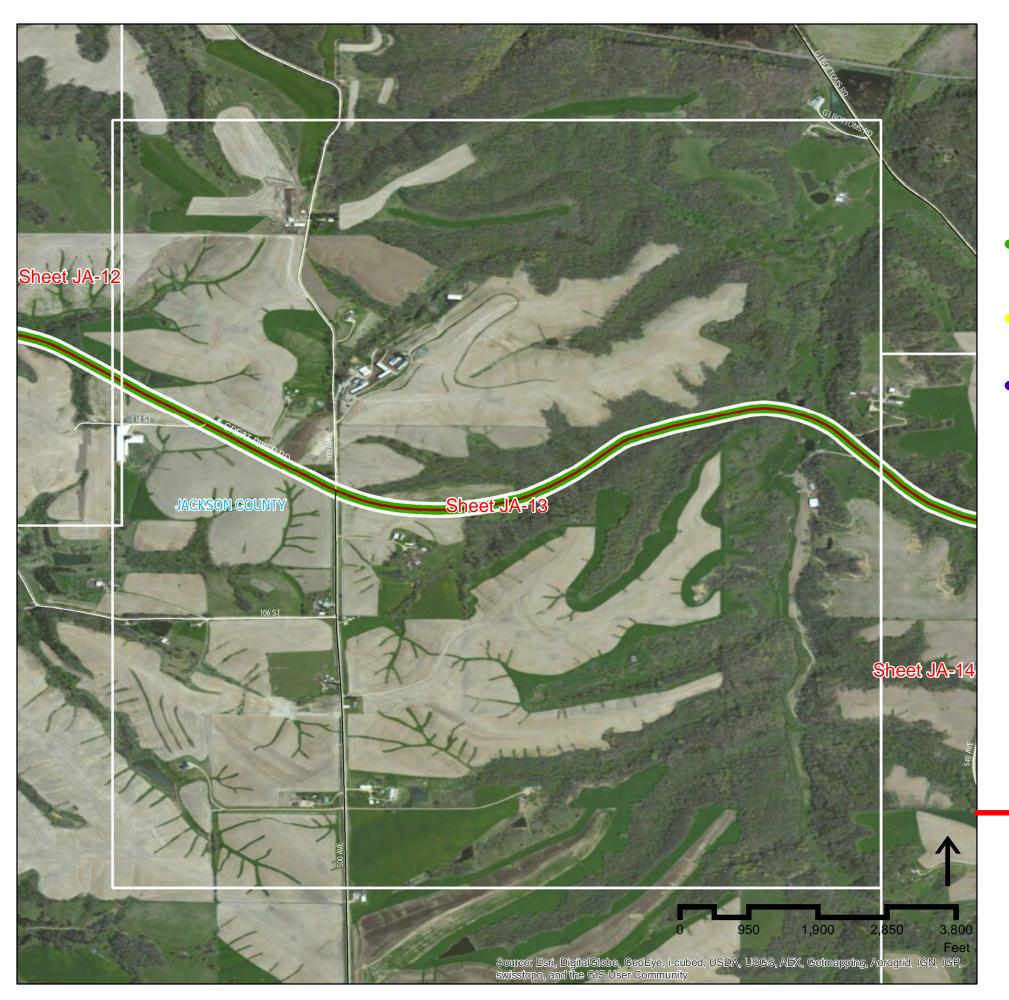
The opinions, findings, and conclusions expressed in this publication are those of the author and not necessarily those of the lowa Department of Transportation or of the Federal Highway Administration.

ghway Administration.





Jackson County Sheet JA 12 of 19





Legend

Existing Designated Routing for the Iowa Great River Road

> Recommended Extension of Iowa Great River Road to State Border

Recommended Realignment of Iowa Great River Road Route

Note:

See IA GRR Route Extension and Realignment Report 08-25-14 for notes

County Abbreviations

AL Allamakee CY Clayton

DU Dubuque JA Jackson CL Clinton

SC Scott MU Muscatine

LO Louisa DM Des Moines

LE Lee

This document issued on:

Tuesday, August 26, 2014

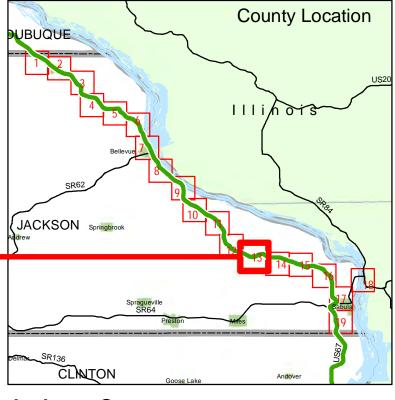
Field Review

DAVID L. DAHLQUIST ASSOCIATES, LLC

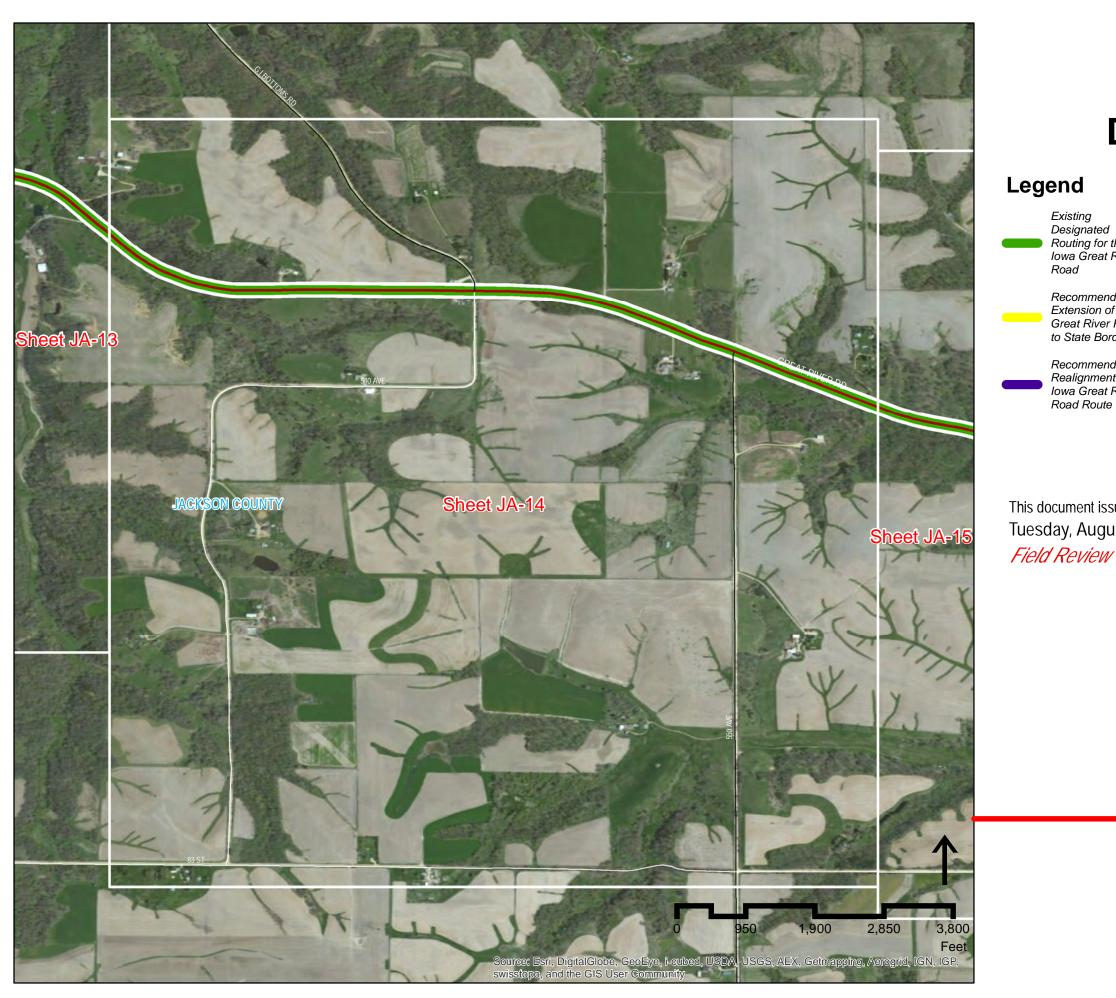
Origin of geo-data: Iowa DOT, ESRI, Inc., and David L. Dahlquist Associates.

The opinions, findings, and conclusions expressed in this publication are those of the author and not necessarily those of the lowa Department of Transportation or of the Federal Highway Administration.





Jackson County Sheet JA 13 of 19





Legend

Existing Designated Routing for the Iowa Great River Road

> Recommended Extension of Iowa Great River Road to State Border

Recommended Realignment of Iowa Great River Road Route

Note:

See IA GRR Route Extension and Realignment Report 08-25-14 for notes

County Abbreviations

AL Allamakee CY Clayton DU Dubuque

JA Jackson CL Clinton

SC Scott MU Muscatine

LO Louisa DM Des Moines LE Lee

This document issued on:

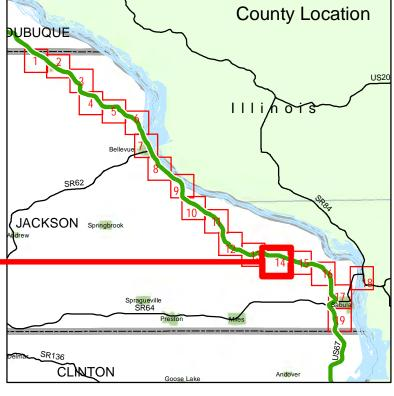
Tuesday, August 26, 2014

DAVID L. DAHLQUIST ASSOCIATES, LLC

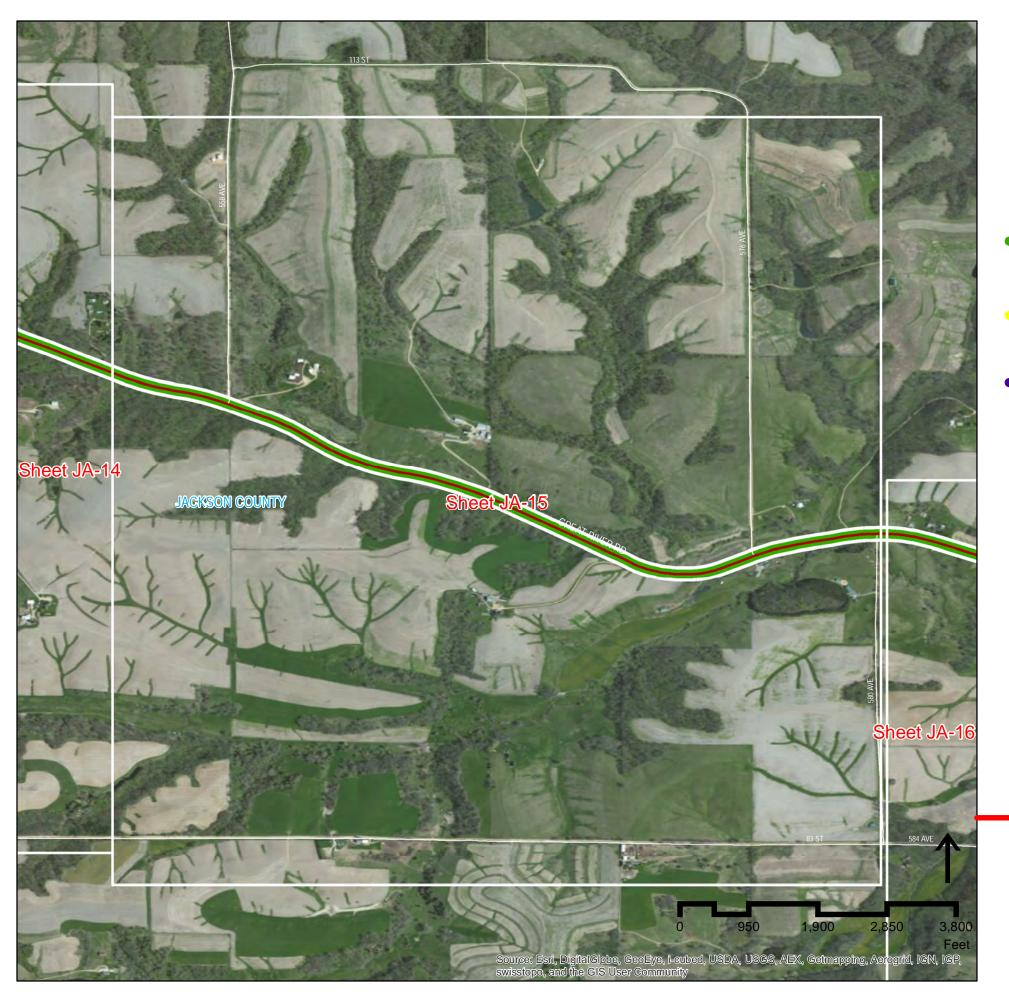
Origin of geo-data: Iowa DOT, ESRI, Inc., and David L. Dahlquist Associates.

The opinions, findings, and conclusions expressed in this publication are those of the author and not necessarily those of the lowa Department of Transportation or of the Federal Highway Administration.





Jackson County Sheet JA 14 of 19





Legend

Existing Designated Routing for the Iowa Great River Road

> Recommended Extension of Iowa Great River Road to State Border

Recommended Realignment of Iowa Great River Road Route

Note:

See IA GRR Route Extension and Realignment Report 08-25-14 for notes

County Abbreviations

AL Allamakee CY Clayton DU Dubuque

JA Jackson CL Clinton

SC Scott MU Muscatine

LO Louisa DM Des Moines

LE Lee

This document issued on:

Field Review

Tuesday, August 26, 2014

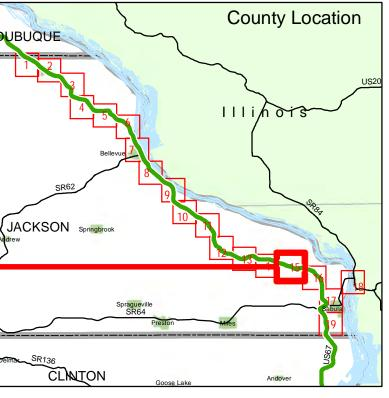
DAVID L. DAHLQUIST ASSOCIATES, LLC

Origin of geo-data: Iowa DOT, ESRI, Inc., and David L. Dahlquist Associates.

The opinions, findings, and conclusions expressed in this publication are those of the author and not necessarily those of the lowa Department of Transportation or of the Federal Highway Administration.

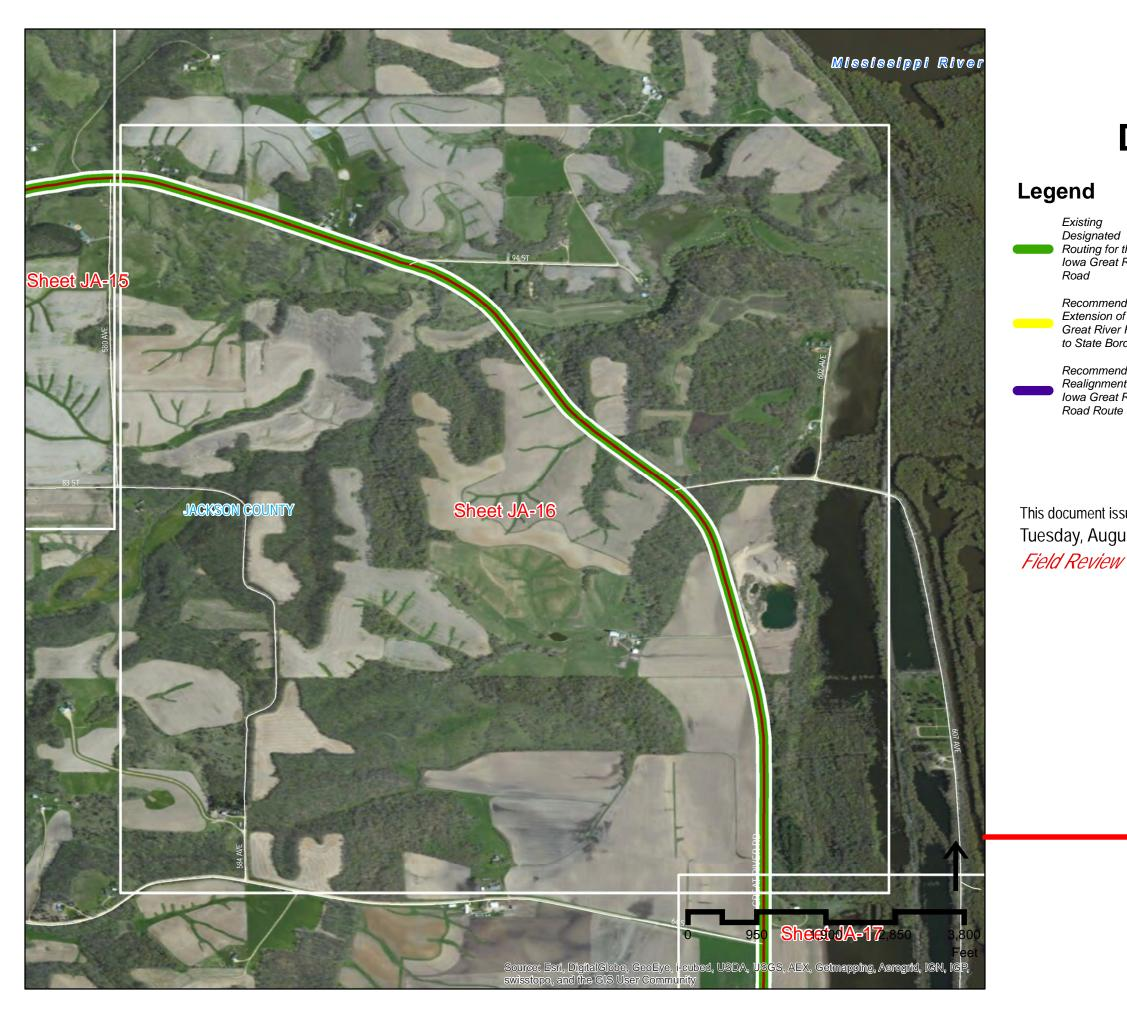
State Location





Jackson County

Sheet JA 15 of 19





Legend

Existing Designated Routing for the Iowa Great River Road

> Recommended Extension of Iowa Great River Road to State Border

Recommended Realignment of Iowa Great River Road Route

Note:

See IA GRR Route Extension and Realignment Report 08-25-14 for notes

County Abbreviations

AL Allamakee CY Clayton DU Dubuque

JA Jackson CL Clinton

SC Scott MU Muscatine

LO Louisa DM Des Moines

LE Lee

This document issued on:

Tuesday, August 26, 2014

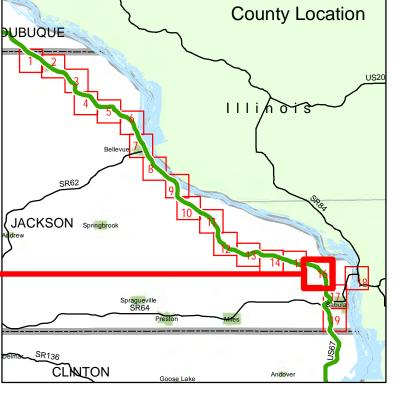
DAVID L. DAHLQUIST ASSOCIATES, LLC

Origin of geo-data: Iowa DOT, ESRI, Inc., and David L. Dahlquist Associates.

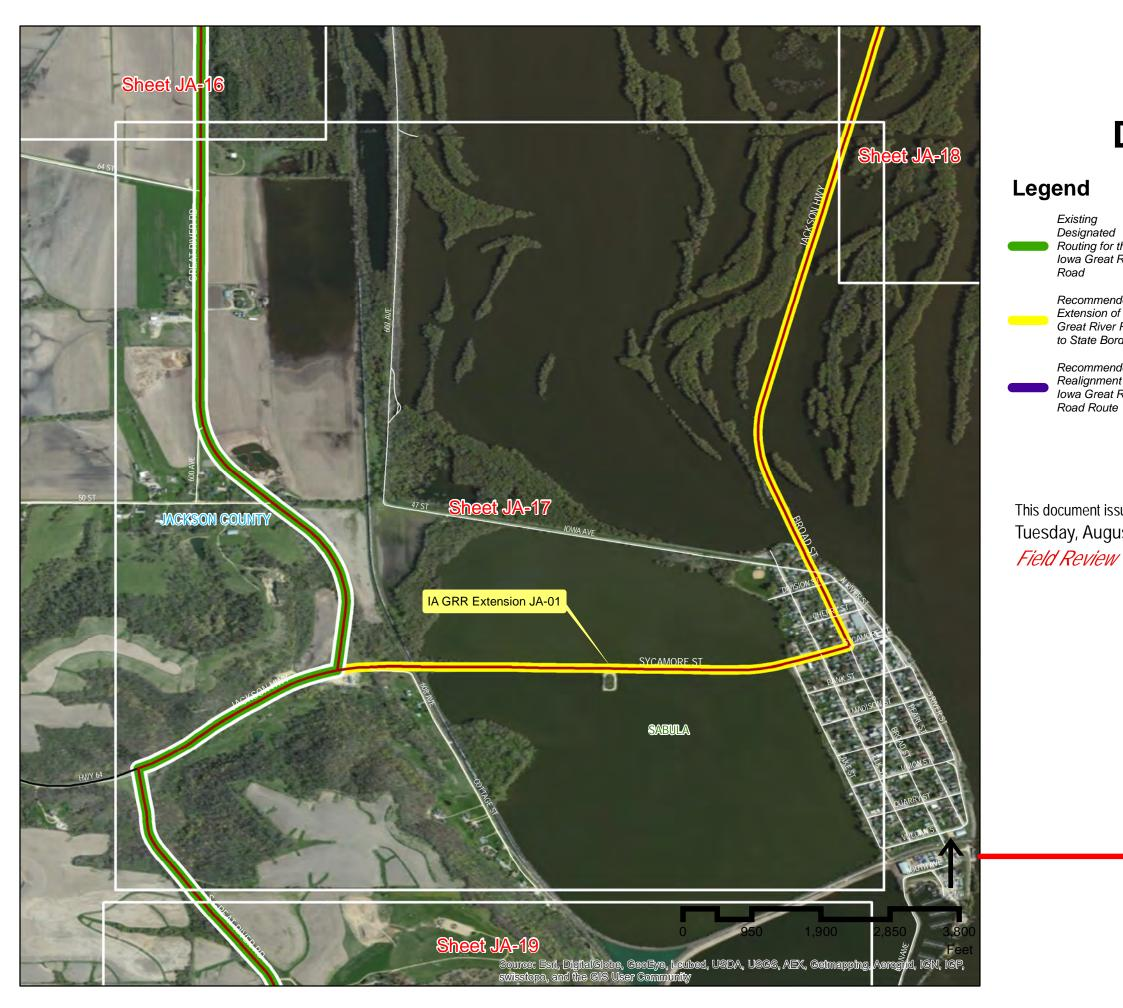
The opinions, findings, and conclusions expressed in this publication are those of the author and not necessarily those of the lowa Department of Transportation or of the Federal Highway Administration.

State Location





Jackson County Sheet JA 16 of 19





Legend

Existing Designated Routing for the Iowa Great River Road

Recommended Extension of Iowa Great River Road to State Border

Recommended Realignment of Iowa Great River Road Route

Note:

See IA GRR Route Extension and Realignment Report 08-25-14 for notes

County Abbreviations

AL Allamakee CY Clayton DU Dubuque

JA Jackson CL Clinton SC Scott

MU Muscatine LO Louisa

DM Des Moines LE Lee

This document issued on:

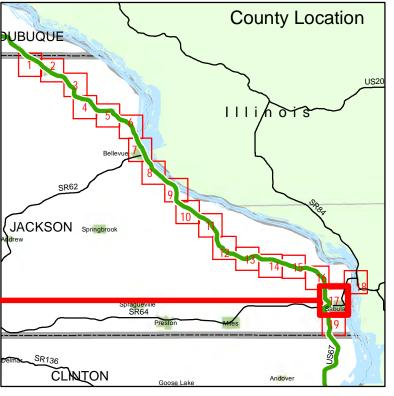
Tuesday, August 26, 2014

DAVID L. DAHLQUIST ASSOCIATES, LLC

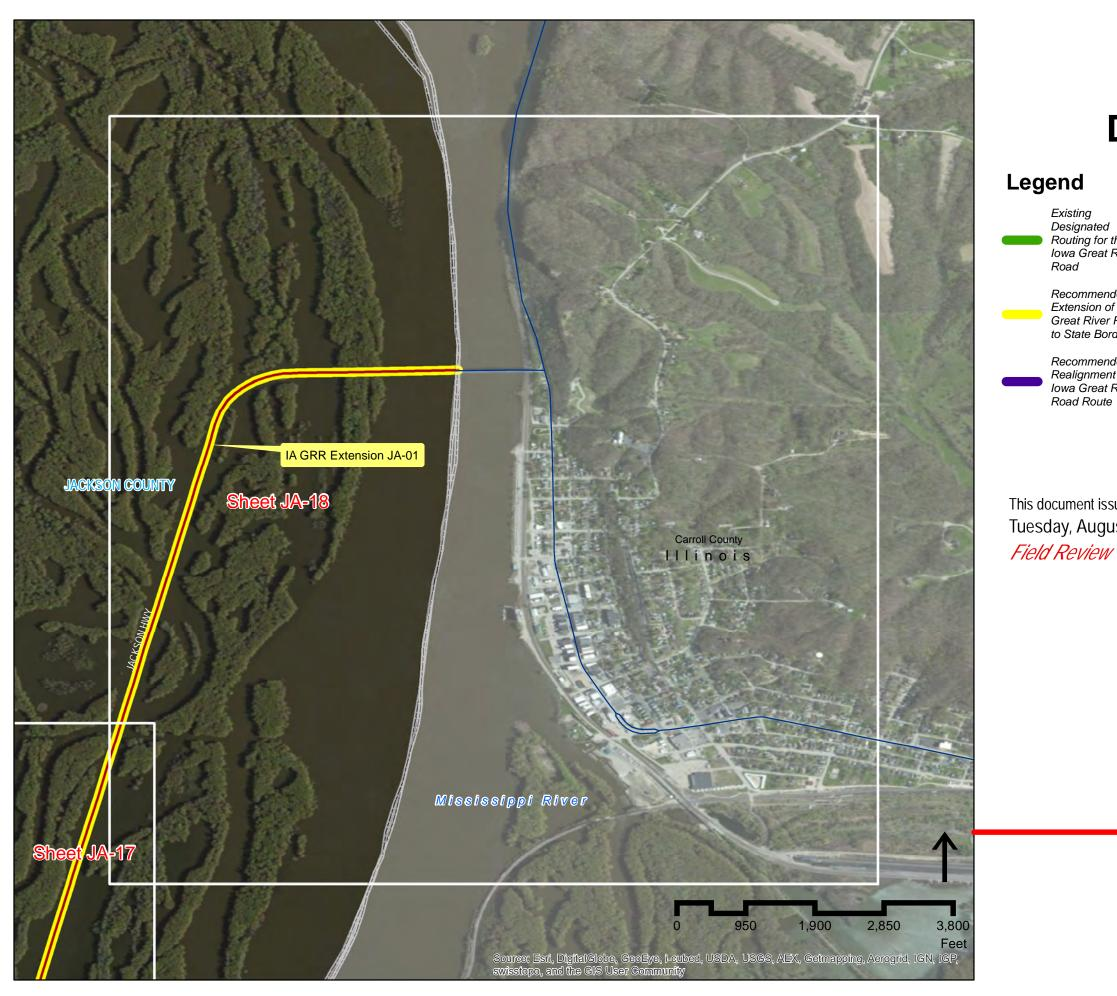
Origin of geo-data: Iowa DOT, ESRI, Inc., and David L. Dahlquist Associates.

The opinions, findings, and conclusions expressed in this publication are those of the author and not necessarily those of the lowa Department of Transportation or of the Federal Highway Administration.





Jackson County Sheet JA 17 of 19





Legend

Existing Designated Routing for the Iowa Great River Road

Recommended Extension of Iowa Great River Road to State Border

Recommended Realignment of Iowa Great River Road Route

Note:

See IA GRR Route Extension and Realignment Report 08-25-14 for notes

County **Abbreviations**

AL Allamakee CY Clayton

DU Dubuque JA Jackson CL Clinton

SC Scott MU Muscatine

LO Louisa DM Des Moines LE Lee

This document issued on:

Tuesday, August 26, 2014

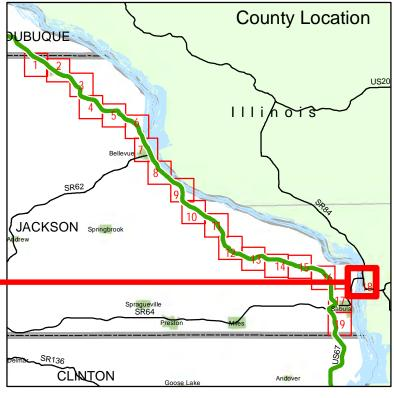
DAVID L. DAHLQUIST ASSOCIATES, LLC

Origin of geo-data: Iowa DOT, ESRI, Inc., and David L. Dahlquist Associates.

The opinions, findings, and conclusions expressed in this publication are those of the author and not necessarily those of the lowa Department of Transportation or of the Federal Highway Administration.

State Location





Jackson County Sheet JA 18 of 19





Legend

Existing
Designated
Routing for the
lowa Great River
Road

Recommended Extension of Iowa Great River Road to State Border

Recommended Realignment of Iowa Great River Road Route

Note:

See IA GRR Route Extension and Realignment Report 08-25-14 for notes

County Abbreviations

AL Allamakee CY Clayton

DU Dubuque JA Jackson

CL Clinton SC Scott MU Muscatine

LO Louisa
DM Des Moines

LE Lee

This document issued on:

Tuesday, August 26, 2014

Field Review

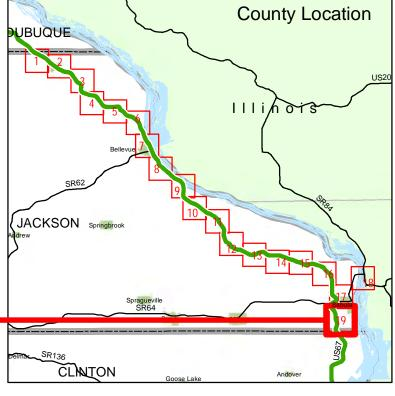
DAVID L. DAHLQUIST ASSOCIATES, LLC

Origin of geo-data: Iowa DOT, ESRI, Inc., and David L. Dahlquist Associates.

The opinions, findings, and conclusions expressed in this publication are those of the author and not necessarily those of the lowa Department of Transportation or of the Federal Highway Administration.

lighway Administration.





Jackson County

Sheet JA 19 of 19