

## WELCOME TO IOWA!

The people of lowa warmly welcome you as you travel to and discover lowa's hospitality and diversity when you arrive. Enjoy gatherings. Admire the creativity of lowa artisans, demonstrating their skills at a fine arts festival. lowans are proud of their heritage and ready to share their architectural treasures, historic landmarks and ethnic traditions.

AWOI

Wander off the beaten path to explore an Iowa Scenic Byway, or chart your own course to admire the beauty of lowa's hills and valleys, forests and plains. Remnants of the tallgrass prairie await; rare Loess Hills geological formations beckon you to slow down and experience the many landscapes of lowa.

Hundreds of miles of trails tempt you to set out on foot or bicycle. Thousands of acres of state parks offer back-to-nature experiences and modern amenities. And millions of memories are made.

Discover lowa's bounty for yourself, and please travel safely to your lowa destination.







PRIMARY IOWA WELCOME CENTERS

IOWA TRANSPORTATION MAP • FREE DISTRIBUTION ONLY

**Burlington** — 400 Front Street **Davis City** — Interstate 35, north of Exit 4 **Le Claire** — 900 Eagle Ridge Road **Northwood** — Interstate 35, Exit 214

**Sergeant Bluff** — Interstate 29, south of Exit 141 **Underwood** — Interstate 80, north of Exit 17 Wilton — Interstate 80, west of Exit 271, west of Davenport

## IOWA WELCOME CENTERS

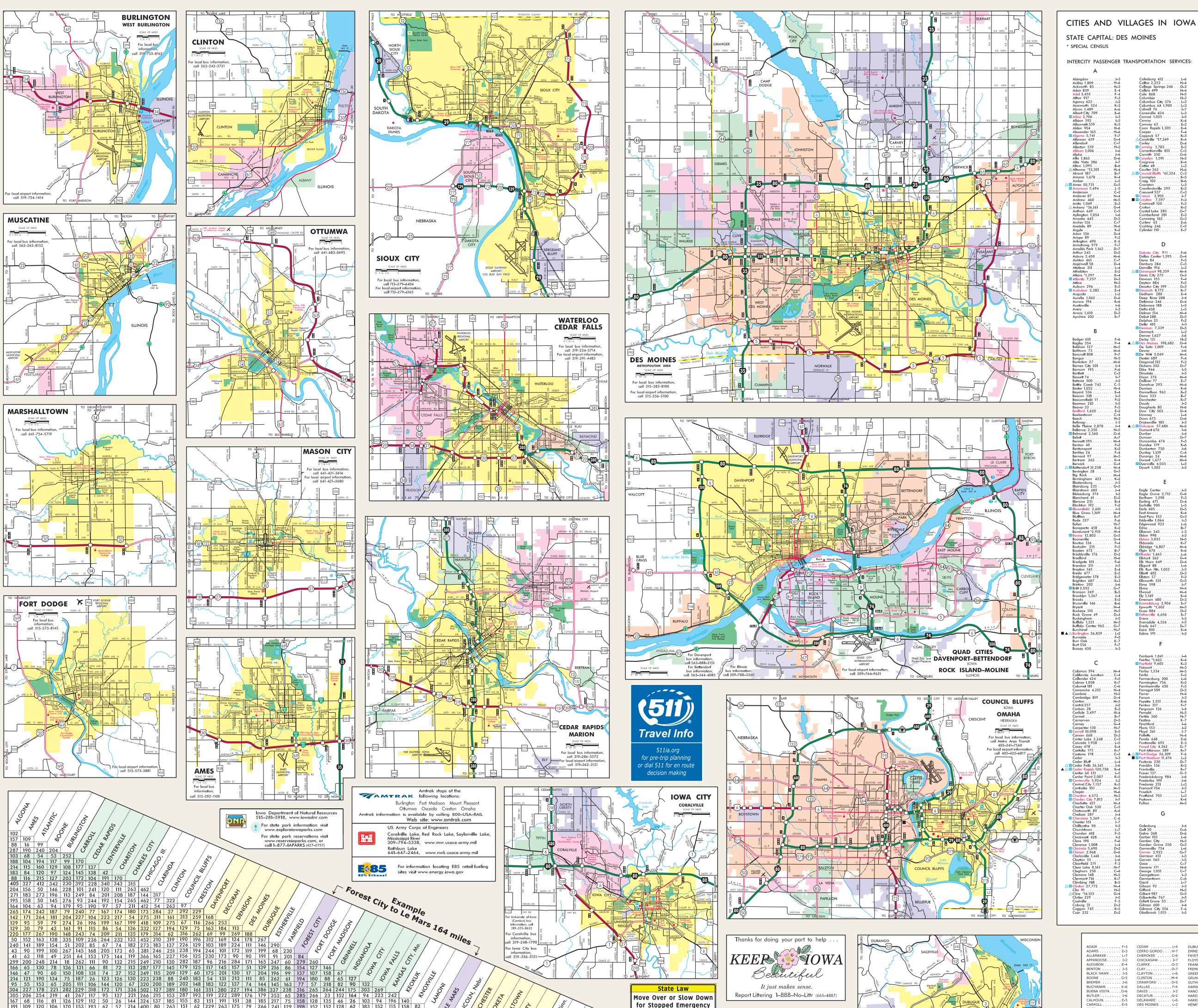
**Arnolds Park** — 243 W. Broadway **Bloomfield** — 301 N. Washington **Council Bluffs** — Interstate 80, Exit 1B **Dows** — West Train and Depot streets **Dubuque** — 300 Main Street **Elkader** — Hwy. 13, five miles south of Elkader **Elk Horn** — 4038 Main Street **Emmetsburg** — 1121 Broadway Street **Lamoni** — Interstate 35. Exit 4 **Missouri Valley** — Hwy. 30, three miles east of Missouri Valley **Percival** — Interstate 29, Exit 10, 2804 Crossroads Drive

**Sioux City** — 1000 Larsen Park Road TRAVEL INFORMATION

For information on lowa attractions, accommodations, recreation and festivals, contact: **IOWA TOURISM OFFICE** 

Iowa Department of Economic Development 200 E. Grand Avenue Des Moines, IA 50309 515-725-3083 | 800-345-IOWA traveliowa.com





or Maintenance Vehicles

IT'S OUR LAW

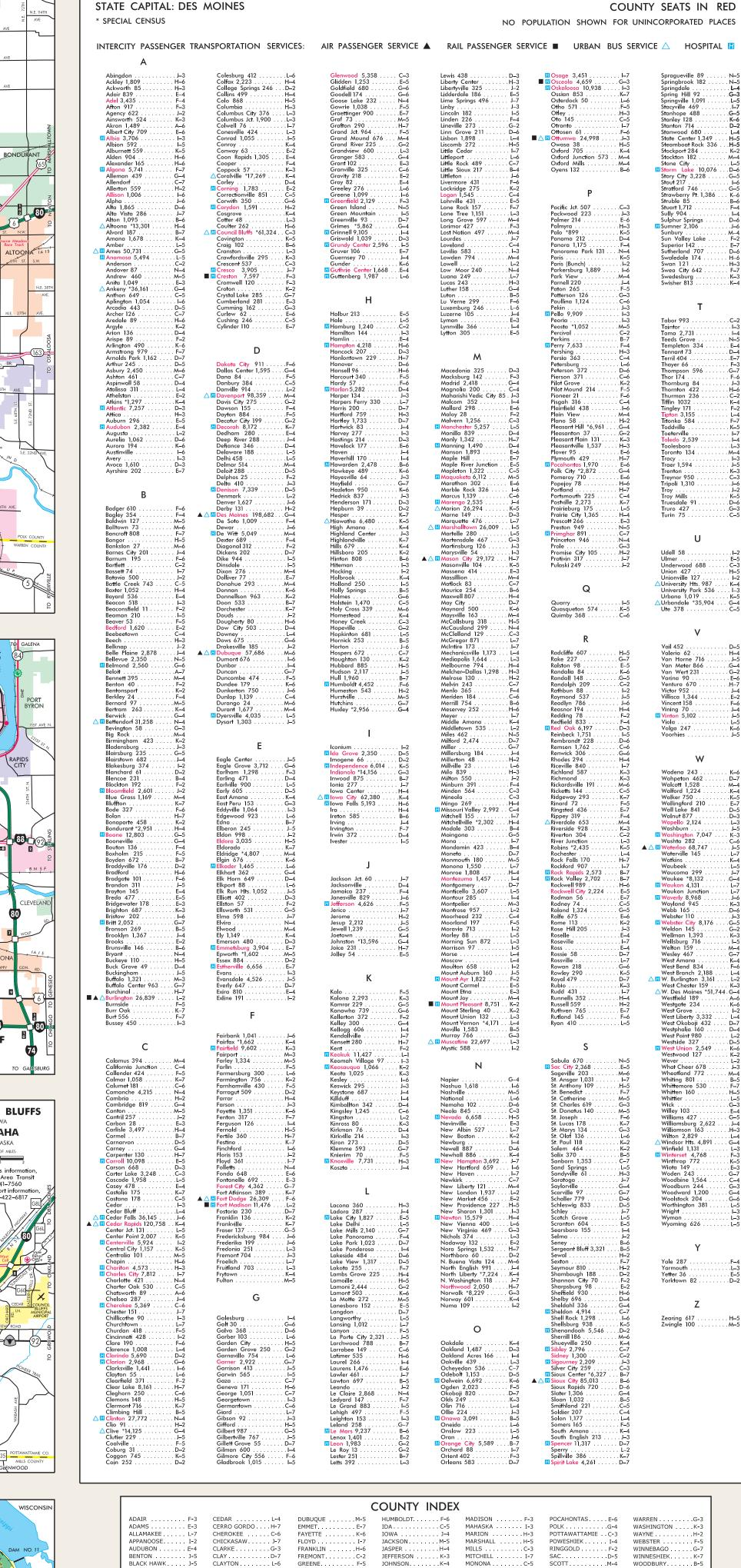
DUBUQUE

call 563–589–4196
For local airport information,
call 563–589–4127


Designed and published by: Iowa Department of Transportation

Planning, Programming and Modal Division Office of Transportation Data

System Enhancement



2000 POPULATION 2,926,324



	ALLAMAKEE L-7 APPANOOSE I-2	CHEROKEE C-6 CHICKASAW J-7	FAYETTE K-6 FLOYD I-7	IOWA J-4 JACKSON M-5	MARIONH-3 MARSHALLH-5	POTTAWATTAMIE . C-3 POWESHIEK I-4	WAYNE
	AUDUBON E-4	CLARKE G-3	FRANKLINH-6	JASPER H-4	MILLS	RINGGOLD F-2	WINNEBAGO G-
,	BENTON J-5	CLAY D-7	FREMONT C-2	JEFFERSON K-3	MITCHELL I-7	SAC	WINNESHIEKK-
	BLACK HAWK J-5	CLAYTON L-6	GREENE F-5	JOHNSONK-4	MONONA C-5	SCOTTM-4	WOODBURYB-
- 1	BOONE G-5	CLINTON M-4	GRUNDY I-5	JONES L-5	MONROE I-3	SHELBY D-4	WORTH
- 1	BREMER J-6	CRAWFORD D-5	GUTHRIE E-4	KEOKUK J-3	MONTGOMERY D-3	SIOUX B-7	WRIGHT
	BUCHANAN K-6	DALLAS F-4	HAMILTON G-5	KOSSUTH F-7	MUSCATINEL-4	STORYH-5	
- 1	BUENA VISTA D-6	DAVIS J-2	HANCOCK	LEE L-2	O'BRIEN	TAMA I-5	
	BUTLER I-6	DECATUR	HARDINH-5	LINN K-5	OSCEOLA C-7	TAYLOR E-2	
- 1	CALHOUN E-5	DELAWAREL-6	HARRISON C-4	LOUISA L-3	PAGED-2	UNION F-3	
- 1	CARROLL E-5	DES MOINES L-2	HENRY K-3	LUCASH-3	PALO ALTO E-7	VAN BURENK-2	
,	CASS E-3	DICKINSON D-7	HOWARD J-7	LYON B-7	PLYMOUTH B-6	WAPELLO J-3	

Main Office: 800 Lincoln Way Ames, IA 50010			Public Transit:	515-239-1140 or www.iatransit.com 515-239-1140 or www.iawings.com	
Phone: Web Site:	` ' '		Aviation:		
Commercia	I Vehicle Information	: 800-925-6469 (toll free in U.S.)			

## **EMERGENCY ROADSIDE ASSISTANCE**

To seek assistance or report emergencies requiring response from medical, fire or law enforcement personnel, dial 911.

Bicyclists:

515-233-7/33 or www.iowadot.gov/iowabikes

To contact the Iowa State Patrol for non-emergency situations, call 800-525-5555.

515-239-1290

Bridge Embargos: