moo. AWOlloubrt



94M NOITATAO92NAAT 2102

WELCOME TO IOWA!

On behalf of all lowans, it is our pleasure to welcome you to the great state of lowa. Whether you are visiting family and friends, enjoying a weekend getaway, visiting one of lowa's great scenic destinations, or just passing through, we hope you have a pleasant experience.

lowans' work ethic has long been admired and has allowed us to attract world-class business and industry. Iowa's economy is a diverse blend of many sectors, including agriculture, insurance and financial services, biotechnology, renewable energy, and information technology.

We hope that you take in all that lowa has to offer. Enjoy our great shopping, exceptional dining, beautiful parks, trails and wildlife, and hometown hospitality.

lowa offers scenic waterways on the eastern and western borders that are sure to provide relaxation and marvelous views. Our rich wildlife and parks system offers the outdoor enthusiasts an opportunity to explore. Our main streets and hospitality extend a warm welcome to our visitors

Regardless of the purpose of your visit, your safety while traveling within the state of lowa is of paramount importance to us. Road condition reports are available at www.511ia.org or by calling either 511 (inside lowa) or 800-288-1047 (outside the state).

We welcome you to play — we invite you to stay.

Sincerely,

SOY INK





- very E Broustee Terry E. Branstad Governor of Iowa

Sin Keynolds Kim Revnolds Lt. Governor of Iowa

- 63

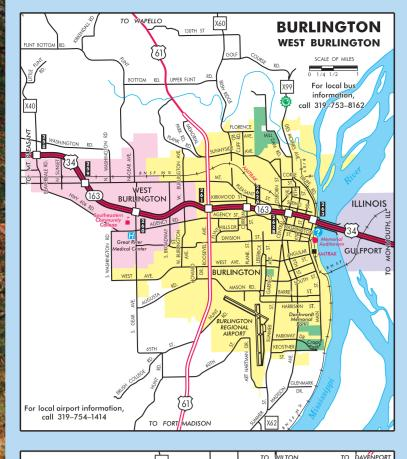
COVER PHOTOGRAPHY: River Bluffs Scenic Byway, near Eldorado (Don Poggensee). Ledges State Park, near Boone. Pappajohn Sculpture Park, Des Moines (Bill Nellans), Creston/ nion County Visitor Center (Charley Starnes) Biking at Saylorville Lake (Lynn Walters).

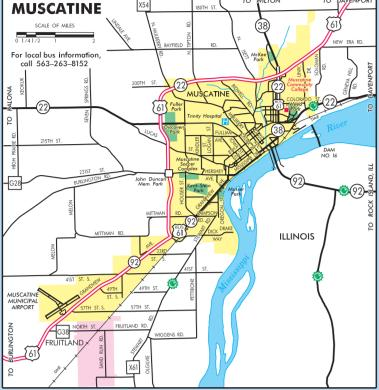
IOWA TRANSPORTATION MAP • FREE DISTRIBUTION ONLY

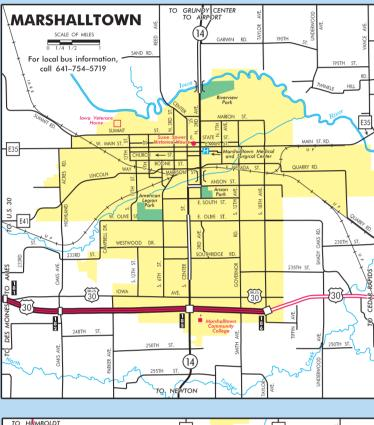
IOWA WELCOME CENTERS Arnolds Park — 243 W. Broadway @ **Bloomfield** — 301 N. Washington Burlington — 400 Front St. @ Council Bluffs — Interstate 80, exit 1B @ Davis City — Interstate 35, north of exit 4 @ **Dows** — Train and Garfield streets Dubuque — 300 Main St. @ Elk Horn — 4038 Main St. @ **Elkader** — Hwy. 13, five miles south of Elkader Emmetsburg — 1121 Broadway St. @ Lamoni — Interstate 35, exit 4 @ **Missouri Valley** — Hwy. 30, three miles east of Missouri Valley ด Nashua — 10 Amherst Boulevard @ Northwood — Interstate 35, exit 214 @ **Percival** — Interstate 29, exit 10, 2804 Crossroads Drive ด Sergeant Bluff — Interstate 29, south of exit 141 ด Sioux City — 1000 Larsen Park Road Underwood — Interstate 80, north of exit 17 @ Wilton — Interstate 80, west of exit 271, west of Davenport ด TRAVEL INFORMATION For information on lowa attractions, accommodations, recreation and festivals, contact:

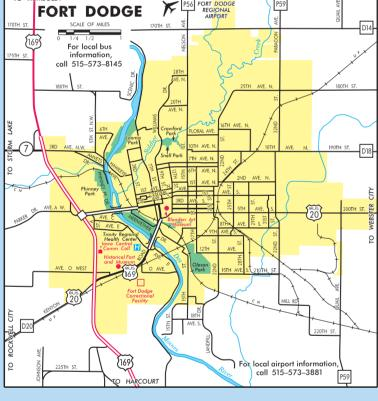
IOWA TOURISM OFFICE Iowa Economic Development Authority 200 E. Grand Ave. Des Moines, IA 50309 515-725-3084 | 800-345-IOWA traveliowa.com

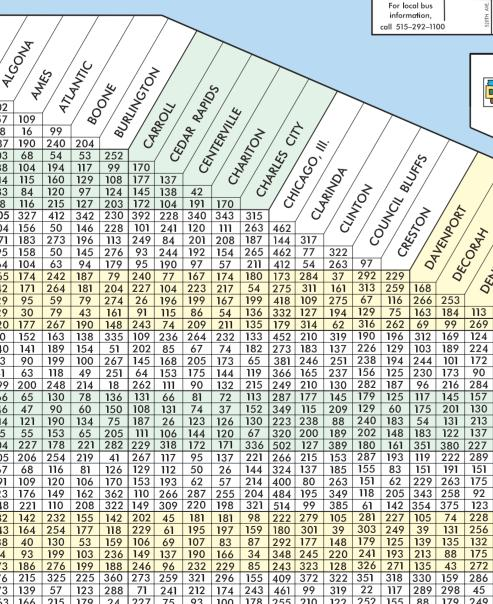


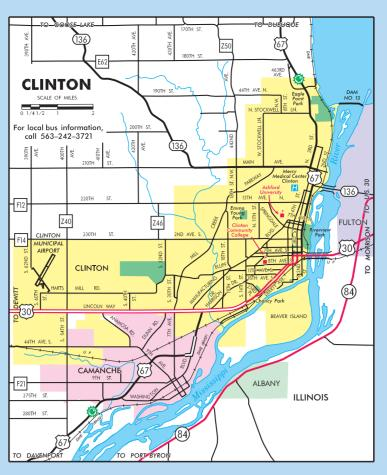


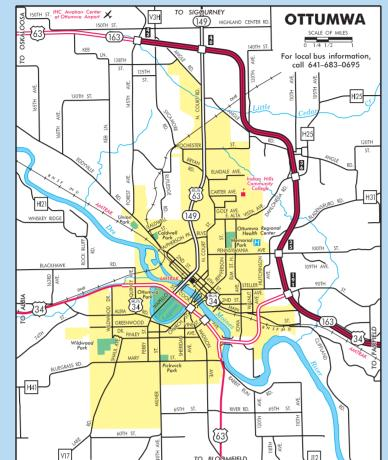


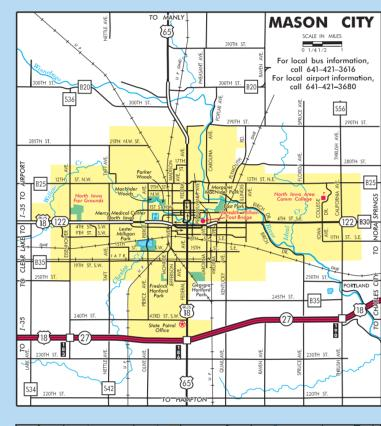


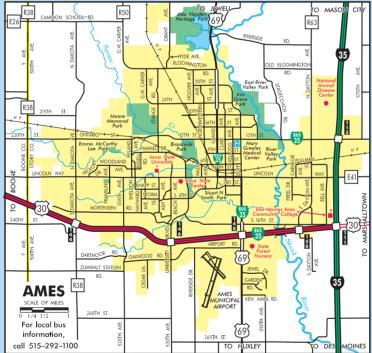






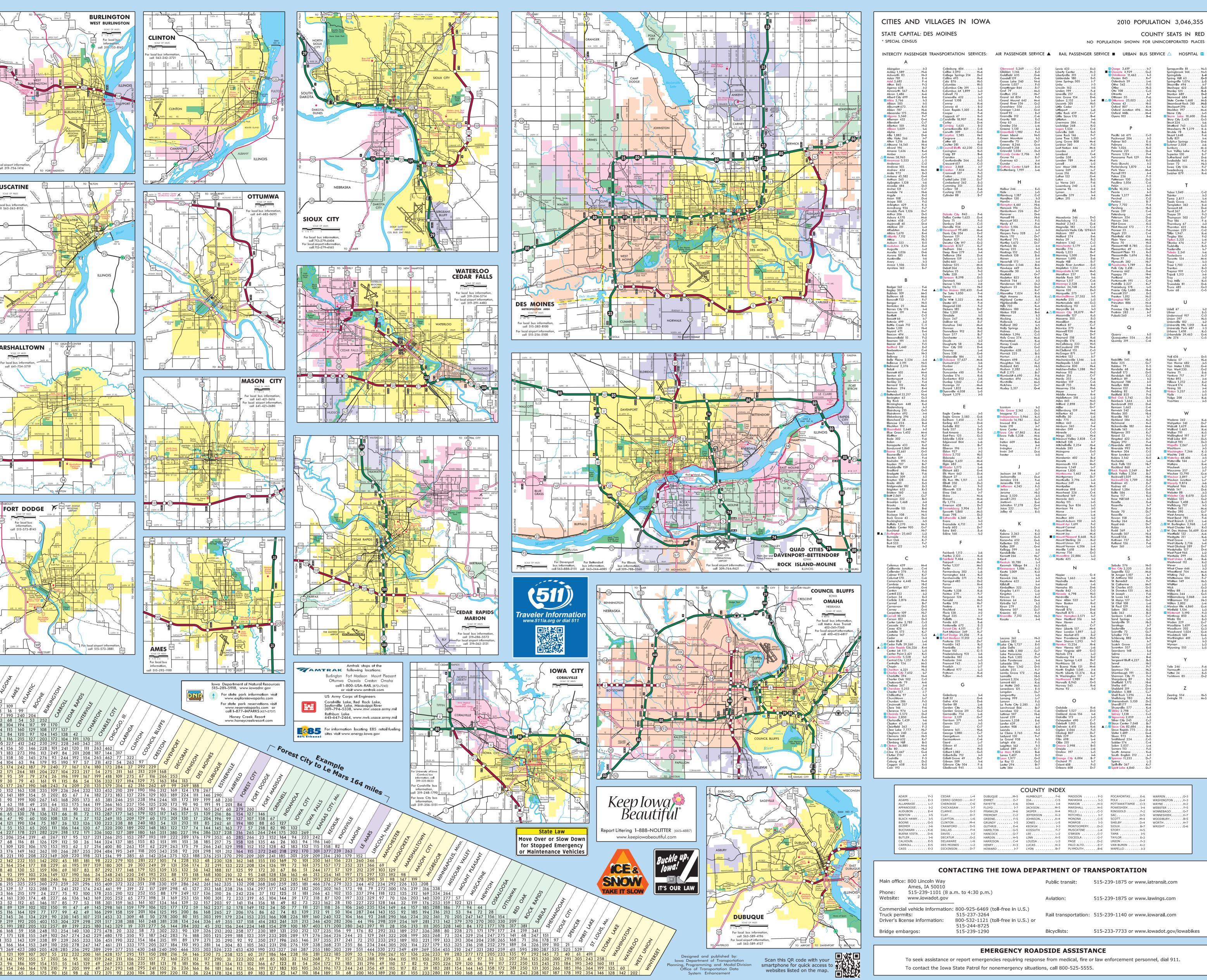






Iowa Department of Natural Resources –281–5918, www.iowadnr.gov DNI For state park information visit www.exploreiowaparks.com For state park reservations visit www.reserveiaparks.com or call 1-877-IAPARKS (427-2757) Honey Creek Resort www.honeycreekresort.com

31 223 202 69 85 103



To contact the Iowa State Patrol for nonemergency situations, call 800-525-5555.

Waubee

Wyoming 515

Yale 246 . . . Yarmouth . . . Yetter 34 . . . Yorktown 85

Y

Zearing 554 H-5 Zwingle 91 M-5

Spragueville 8

Sulphur Springs Sumner 2,028.

10,600