


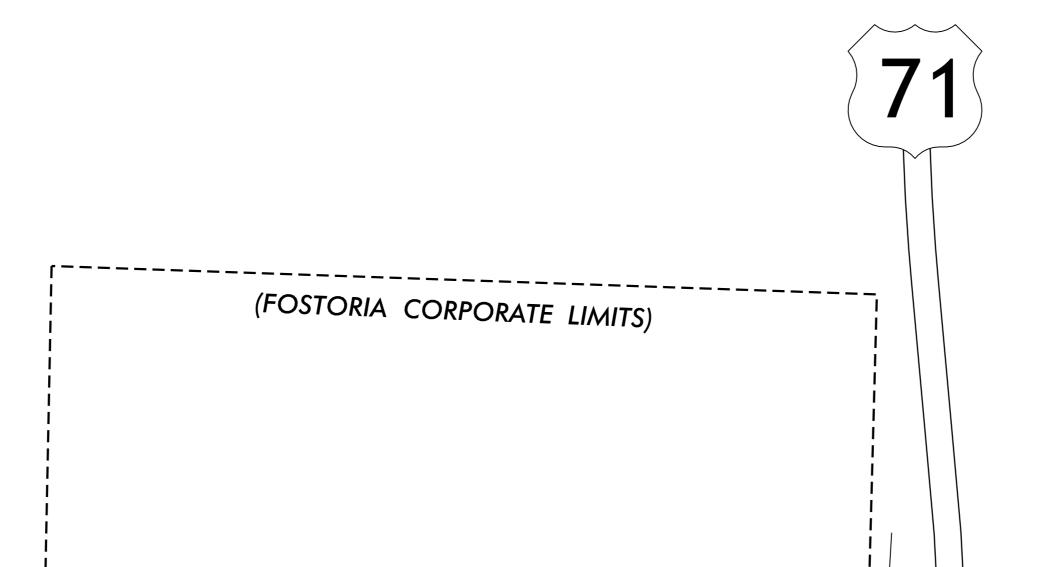
TRAFFIC FLOW MAP OF

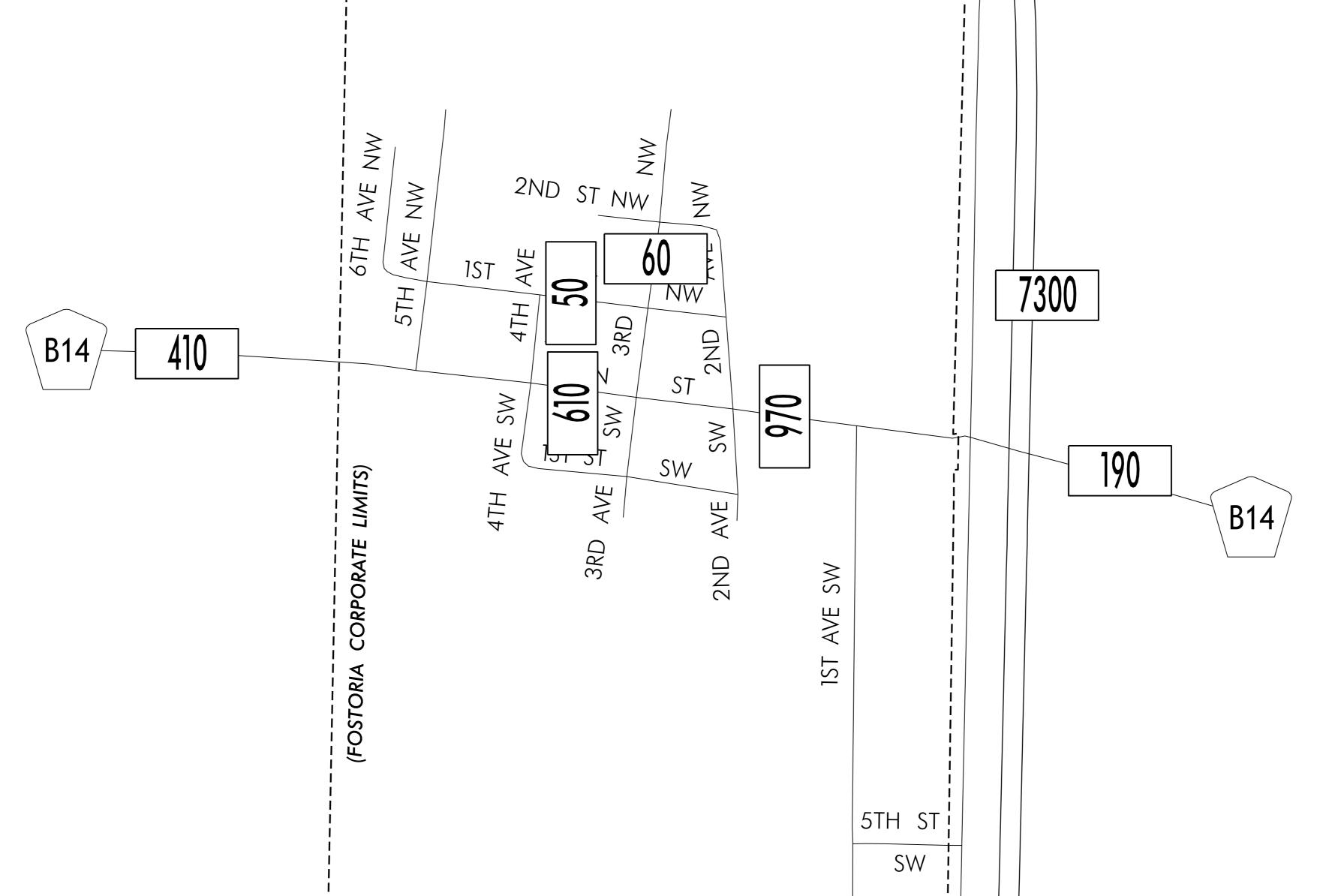
**FOSTORIA** 

**CLAY COUNTY** 

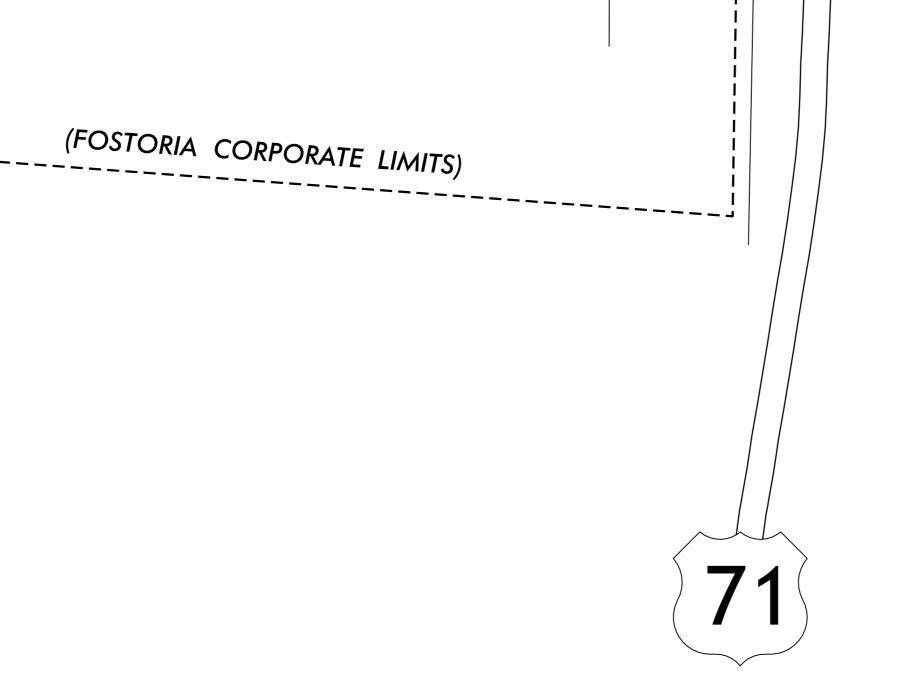


2019 ANNUAL AVERAGE DAILY TRAFFIC





PREPARED BY IOWA DEPARTMENT OF TRANSPORTATION DIVISION OF PLANNING AND PROGRAMMING OFFICE OF SYSTEM PLANNING PHONE (515) 239–1289





LEGEND