



TRAFFIC FLOW MAP OF

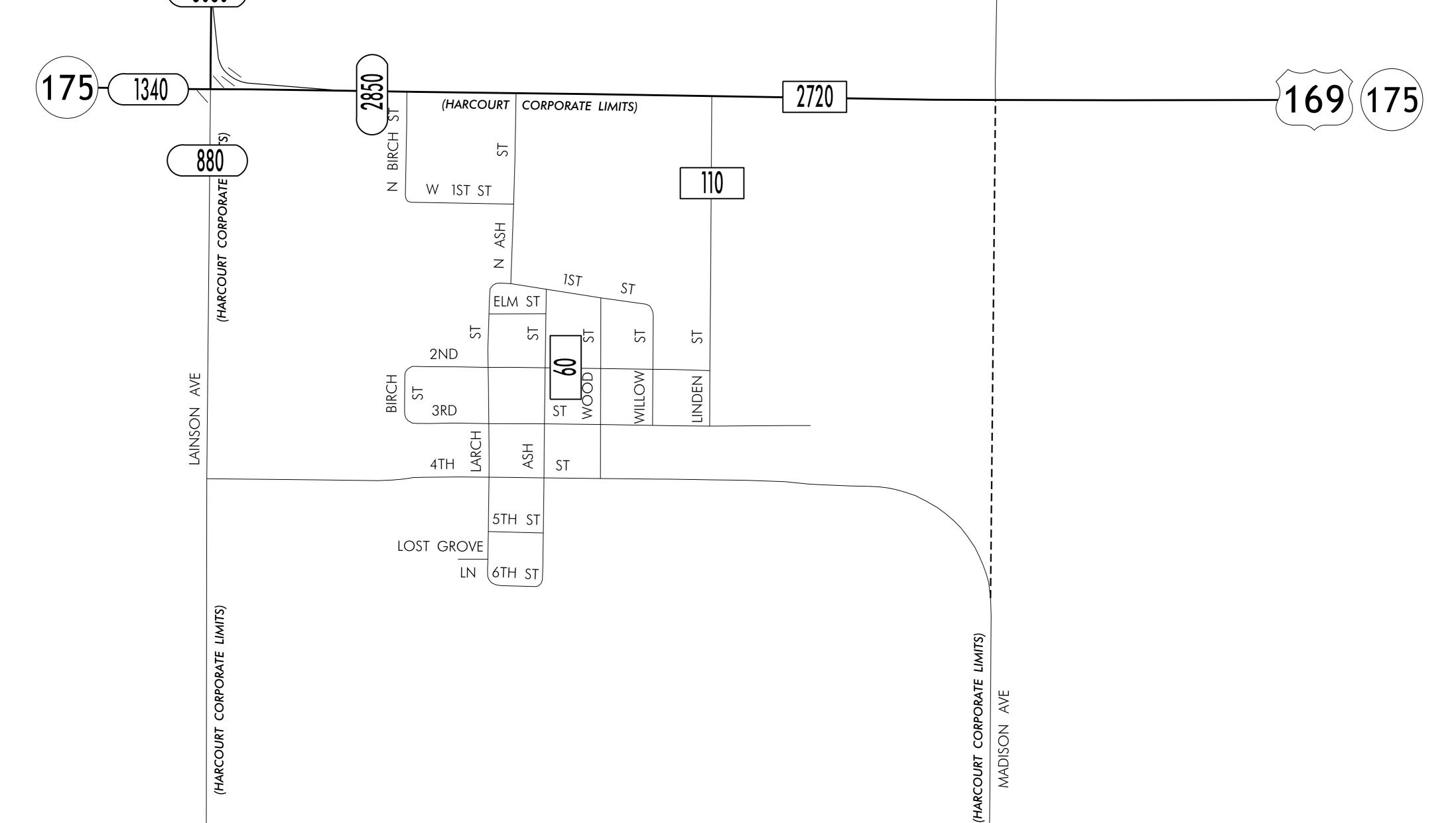
HARCOURT

WEBSTER COUNTY

2019 ANNUAL AVERAGE DAILY TRAFFIC







(HARCOURT CORPORATE LIMITS)

PREPARED BY IOWA DEPARTMENT OF TRANSPORTATION DIVISION OF PLANNING AND PROGRAMMING OFFICE OF SYSTEM PLANNING PHONE (515) 239–1289

LEGEND

