

Iowa Mississippi River Parkway Commission Condition of the Road Report

Iowa Great River Road CORRIDOR MANAGEMENT PLAN

March 3, 2015

Prepared by:





The 2015 Corridor Management Plan Library for the Iowa Great River Road

A comprehensive collection of data, research findings, reports, maps, and presentations which provide additional detail and support for the 2015 Corridor Management Plan of the Iowa Great River Road. Each document is referenced with a lettered icon and title. Document files can be downloaded at www.iowadot.gov/iowasbyways/IAGRR-CMP.html and www.ddaforum.com/DocumentLibrary.aspx.



Contents

| Contents | ii |
|---|-----|
| 2015 Iowa Mississippi River Parkway Commission Membership | iv |
| Condition of the Road Contents | v |
| Introduction Corridor Management Plan Update | |
| Historical Perspective | 1 |
| Demographic Data Iowa Great River Road Census Data | |
| 1. Iowa Great River Road Route | 9 |
| 2. Intrinsic Qualities | |
| 3. Intrinsic Quality Protection | |
| 4. Partnership Identification Principle Fulfillment Partners | |
| 5. Development Strategy | |
| 6. Public Participation | |
| 7. Safety Assessment | |
| 8. Commerce Accomodation | |
| 9. Visitor Experience | 50 |
| Iowa Great River Road National Scenic Byways Program Grant Applications, 1993 - 2012 | 52 |
| 10. Outdoor Advertising Compliance | |
| 11. Signage | |
| Additional Signage Recommendations | |
| 12. Marketing and Promotions | 95 |
| Types of Byway Visitors | 114 |
| Who Drives a Designated Scenic Byway? | 114 |
| Byway Travel Segments | 115 |

| Geographic Proximity | 117 |
|--|-----|
| Specific Leisure Travel Segments Using the Byway | 117 |
| 13. Roadway Modification | |
| 14. Interpretation Plan | |
| Great River Road Interpretive Themes and Stories | |

2015 Iowa Mississippi River Parkway Commission Membership

Allamakee County Jane Regan jregan@leschenskyins.com 563-380-3635

Clayton County Lori Wallace huknorth@yahoo.com 319-551-6171

<u>Clinton County</u> Edith Pfeffer edithrpfeffer@yahoo.com 563-243-7751

Des Moines County Debra Jochims debjochims@aol.com 319-752-4455

Dubuque County John Goodmann jgoodmann@real-good.com 563-599-4350

Iowa Department of Transportation Mary Stahlhut Iowa Byways Program Coordinator Mary.stahlhut@dot.iowa.gov 515-239-1369

Byway Planning Consultant

DAVID L. DAHLQUIST ASSOCIATES, LLC 1321 SW 31st Lane Ankeny, IA 50023 www.ddaforum.com

David L. Dahlquist, President ddahlquist@outlook.com office: 515-963-1989 cell: 515-326-1593 Breann Bye, Associate breannbye@outlook.com office: 515-963-1989 cell: 641-521-9340

Jackson County Lori Roling tlroling@yahoo.com 563-542-1243

Lee County Larry Kruse kruselw@hotmail.com 319-469-2018

Louisa County Jay Schweitzer jayts@yahoo.com 319-728-2219

Muscatine County Daniel Petersen srpeters@hotmail.com 563-263-3527

Scott County Scott Tunnicliff hcvscott@gmail.com 563-322-8293

Condition of the Road Contents

INTRODUCTION

The Iowa Great River Road Condition of the Road Report presents information and analysis about the current status of a variety of topics which impact the Iowa Great River Road and its success at protecting and conserving intrinsic resources, promoting the Byway to visitors and interpreting its stories, providing a positive visitor experience through physical improvements, and supporting the Byway administratively.

A Corridor Management Plan needs to be maintained and updated to reflect a variety of elements related to the management and operations of the byway as a National Scenic Byway. The Federal Highway Administration outlines fourteen key elements that a byway Corridor Management Plan must cover, and this Condition of the Road Report provides information about current efforts regarding each of them:

- A. **Route Identification**: A map identifying the corridor boundaries and the location of intrinsic qualities and different land uses within the corridor.
- B. Intrinsic Quality Identification: An assessment of the important intrinsic qualities of a byway and of their context.
- C. Intrinsic Quality Protection: A strategy for maintaining and enhancing the byway's intrinsic qualities. The level of protection for different parts of a byway can vary, with the highest level of protection afforded those parts which most reflect the intrinsic values.
- D. **Partnership Identification**: A schedule and listing of all agency, group, and individual responsibilities in the implementation of the corridor management plan, and a description of enforcement and review mechanisms, including a schedule for the continuing review of how well those responsibilities are being met.
- E. **Development Strategy**: A strategy describing how existing development might be enhanced and new development might

be accommodated while still preserving the intrinsic qualities of the corridor. This can be done through design review, and such land management techniques as zoning, easements, and economic incentives.

- F. **Public Participation Plan**: A plan to ensure ongoing public participation in the implementation of corridor management objectives.
- G. **Safety Assessment**: A general review of the road's safety and accident record to identify any correctable faults in highway design, maintenance, or operation.
- H. **Commerce Accommodation**: A plan to accommodate commerce while maintaining a safe and efficient level of highway service, including convenient user facilities.
- Visitor Experience Plan: A demonstration that intrusions on the visitor experience have been minimized to the extent feasible, and a plan for making improvements to enhance the experience.
- J. **Outdoor Advertising Compliance**: A demonstration of compliance with all existing local, State, and Federal laws on the control of outdoor advertising.
- K. **Signage Plan**: A plan that demonstrates how the State will insure and make the number and placement of signs more supportive of the visitor experience.
- L. **Marketing Plan**: A narrative describing how the byway will be positioned for marketing.
- M. **Roadway Modification**: A discussion of design standards relating to any proposed modification of the roadway. This discussion should include an evaluation of how the proposed changes may affect the intrinsic qualities of the byway corridor.
- N. Interpretation Plan: A description of plans to interpret the significant resources of the byway.

Corridor Management Plan Update

In December 2011, the Iowa Mississippi River Parkway Commission initiated a multi-year planning project to update the Corridor Management Plan (CMP) for the Iowa Great River Road. The project intends to aid the Commission in developing short, medium and long term goals, objectives and strategies for assuring that the Iowa Great River Road and its corridor of intrinsic resources provide the environment and experience that citizens and byway visitors seek and expect.

The opinions, findings, and conclusions expressed in this publication are those of the author and not necessarily those of the Iowa Department of Transportation or of the Federal Highway Administration.

The document was prepared with financial support provided by the Federal Highway Administration with a National Scenic Byways Program Grant as well as financial and in-kind assistance provided by the Iowa Mississippi River Parkway Commission.

lowa DOT project number: SB-IA-000S(497)-2T-00.



HISTORICAL PERSPECTIVE

For most Americans, a leisurely scenic drive is a classic way to relax. Yet as our nation continuously develops, there are fewer routes that offer escape. The national scenic and historic highway known as the Great River Road is one of the oldest, longest, and most unique scenic byways on the North American continent. It offers respite to millions each year for a day's drive or for an extended vacation.

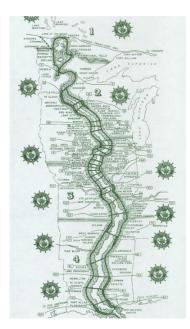


Figure 1 Historic Study for the Great River Road route



Iowa Great River Road CORRIDOR MANAGEMENT PLAN March 3, 2015 The continuous Great River Road route stretches more than 3,000 miles from near Canada to the Gulf of Mexico, picking up its first views of the Mighty Mississippi near its headwaters in Minnesota and criss-crossing the river through the 10 Mississippi River states. Travelers enjoying the scenery, history, and culture along the Great River Road can thank previous generations for their forethought in preserving and developing the river route for our enjoyment. The story of the continuing evolution of the Great River Road demonstrates what can be accomplished when state and federal officials work cooperatively with local communities to bring the best transportation, historical, and cultural facilities to the American people.

Franklin Roosevelt was president and automatic transmissions were the cutting edge of automotive technology when the Mississippi River Parkway Planning Commission was formed in 1938 to develop plans for what was to become the Great River Road. Secretary of Interior Harold Ickes had urged the governors of the 10 Mississippi River states to form the Commission after being convinced of the merit of a Mississippi River Parkway by a group of state planning officials. The planning officials had been developing the concept of a Mississippi River Road as an extension of an idea for a recreational river road that had been first put forward by the Missouri Planning Board in 1936.

The commission was to become instrumental not only in the early planning and development of the parkway, but in its construction, promotion, marketing, and development. Now known as the Mississippi River Parkway Commission and headquartered in Wisconsin, the Commission continues to promote, preserve, and enhance the resources of the Mississippi River Valley and to develop the highways and amenities of the Great River Road. Representatives of all 10 Mississippi River states serve on the Commission's Board of Directors. But the road from the Commission's beginnings in 1938 to the success of the Great River Road today has been a long one, full of starts and stops.

1939-1951: Feasibility Studies

As with so many government enterprises, the Great River Road began with a false start, followed by a feasibility study. The U.S. House of Representatives' Committee on Public Lands held hearings in 1939 and 1940 to discuss a bill that would have authorized a feasibility study of the Mississippi River Parkway concept. While popular, the Parkway idea was soon overshadowed by World War II.

It wasn't until 1949 that Congress approved funding for a feasibility study. The study, "Parkway for the Mississippi River," was completed by the Bureau of Public Roads (predecessor agency to the Federal Highway Administration) in 1951.

Study Conclusion: A Scenic Route, Not a Parkway

The study concluded that a parkway for the Mississippi River would benefit the nation as a whole. However, the report made an important distinction. Because it would be too expensive to build an entirely new parkway, the Bureau of Public Roads recommended instead that a scenic route would be designated. The scenic route would consist of existing riverside roads, with new construction limited to interconnecting the existing roads so that a continuous route could be developed. The existing roads would be upgraded to parkway quality. The modified approach would save a great deal of land acquisition and new construction costs. Another consideration was that some of the most scenic locations along the river had already been pre-empted by existing highways, railroads, towns, and cities.



Iowa Great River Road CORRIDOR MANAGEMENT PLAN March 3, 2015 The concept of a scenic route rather than a national parkway was adopted. As a result, the Great River Road is not owned by the National Park Service, as is the case with true national parkways such as the Blue Ridge and Natchez Trace Parkways. Instead, states have developed the Great River Road through a nationally coordinated program. The Bureau of Public Roads recommended "that the selected route shall be improved in a superior manner and that it should be dedicated to recreational purposes as well as to moving traffic." The needed construction and improvements "can be done with regular apportionments under the federal highway act or by the states on their own..."

1954-1970: Planning Studies and Initial Route Markings

With the Federal Highway Act of 1954, Congress responded to the recommendations of the Bureau of Public Roads by appropriating planning funds. The Bureau of Public Roads was authorized to work with each of the states to develop specific criteria for the "parkway," and to determine one specific route within each state for the "Mississippi River Parkway." By the late 1950s, the familiar green-and-white pilot's wheel marker began to spring up on various sections of the designated route. Planning continued through the 1960s.



Figure 2 Early Iowa Great River Road route guide signs



Iowa Great River Road CORRIDOR MANAGEMENT PLAN March 3, 2015

1974-1983: Development Begins

With the completion of all the planning reports in early 1970, actual development of the Great River Road was ready to begin. Although a number of states had put up Great River Road highway signs and used available state funds for scenic bluff protection and road improvements, full-scale development funds had not been readily available. Legislation to fund the development of the Great River Road was included for the first time as part of the Federal Aid Highway Act of 1973. From 1973 to 1982, Congress authorized a total of \$314 million in funds earmarked for the Great River Road. Most (\$251 million) of those funds were allocated directly to the states.

1976: Federal Guidelines Issued

With funds available, development could begin in earnest. In 1976, the Federal Highway Administration issued program guidelines setting criteria for the Great River Road. The states then set up their own individual process procedures for selecting the route of the Great River Road within their state boundaries.

"The Great River Road should be located within designated segments to take advantage of scenic views and provide the traveler with the opportunity to enjoy the unique features of the Mississippi River and its recreational opportunities," the guidelines said. The criteria also specified that the Great River Road should provide for a variety of experiences or themes including history, geology, and culture, and that the road should provide convenient access to larger population centers. Protection of the Mississippi River corridor was required by "appropriate route selection, effective control and development, and scenic easement acquisition."

State and Federal Routes

While the national Great River Road criss-crosses the river in each state, the states have designated alternative routes that provide Great River Road routes on both sides of the river from the headwaters to the Gulf. The national or federal Great River Road route consists of sections that conform to the federal guidelines and were eligible for the Great River Road funds that were available in the 1970s and early 1980s. The statedesignated alternative routes include sections with significant scenic, historic, and recreational interest. The Mississippi River Parkway Commission makes no distinction between the federal and state routes in its promotional efforts. However, some states do use highway signs that distinguish between a national and state route.

1990s: National Scenic Byways Program

State-designated scenic byways are now eligible to receive federal grants under the federal National Scenic Byways Program, which was first authorized in 1993 federal highway legislation and reauthorized in the 1998 highway bill. The Great River Road in six states has received National Scenic Byway designation. National Scenic Byways Program grant funds are available to designated National Scenic Byways for certain types of byway-related projects.



DEMOGRAPHIC DATA

The 10 counties of the Iowa Great River Road corridor are home to nearly 500,000 Iowans, just under 20% of the state's population. The following three pages present tables with data from the most recent census in 2010. The tables reveal important information about population change, sex/race/age characteristics of residents, educational attainment rates, and business and manufacturing productivity. Individual numbers for each county are provided, as well as a column with the total or average figures for the 10 county region and a column with the figures for the entire State of Iowa.



Iowa Great River Road Census Data

| | Allamakee County | Clayton County | Dubuque County | Jackson County | Clinton County | Scott County | Muscatine County | Louisa County | Des Moines County | Lee County | IA GRR Total/Average <i>Italics</i> Indicate Average | State of lowa |
|---|---------------------|-------------------|-------------------|-------------------|-------------------|-----------------|---------------------|------------------|-------------------------|---------------|--|---------------|
| Population, 2013 estimate | 14,169 | 17,773 | 95,697 | 19,587 | 48,420 | 170,385 | 42,836 | 11,282 | 40,480 | 35,682 | 496,311 | 3,092,341 |
| Population, 2010 (April 1) estimates base | 14,330 | 18,129 | 93,653 | 19,848 | 49,116 | 165,224 | 42,745 | 11,387 | 40,325 | 35,862 | 490,619 | 3,046,869 |
| Population, percent change - April 1, 2010 to July 1, 2013 | -1.10% | -2.00% | 2.20% | -1.30% | -1.40% | 3.10% | 0.20% | -0.90% | 0.40% | -0.50% | -0.13% | 1.50% |
| Population, 2010 | 14,330 | 18,129 | 93,653 | 19,848 | 49,116 | 165,224 | 42,745 | 11,387 | 40,325 | 35,862 | 490,619 | 3,046,355 |
| Persons under 5 years, percent, 2013 | 6.10% | 5.60% | 6.10% | 5.50% | 6.10% | 6.60% | 6.70% | 5.30% | 6.10% | 5.90% | 6.00% | 6.30% |
| Persons under 18 years, percent, 2013 | 22.30% | 22.20% | 23.10% | 22.60% | 23.00% | 24.20% | 25.50% | 23.90% | 23.10% | 21.50% | 23.14% | 23.40% |
| Persons 65 years and over, percent, 2013 | 20.60% | 20.50% | 15.90% | 19.40% | 17.80% | 14.00% | 14.80% | 16.00% | 18.40% | 18.20% | 17.56% | 15.60% |
| Female persons, percent, 2013 | 48.90% | 49.90% | 50.60% | 50.20% | 50.90% | 51.00% | 50.30% | 48.90% | 51.00% | 49.50% | 50.12% | 50.40% |
| | | | | | | | | | | | | |
| White alone, percent, 2013 (a) | 96.10% | 98.00% | 94.10% | 97.20% | 94.20% | 87.10% | 95.00% | 95.50% | 90.80% | 94.00% | 94.20% | 92.50% |
| Black or African American alone, percent, 2013 (a) | 1.50% | 0.70% | 2.80% | 0.60% | 3.10% | 7.40% | 2.10% | 0.90% | 5.70% | 3.20% | 2.80% | 3.30% |
| American Indian and Alaska Native alone, percent, 2013 (a) | 0.60% | 0.10% | 0.30% | 0.20% | 0.30% | 0.40% | 0.60% | 0.50% | 0.30% | 0.30% | 0.36% | 0.50% |
| Asian alone, percent, 2013 (a) | 0.50% | 0.30% | 1.20% | 0.40% | 0.60% | 2.40% | 1.10% | 2.00% | 0.80% | 0.60% | 0.99% | 2.00% |
| Native Hawaiian and Other Pacific Islander alone, percent, 2013 (a) | 0.30% | 0.10% | 0.30% | 0.60% | Z | 0.10% | Z | 0.10% | 0.10% | Z | 0.23% | 0.10% |
| Two or More Races, percent, 2013 | 1.00% | 0.80% | 1.30% | 1.00% | 1.70% | 2.70% | 1.30% | 1.10% | 2.30% | 1.90% | 1.51% | 1.60% |
| Hispanic or Latino, percent, 2013 (b) | 5.80% | 1.90% | 2.10% | 1.30% | 2.90% | 6.20% | 16.80% | 16.20% | 2.90% | 3.40% | 5.95% | 5.50% |
| White alone, not Hispanic or Latino, percent, 2013 | 91.50% | 96.20% | 92.30% | 96.00% | 91.70% | 81.80% | 79.20% | 80.10% | 88.50% | 90.90% | 88.82% | 87.60% |
| | | | | | | | | | | | | |
| Living in same house 1 year & over, percent, 2009-2013 | 87.30% | 87.60% | 86.40% | 88.90% | 87.70% | 86.30% | 88.10% | 90.30% | 86.90% | 89.20% | 87.87% | 84.80% |
| Foreign born persons, percent, 2009-2013 | 4.30% | 1.40% | 1.90% | 0.80% | 1.50% | 3.40% | 6.00% | 8.10% | 1.50% | 2.00% | 3.09% | 4.50% |
| Language other than English spoken at home, pct age 5+, 2009-2013 | 8.00% | 3.40% | 3.10% | 2.30% | 2.30% | 5.60% | 14.40% | 15.00% | 2.60% | 2.70% | 5.94% | 7.20% |
| High school graduate or higher, percent of persons age 25+, 2009-2013 | 89.00% | 91.60% | 91.40% | 89.20% | 90.00% | 92.30% | 84.60% | 83.30% | 91.10% | 90.00% | 89.25% | 91.00% |
| Bachelor's degree or higher, percent of persons age 25+, 2009-2013 | 14.90% | 15.50% | 27.10% | 14.50% | 17.70% | 31.60% | 16.20% | 13.50% | 18.90% | 15.80% | 18.57% | 25.70% |
| Veterans, 2009-2013 | 1,282 | 1,575 | 7,057 | 1,788 | 4,259 | 12,299 | 2,866 | 815 | 3,575 | 3,552 | 39,068 | 226,175 |
| Mean travel time to work (minutes), workers age 16+, 2009-2013 | 23.6 | 21.4 | 17.3 | 23.2 | 19.2 | 18 | 18 | 23 | 15.9 | 17.9 | 19.75 | 18.8 |

| | Allamakee County | Clayton County | Dubuque County | Jackson County | Clinton County | Scott County | Muscatine County | Louisa County | Des Moines County | Lee County | IA GRR Total/Average <i>Italics</i> Indicate Average | State of Iowa |
|---|---------------------|-------------------|-------------------|-------------------|-------------------|-----------------|---------------------|------------------|-------------------------|---------------|--|---------------|
| Housing units, 2013 | 7,592 | 8,993 | 39,988 | 9,412 | 21,706 | 72,652 | 17,833 | 4,984 | 18,401 | 16,161 | 217,722 | 1,349,617 |
| Homeownership rate, 2009-2013 | 79.50% | 78.20% | 73.00% | 76.20% | 74.40% | 69.00% | 74.90% | 78.60% | 73.10% | 73.90% | 75.08% | 72.20% |
| Housing units in multi-unit structures, percent, 2009-2013 | 9.30% | 11.20% | 22.00% | 11.30% | 16.80% | 24.80% | 15.40% | 7.30% | 16.20% | 13.50% | 14.78% | 18.40% |
| Median value of owner-occupied housing units, 2009-2013 | \$114,400 | \$102,400 | \$145,900 | \$110,000 | \$110,300 | \$143,600 | \$124,400 | \$95,400 | \$93,900 | \$83,100 | \$112,340 | \$124,300 |
| Households, 2009-2013 | 5,862 | 7,707 | 37,366 | 8,479 | 20,008 | 67,049 | 16,410 | 4,381 | 16,993 | 14,241 | 198,496 | 1,226,547 |
| Persons per household, 2009-2013 | 2.36 | 2.29 | 2.41 | 2.3 | 2.4 | 2.44 | 2.58 | 2.56 | 2.33 | 2.44 | 2.411 | 2.42 |
| Per capita money income in past 12 months (2013 dollars), 2009-2013 | \$24,926 | \$25,074 | \$26,254 | \$24,493 | \$25,966 | \$28,948 | \$25,038 | \$24,272 | \$24,408 | \$22,649 | \$25,203 | \$27,027 |
| Median household income, 2009-2013 | \$48,831 | \$47,494 | \$51,475 | \$46,467 | \$49,559 | \$52,735 | \$51,425 | \$50,583 | \$42,451 | \$42,469 | \$48,349 | \$51,843 |
| Persons below poverty level, percent, 2009- 2013 | 12.60% | 12.50% | 10.90% | 10.50% | 14.00% | 13.10% | 14.40% | 12.20% | 13.80% | 15.10% | 12.91% | 12.40% |
| Private nonfarm establishments, 2012 | 412 | 538 | 2,763 | 537 | 1,169 | 4,432 | 941 | 219 | 1,112 | 935 | 13,058.00 | 80,649 |
| Private nonfarm employment, 2012 | 4,223 | 5,154 | 52,953 | 4,888 | 26,726 | 80,093 | 19,532 | 2,849 | 19,228 | 13,191 | 228,837 | 1,293,694 |
| Private nonfarm employment, percent change, 2011-2012 | -1.00% | 5.70% | 3.60% | 4.40% | 5.10% | -0.20% | 5.20% | 1.50% | -1.50% | 4.70% | 2.75% | 2.40% |
| Nonemployer establishments, 2012 | 1,161 | 1,378 | 6,139 | 1,539 | 2,710 | 9,846 | 2,080 | 667 | 2,378 | 1,959 | 29,857 | 203,701 |
| | | | | | 1 | | | | | | | |
| Total number of firms, 2007 | 1,648 | 1,725 | 8,102 | 2,345 | 3,491 | 14,132 | 3,523 | 941 | 3,407 | 2,661 | 41,975 | 259,931 |
| Black-owned firms, percent, 2007 | F | F | 1.10% | F | F | S | 0.80% | F | 0.90% | F | 0.93% | 0.80% |
| American Indian- and Alaska Native-owned firms, percent, 2007 | F | F | F | F | F | 0.30% | S | F | F | F | 0.30% | 0.20% |
| Asian-owned firms, percent, 2007 | F | F | 0.70% | F | 0.90% | S | F | F | F | 2.30% | 1.30% | 1.10% |
| Native Hawaiian and Other Pacific Islander- owned firms, percent, 2007 | F | F | F | F | F | F | F | F | F | S | | 0.10% |
| Hispanic-owned firms, percent, 2007 | F | F | F | F | F | 1.30% | 3.30% | S | F | F | 2.30% | 0.90% |
| Women-owned firms, percent, 2007 | 22.80% | S | 21.70% | 21.30% | S | 27.00% | 32.10% | S | 26.00% | 27.80% | 25.53% | 25.50% |
| | | | | | | | | | | | | |
| Manufacturers' shipments, 2007 (\$1000) | D | 206,396 | 4,711,245 | 247,956 | 3,914,945 | 5,745,095 | D | D | D | D | 14,825,637 | 97,592,051 |
| Merchant wholesaler sales, 2007 (\$1000) | 154,490 | 564,637 | 1,847,726 | 109,127 | 190,114 | D | 377,484 | D | D | 396,254 | 3,639,832 | 41,068,338 |
| Retail sales, 2007 (\$1000) | 128,662 | 163,572 | 1,433,461 | 209,951 | 635,654 | 2,852,978 | 448,581 | 56,465 | 616,900 | 420,758 | 6,966,982 | 39,234,649 |
| Retail sales per capita, 2007 | \$8,922 | \$9,249 | \$15,538 | \$10,547 | \$12,950 | \$17,574 | \$10,566 | \$4,798 | \$15,182 | \$11,745 | \$11,707 | \$13,172 |
| Accommodation and food services sales, 2007 (\$1000) | 8,456 | 53,722 | 145,685 | 14,490 | 54,058 | 423,931 | 44,245 | 4,530 | 68,773 | 36,970 | 854,860 | 4,737,719 |
| Building permits, 2013 | 51 | 27 | 339 | 35 | 82 | 387 | 97 | 7 | 39 | 8 | 1,072 | 10,877 |

| | Allamakee County | Clayton County | Dubuque County | Jackson County | Clinton County | Scott County | Muscatine County | Louisa County | Des Moines County | Lee County | IA GRR Total/Average <i>Italics</i> Indicate Average | State of lowa |
|---------------------------------|---------------------|-------------------|-------------------|-------------------|-------------------|-----------------|---------------------|------------------|-------------------------|---------------|--|---------------|
| | | | | | | | | | | | | |
| Land area in square miles, 2010 | 639.08 | 778.54 | 608.31 | 636.04 | 694.92 | 458.09 | 437.47 | 401.77 | 416.12 | 517.52 | 5,587.86 | 55,857.13 |
| Persons per square mile, 2010 | 22.4 | 23.3 | 154 | 31.2 | 70.7 | 360.7 | 97.7 | 28.3 | 96.9 | 69.3 | 95.45 | 54.5 |

(a) Includes persons reporting only one race.

(b) Hispanics may be of any race, so also are included in applicable race categories.

FN: Footnote on this item for this area in place of data

NA: Not available

D: Suppressed to avoid disclosure of confidential information

X: Not applicable

S: Suppressed; does not meet publication standards

Z: Value greater than zero but less than half unit of measure shown

F: Fewer than 100 firms

Source: US Census Bureau State & County QuickFacts

1. IOWA GREAT RIVER ROAD ROUTE

A map identifying the corridor boundaries and the location of intrinsic qualities and different land uses within the corridor. Include a narrative description of the route with segment by segment descriptions.

The designated route for the Iowa Great River Road is first-rate and offers visitors an experience of a lifetime. The route winds through diverse landscapes, rural and urban communities, and intimately follows the Mississippi River wherever feasible.

Description of Official Route

As part of the process of updating the Iowa Great River Road Corridor Management Plan, the designated route has been driven multiple times and evaluated. Several situations warranted reconsideration of the official designation, and a table of recommended revisions to the route is featured below.

A summary of the recommended extensions and realignments:

- Fourteen extensions in nine counties of the Iowa Great River Road are recommended on existing state or US routes and bridges to bring the designation of the Iowa Great River Road to the eastern state border (Mississippi River). These extensions will:
 - Provide the figurative if not actual connection to the Mississippi River which many stakeholders have requested.
 - Makes the connections with the Illinois and Wisconsin GRR as the Iowa Great River Road does with the Minnesota and Missouri GRR.
 - Provide distinct clarity in the routing and wayshowing for lowa Great River Road travelers from Illinois and Wisconsin who are seeking to travel on the Iowa Great River Road. In other words, the Iowa Great River Road begins for them when they immediately arrive in Iowa and cross the Mississippi River and not some distance in at what might be a relatively complicated urban street intersection.
 - Utilize all Mississippi River bridge crossings except for the crossing to the Rock Island Arsenal.

• Four recommendations for realignment address a local infrastructure condition (the closed bridge in Dankward Park in Burlington) to several situations which may afford improved access to and through river towns.

| Allamakee C | County | 1999 - 1999 - 1999 - 1999 - 1999 - 1999 - 1999 - 1999 - 1999 - 1999 - 1999 - 1999 - 1999 - 1999 - 1999 - 1999 - | |
|---------------|-----------|---|---|
| Extensions: | ID Code | Map Page | Description |
| | AL-01 | AL 5 of 16 | In Lansing, extend route from IA 26 (IA GRR) east to state border via IA 9. |
| Realignments: | | | |
| No Realignm | ents Reco | mmended | |

| Clayton Cour | nty | | |
|---------------|---------|-------------|---|
| Extensions: | ID Code | Map Page | Description |
| | CY-01 | CY 2 of 19 | In Marquette, extend route from IA 76 (IA GRR) east to state border via US 18 and connecting ramps. |
| Realignments: | ID Code | Map Page | Description |
| | CY-01 | CY 11 of 19 | In Guttenberg, realign IA GRR route from the intersection of Broadway Street and N 3rd Street (IA GRR) to travel east on Broadway Street to its intersection with River Park Drive then south on River Park Drive to its intersection with Hayden Street (IA GRR). This realignment would provided travelers with extended visibility of the Mississippi River. |
| | CY-02 | CY 18 of 19 | In the vicinity of North Buena Vista, realign the route to continue on Great River Road (C9Y) and not use Snake Street and Walnut Street. |
| | CY-03 | CY 12 of 19 | In Guttenberg, realign IA GRR route from the intersection of River Park Drive and Schiller Street (IA GRR) to travel south on River Park Drive to its intersection with Koemer Street then west on Koerner Street to its intersection with US 52 (IA GRR). This realignment would provided travelers with extended visibility of the Mississippi River and direct access to the Guttenberg Municipal MarinaA project funded in part by a NSBP grant. |

| Dubuque Co | ID Code | Map Page | Description |
|---------------|-----------|-------------|--|
| | DU-01 | DU 11 and | In Dubuque, extend route from intersections of US 61 with East 9th Street and |
| | | 12 of 17 | East 11th Street (IA GRR) northeast to state border via US 61. |
| | DU-02 | DU 11 of 17 | In Dubuque, extend route from US 61, US 52, AND US 151 (IA GRR) east to state border via US 20 and its connecting streets. |
| Realignments: | | | |
| No Realignm | ents Reco | mmended | |



| Extensions: | ID Code | Map Page | Description |
|-------------|---------|--------------|---|
| | JA-01 | JA 17 and 18 | In and near Sabula, extend route from intersection of US 52 and IA 64 (IA |
| | | of 19 | GRR) east and north to state border via US 52 and IA 64. |

| Clinton Cour | nty | | |
|---------------|---------|-------------|---|
| Extensions: | ID Code | Map Page | Description |
| | CL-01 | CL 6 of 13 | In Clinton, extend route from intersection of US 67 and IA 136 (IA GRR) east to state border via IA 136. |
| | CL-02 | CL 7 of 13 | In Clinton, extend route from intersection of US 67 and US 30 (IA GRR) east to state border via US 30. |
| Realignments: | ID Code | Map Page | Description |
| | CL-01 | CL 10 of 13 | In Comanche, realign IA GRR route existing now on US 67 to Washington Boulevard. |

| Extensions: | ID Code | Map Page | Description |
|-------------|---------|-------------|---|
| | SC-01 | SC 6 of 21 | In Le Claire, extend route from interchange of US 67 and I-80 (IA GRR) south |
| | | | to state border via I-80 and associated exit and entrance ramps. |
| | SC-02 | SC 11 of 21 | In Bettendorf, extend route from interchange of US 67 (Grant and State |
| | | | Streets) and I-74 (IA GRR) south to state border via I-74 and associated exit |
| | | | and entrance ramps. |
| | SC-03 | SC 14 of 21 | In Davenport, extend route from intersections of US 67 and US 61 Bus |
| | | | (Western Avenue and West River Drive) (IA GRR) and the intersection of |
| | | | Brown Street and West River Drive (IA GRR) south to state border via US 67 |
| | | | (Centennial Bridge) and associated exit and entrance ramps. |
| | SC-04 | SC 13 of 21 | In Davenport, extend route from intersection of US 67 and Iowa Street, then |
| | | | north on Iowa Street to the intersection of Iowa Street and E. 2nd Street. Then |
| | | | east on E. 2nd Street to the Arsenal Bridge continuing south across Arsenal |
| | | | Bridge to state border. |

| Extensions: | ID Code | Map Page | Description |
|-------------|---------|------------|--|
| | MU-01 | MU 9 of 12 | In Muscatine, extend route from Intersection of IA 92 and IA 30 (IA GRR) |
| | | | southeast to state border via IA 90. |

| Louisa County |
|-----------------------------|
| Extensions: |
| No Extensions Recommended |
| Realignments: |
| No Realignments Recommended |



| Extensions: | ID Code | Map Page | Description | | | | | | | |
|---------------|---------|-------------|--|--|--|--|--|--|--|--|
| | DM-01 | DM 10 of 15 | In Burlington, extend route from North Main Street and X99 (IA GRR) east to state border via US 34. | | | | | | | |
| Realignments: | ID Code | Map Page | Description | | | | | | | |
| | DM-01 | DM 11 of 15 | To address the long term closure of the South Main Street bridge in Dankward Memorial Park, a realignment is recommended from the intersection of Madison Avenue and South Main Drive (IA GRR) north along Madison Avenue to the intersection of Madison Avenue and Harrison Avenue, then east on Harrison Avenue to the intersection of Harrison Avenue and South Main Street where the proposed realignment would join the existing designated route of the IA GRR. When the South Main Street bridge in the Park is reopened to vehicle traffic, designating the Park route can be considered. | | | | | | | |

| Extensions: | ID Code | Map Page | Description | | | | | |
|---------------|---------------------------------------|-------------|---|--|--|--|--|--|
| | · · · · · · · · · · · · · · · · · · · | | In Fort Madison, extend route from US 61 (IA GRR) southeast to state border | | | | | |
| | LE-01 | LE 4 of 18 | via IA 2 | | | | | |
| | | | In Keokuk, extend route from intersection of N 4th Street and Main Street (IA | | | | | |
| | LE-02 | LE 16 of 18 | GRR) southeast to state border via US 136 | | | | | |
| Realignments: | | | | | | | | |

A detailed description of the Iowa Great River Road route is provided below. This description incorporates all recommended extensions and realignments and is written from north to south.

Allamakee County (36.3 miles)

At the border of Allamakee County and Minnesota, begin south on IA 26 for 11.2 miles to the intersection of IA 26 and IA 82 in Lansing. At this intersection, turn left onto IA 82 to connect to the Iowa-Wisconsin border on the Mississippi River for 0.2 miles, or continue south onto IA 9 for 0.2 miles to remain on the Iowa Great River Road to the intersection with Main Street in Lansing. At the intersection of IA 9 and Main Street, turn left or east onto Main Street. Continue east 0.2 miles on Main Street to the intersection with South Front Street. Turn right or south on South Front Street for 0.8 miles to the intersection with X52. Continue on X52 for 12.3 miles to the intersection with Winfield Road. Turn left on Winfield Road for 0.4 miles to the intersection with North 1st Street in Harper's Ferry. Veer right on North 1st Street for 0.7 miles to the intersection with Chestnut Street. Turn right on Chestnut Street 0.3 miles to the intersection with X52. Turn left on X52 for 6.3 miles to the intersection with IA 76. Continue south on IA 76 for 4.0 miles to the border of Allamakee and Clayton counties.



Clayton County (42.7 miles)

At the border of Clayton and Allamakee counties, continue south on IA 76 for 2.6 miles to the intersection of IA 76 and US 18 in Marquette. At this intersection, turn right on ramp to US 18 for 0.5 miles to continue to the Iowa-Wisconsin border on the Mississippi River, or continue south on IA 76 for 1.9 miles to the intersection of IA 76 and 7th Street in McGregor. At this intersection, turn left on 7th Street for 0.1 miles to the intersection with Walton Street. Turn right on Walton Street which becomes X56/Great River Road for 17.5 miles to Kosciuysko Street in Guttenberg. On Koscuiysko Street continue 0.2 miles to 3rd Street. Turn right on 3rd Street and continue 0.2 miles to Broadway Street. Turn left on Broadway for 0.1 miles to River Park Drive. Turn right or south on River Park Drive for 1.4 miles to the intersection of River Park Drive and Koerner Street. Turn right on Koerner for 0.3 miles to the intersection with US 52. At this intersection, turn left onto US 52, Continue south on US 52 for 5.4 miles to the intersection of US 52 and C9Y/Great River Road. At this intersection, turn left onto C9Y/Great River Road. Continue east and south on C9Y/Great River Road for 12.5 miles to the border of Clayton and Dubuque counties.

Dubuque County (37.2 miles)

At the border of Dubuque and Clayton counties, continue east and south on C9Y/North Buena Vista Road and as it turns into Balltown Road for 8.8 miles to the intersection of C9Y/Balltown Road and Circle Ridge Road in Sherrill. Turn left on Circle Ridge Road for 4.8 miles to the intersection with Mud Lake Road. Continue straight on Mud Lake Road for 2.2 miles to the intersection with Sherrill Road. At this intersection, continue straight onto Sherrill Road. Continue south on Sherrill Road for 0.2 miles in Sageville to the intersection of Sherrill Road and US 52/IA 3. Turn left onto US 52/IA 3 and continue south on US 52/Central Avenue for 6.4 miles to the intersection of US 52/Central Avenue and E 9th Street in Dubuque. The indicated mileage for this segment includes the north-bound portions of East 11th Street, White Street, and off ramps for US 52. At the intersection of US 52/Central Avenue and E 9th Street, turn left on E 9th Street and continue east on E 9th Street for 0.2 miles to the on-ramp for US 61 South. Continue east to the on-ramp of US 61 North and US 151 and US 61 to connect to the Iowa-Wisconsin border on the Mississippi River for 2.5 miles.



The indicated mileage for this segment includes ramps for north-bound travel. To travel the Iowa Great River Road south, turn right onto the onramp for US 61 South and merge onto US 61 South for 0.6 miles. To connect to the Iowa-Illinois border on the Mississippi River via US 20 in Dubuque, turn left off of US 61 South onto IA 946 and then turn left onto US 20/Dodge Street for 0.7 miles. To travel the Iowa Great River Road south, continue on US 61 for 2.7 miles to the intersection of US 61 and US 52. At this intersection, turn left onto US 52. Continue south on US 52 for 8.1 miles to the border of Dubuque and Jackson counties.

Jackson County (39.1 miles)

At the border of Jackson and Dubuque counties, continue south on US 52 through Saint Donatus and Bellevue for 32.4 miles to the intersection of US 52 and US 67 west of Sabula. To connect with the Iowa-Illinois border on the Mississippi River, turn left at this intersection onto US 52/Sycamore Street, and then turn left at the intersection with US 52/Broad Street in Sabula for 3.8 miles. To travel the Iowa Great River Road south, turn right onto US 67 at the intersection of US 52 and US 67 west of Sabula for 2.9 miles to the border of Jackson and Clinton counties.

Clinton County (30.7 miles)

At the border of Clinton and Jackson counties, continue south on US 67 for 12.5 miles to the intersection of US 67 and IA 136 in Clinton. To connect to the Iowa-Illinois border on the Mississippi River, turn left at this intersection onto IA 136 for 0.5 miles. To travel the Iowa Great River Road south, continue straight on US 67 for 2.5 miles to the intersection of US 67 and US 30 in Clinton. To connect to the Iowa-Illinois border on the Mississippi River, turn left at this intersection onto US 30 for 0.4 miles. To travel the lowa Great River Road south, turn left at this intersection onto US 30. Continue south on US 30/Camanche Ave/Lincoln Highway for 5.0 miles to the intersection of US 30/Lincoln Highway and US 67. At this intersection, turn left onto US 67. Continue south on US 67 for 1.3 miles to the intersection of US 67 and Bus US 67/S Washington Blvd. At this intersection, continue straight onto Bus US 67/S Washington Blvd through Camanche for 2.6 miles to the intersection of Bus US 67/S Washington Blvd and US 67. At this intersection, turn left onto US 67. Continue south on US 67 for 5.9 miles to the border of Clinton and Scott counties.



Scott County (42.0 miles)

At the border of Scott and Clinton counties, continue south on US 67 for 11.2 miles to the intersection of US 67 and I-80 south of Le Claire. To connect to the Iowa-Illinois border on the Mississippi River, turn right onto the on-ramp for I-80 for 1.2 miles (includes return off-ramp). To travel the Iowa Great River Road south, continue straight on US 67 for 9.9 miles (includes one-way north- and south-bound streets) through Riverdale to the intersection of US 67 and I-74 in Bettendorf. To connect to the Iowa-Illinois border on the Mississippi River, turn right onto the on-ramp for I-74 for 1.0 mile. To travel the Iowa Great River Road south, continue straight on US 67 for 4.5 miles to the intersection of US 67 and Bus US 61 in Davenport. To connect to the Iowa-Illinois border on the Mississippi River, turn right at US 67/NW Loop, then turn left on US 67/W 2nd Street, then left onto US 67 for 0.8 miles (includes return route mileage). To travel the Iowa Great River Road south, continue straight onto Bus US 61/West River Drive for 3.9 miles to the intersection of Bus US 61 and IA 22. At this intersection, turn left onto IA 22 and continue south on IA 22 for 9.5 miles through Buffalo to the border of Scott and Muscatine counties.

Muscatine County (22.6 miles)

At the border of Muscatine and Scott counties, continue south on IA 22 for 13.6 miles to the intersection of IA 22 and Bus US 61/IA 38 in Muscatine. At this intersection, turn left onto Bus US 61/IA 38 for 0.7 miles to the intersection of Bus US 61/IA 38 and IA 92 in Muscatine. To connect to the Iowa-Illinois border on the Mississippi River, turn left onto IA 92 at this intersection for 0.3 miles. To travel the Iowa Great River Road south, continue straight on Bus US 61/IA 38 for 2.1 miles to the intersection of Bus US 61/IA 38 and X61. At this intersection, turn left onto X61. Continue south on X61 for 5.9 miles to the border of Muscatine and Louisa counties.



Iowa Great River Road CORRIDOR MANAGEMENT PLAN March 3, 2015

Louisa County (22.0 miles)

At the border of Louisa and Muscatine counties, continue south on X61 for 15.4 miles to the intersection of X61 and X 99. At this intersection, turn left onto X 99. Continue south on X 99 for 6.6 miles to the border of Louisa and Des Moines counties.

Des Moines County (30.5 miles)

At the border of Des Moines and Louisa counties, continue south on X99 for 19.7 miles to the intersection of X99/North Main Street and US 34 in Burlington. To connect to the Iowa-Illinois border on the Mississippi River at this intersection, turn left onto Columbia Street and then left onto North Front Street to access the on-ramp for US 34 for 0.7 miles. To travel the Iowa Great River Road south, continue straight on X99/North Main Street for 1.7 miles to the intersection of 99/South Main Street and Harrison Avenue. At this intersection, turn right onto Harrison Avenue for 0.5 miles to the intersection of Harrison Avenue and Madison Avenue. Turn left onto Madison Avenue which turns into X62 for 5.0 miles to the intersection of X62/Summer Street/and US 61. At this intersection, turn left onto US 61 and continue south on US 61 for 2.9 miles to the border of Des Moines and Lee counties.

Lee County (38.4 miles)

At the border of Lee and Des Moines counties, continue south on US 61 for 5.8 miles to the intersection of US 61 and Bus US 61/354th Avenue. Take US 61 Exit 27 to access the intersection. At this intersection, turn left onto Bus US 61/354th Avenue. Continue south on Bus US 61/354th Avenue for 4.0 miles to the intersection of Bus US 61/354th Avenue and Avenue H in Fort Madison. To connect to the Iowa-Illinois border on the Mississippi River, turn left onto IA 9 at this intersection for 0.3 miles. To travel the Iowa Great River Road south, turn slight right onto Avenue H at this intersection and continue west on Avenue H for 1.7 miles to the intersection of Avenue H and 20th Street. At this intersection, turn left onto 20th Street. Continue south on 20th Street for 0.4 miles (includes distance for north-bound 18th Street) to the intersection of 20th Street and IA 2/Avenue L. At this intersection, turn right onto Avenue L and continue west on IA 2/Avenue L for 3.6 miles to the intersection of IA 2 and US 61. At this intersection, turn left onto the on-ramp for US 61. Continue south on US 61 for 6.9 miles to the intersection of US 61 and X21/Mississippi River Road. At this intersection, turn left onto X21/Mississippi River Road and continue south on X21/Mississippi River Road for 1.2 miles to the intersection of X21/Mississippi River Road and Pine Street in Montrose. At this intersection, turn slight left onto Pine Street. Continue east on Pine Street for 0.1 miles to



the intersection of Pine Street and Water Street. At this intersection, turn slight right onto Water Street and continue south on Water Street for 0.1 miles to the intersection of Water Street and Elm Street. At this intersection, turn left onto Elm Street and continue for 0.1 miles to the intersection of Elm Street and Tesson Street. At the intersection of Elm Street and Tesson Street, turn right on Tesson Street for 0.1 miles to the intersection of Tesson Street and Cherry Street. Turn left onto Cherry Street for 0.1 miles to River Road. Follow River Road which becomes X28/Mississippi River Road for 7.4 miles to the city limits of Keokuk. Continue south on River Road in Keokuk for 2.0 miles to the intersection with Rand Park Terrace. Turn right on Rand Park Terrace for 0.1 miles to the intersection of Rand Park Terrace and Grand Avenue. Turn left on Grand Avenue for 0.8 miles to the intersection with Orleans Avenue. Turn left on Orleans Avenue for 0.1 miles to the intersection of Orleans Avenue and 4th Street North. Turn right on 4th Street North for 0.5 miles to the intersection of 4th Street North and US 136/Main Street. To connect to the Iowa-Illinois border on the Mississippi River, turn left onto US 136 at this intersection for 0.5 miles. To travel the Iowa Great River Road south, turn right onto US 136/Main Street at this intersection. Continue northwest on US 136/Main Street for 0.2 miles to the intersection of US 136/Main Street and US 136/7th Street South. At this intersection, turn left onto US 136/7th Street South for 2.4 miles to the intersection of US 136/7th Street South and US 61. Continue south on US 61 for 0.5 miles to the border of Lee County and Missouri.

| | | | | | Redu | ctions | Additio | ns due | | | | | |
|-------------|--------|-----------------------------|----------------|---------------------|-----------------|--------|-----------------------------------|----------------|-----------------|----------------|---------------------------------|----------------|---------------------|
| | | Current Designated Route | | | Realignments | | to Recommended Realignments | | Borders | | 3 | | |
| | | | | | | | | | | | Recommended Designated Route | | |
| | | | | | | | | | | | | | |
| | County | Segments per | Mileage per | Percent of Total | Segments per | | Segments per | Mileage per | Segments per | Mileage per | Segments per | Mileage per | Percent of Total |
| County Name | No. | County | County | Length | County | County | County | County | County | County | County | County | Length |
| Allamakee | 3 | 130 | 36.1 | 11.0% | 0 | | 0 | | 2 | 0.2 | 132 | 36.3 | 10.6% |
| Clayton | 22 | 155 | 42.4 | 12.9% | 10 | 1.4 | 13 | 1.3 | 10 | 0.5 | 168 | 42.7 | 12.5% |
| Clinton | 23 | 172 | 29.7 | 9.0% | 18 | 2.5 | 12 | 2.6 | 4 | 0.9 | 170 | 30.7 | 9.0% |
| Des Moines | 29 | 126 | 30.1 | 9.1% | 5 | 1.5 | 6 | 1.2 | 9 | 0.6 | 136 | 30.5 | 8.9% |
| Dubuque | 31 | 195 | 33.9 | 10.3% | 0 | | 0 | | 42 | 3.3 | 237 | 37.2 | 10.9% |
| Jackson | 49 | 170 | 35.3 | 10.8% | 0 | | 0 | | 12 | 3.8 | 182 | 39.1 | 11.4% |
| Lee | 56 | 287 | 37.7 | 11.5% | 0 | | 0 | | 8 | 0.7 | 295 | 38.4 | 11.3% |
| Louisa | 58 | 49 | 22.0 | 6.7% | 0 | | 0 | | 0 | | 49 | 22.0 | 6.5% |
| Muscatine | 70 | 95 | 22.2 | 6.8% | 0 | | 0 | | 4 | 0.3 | 99 | 22.6 | |
| Scott | 82 | 265 | 39.1 | 11.9% | 0 | | 0 | | 26 | 2.9 | 291 | 42.0 | 12.3% |
| TOTALS | | 1644 | 328.6 | 100.0% | 33 | 5.4 | 31 | 5.1 | 117 | 13.1 | 1759 | 341.4 | 100.0% |



Iowa Great River Road CORRIDOR MANAGEMENT PLAN March 3, 2015 Figure 3 Route mileage figures by county and total for current route and recommended realignments and extensions

Previous and Current Methods of Route Communication

The route has been consistently marked with the iconic green Great River Road pilot wheel sign, and while these signs will soon be replaced with larger signs that graphically coordinate with other signs along lowa's Byways, they have served to appropriately identify the route for several decades and build awareness of the Great River Road among visitors and locals.

For several years, the Iowa Mississippi River Parkway Commission has also produced and printed black and white double-sided 11" by 17" "tear-off" sheets of the route. In addition to a map of the route, this tear-off sheet has included locations and descriptions for all designated Interpretive Centers. Commissioners have worked to provide tear-off sheets to local visitor information centers and interpretive centers within their counties.

Loops and Spurs

The Iowa Great River Road is presently deficient in its lack of loops and spurs connected to the designated route. "Loops" are routes which turn off the Byway at one point and then circle back around to connect with the Byway at the same point of departure or further along the Byway. "Spurs" are linear routes that deviate from the Byway, link to an end resource or community, and then connect back to the Byway via the same route. Developing loops and spurs will enhance the visitor experience and may encourage travelers to spend additional time (and consequently money) in the region. Two types of loops can increase the appeal of the Iowa Great River Road. First, incorporating the complete or partial routing of intersecting state byways is recommended. Intersecting and nearby byways are identified in the **Summary Report of**

- Driftless Area Scenic Byway (loop opportunity)
- River Bluffs Scenic Byway (loop opportunity)
- Grant Wood Scenic Byway (spur opportunity)
- Lincoln Highway Heritage Byway (spur opportunity)
- Historic Hills Scenic Byway (spur opportunity does not intersect directly with the Iowa Great River Road, but is within the corridor)

These byways offer a regional perspective which will supplement visitors' experiences while traveling the Iowa Great River Road. State byways are



CORRIDOR MANAGEMENT PLAN March 3, 2015

Iowa Great River Road

well-signed (see discussion regarding the Iowa Department of Transportation Byways signage initiative in forthcoming Section 11) and are supported by local Resource, Conservation, and Development Councils. Maps and guides for these byways are available online and at local visitors centers and attractions. State byways are an existing resource and officially recognizing these byways as recommended loops or spurs can benefit all involved.

Additional loops should be developed which suggest appropriate "day trips" using major population centers as a point of departure. These loops can suggest the Iowa Great River Road route as either the north or south route and then offer suggestions for appropriate "return" routes that may be faster and/or provide different scenery, access to additional resources within the county, etc.



Figure 4 MRT route guide sign



Iowa Great River Road CORRIDOR MANAGEMENT PLAN March 3, 2015

Mississippi River Trail

A significant feature along the Great River Road is the corresponding bicycle trail which is proposed to parallel the route for much of its length in the 10-state corridor. Like the Great River Road, the Mississippi River Trail (MRT) is intended to follow the Mississippi River all the way from its headwaters in Minnesota to the Gulf of Mexico. Several segments of the route are completed and signed in Iowa, however, much of it is still in the planning and development stages. When complete, the MRT will link over 2,000 miles of recreational trails through 10 states, including 280 miles in Iowa.

In 2003 the Iowa DOT, in coordination with the Center for Transportation Research and Education at Iowa State University, developed a plan for the Iowa portion of the MRT (<u>http://www.ctre.iastate.edu/mrt/plan.cfm</u>). The plan outlines the following benefits of the MRT:

Safety Benefits

Iowa's MRT will create safe new routes for bicycles and improve safety on existing routes for both bicycles and motor vehicles. The MRT will add bicycle lanes to many roadways and thereby remove cyclists from the same travel path as automobiles and trucks. The additional paved shoulder width required for bicycle lanes has also been shown to reduce motor vehicle crashes.




Figure 5 2003 Iowa DOT MRT Plan

Economic Benefits

The MRT will also stimulate tourism all along lowa's eastern border, bringing approximately 20 million additional dollars to the state's economy each year. The trail construction plan is designed to be as cost efficient as possible while maintaining safety as the first priority.

Recreational Benefits

lowa's MRT will be located as close to the Mississippi River as is practical, never more than 10 miles away, and will provide convenient access to river views, area attractions, and connections to trails in all adjacent states. The MRT will encourage exercise, sightseeing, and appreciation of lowa's natural, historic, and cultural riches along the Mississippi River.

Iowa's MRT is envisioned to include both off-road bicycle trails and clearly marked bicycle lanes on roadway shoulders. Several counties have successfully received National Scenic Byways Program grant funding to support development of the MRT in their counties.

The following Iowa DOT resources provide up-to-date information about MRT segments that have been completed, as well as route mapping for other bicycle trails in communities along the Iowa Great River Road.

lowa Bike Map: <u>http://www.iowadot.gov/maps/msp/pdf/bikemappdf.html</u> (with downloadable PDF maps)

lowa Interactive Bike Map: http://www.iowadot.gov/iowabikes/bikemap/home.html



2. INTRINSIC QUALITIES

An assessment of such intrinsic qualities and their context.

The National Scenic Byways program provides an effective means of categorizing the many resources of the Iowa Great River Road. Six intrinsic qualities—scenic, historic, recreational, cultural, natural and archaeological— are qualities used to describe a byway's special sense of place. These qualities were used by the Federal Highway Administration to designate National Scenic Byways--a least one quality was required to be evident for national designation. In short, intrinsic qualities are considered representative, unique, irreplaceable, or distinctly characteristic of the byway's corridor.

Though officially designated as a National Scenic Byway based on its strong historic qualities, the Iowa Great River Road possesses features representing each of the intrinsic qualities. The following types of resources contribute to the unique appeal of the Iowa Great River Road. The associated symbol for each quality corresponds with the symbols for resource sites in the **Summary Report of Representative Intrinsic Qualities and Resources**.



Scenic Intrinsic Qualities

Scenic Quality is the heightened visual experience derived from the view of natural and manmade elements of the visual environment of the scenic byway corridor. The characteristics of the landscape are strikingly distinct and offer a pleasing and most memorable visual experience. All elements of the landscape—landform, water, vegetation, and manmade development—contribute to the quality of the corridor's visual environment. The visual character of places along the byway are in harmony and share in the intrinsic qualities. (FHWA Interim Policy, May 18, 1995)



For the Iowa Great River Road, examples of scenic qualities include:

Iowa Great River Road CORRIDOR MANAGEMENT PLAN

March 3, 2015

- The Mississippi River itself
- Dramatic bluff land views and vistas
- Rock outcroppings
- Agricultural fields, farmsteads
- Distinctive architecture

- Small town main streets
- Vegetation of the fall and spring seasons
- Winter scenes with fresh snow
- Upland and floodplain forests
- Tributary rivers and streams, wetlands and backwaters
- Diverse topography
- Narrow channel and wide channel diversity

Approximately 95 scenic resource sites along the Iowa Great River Road are listed in the inventory of intrinsic resources.



Natural Intrinsic Quality

Natural Quality applies to those features in the visual environment that are in a relatively undisturbed state. These features predate the arrival of human populations and may include geological formations, fossils, landform, water bodies, vegetation, and wildlife. There may be evidence of human activity, but the natural features reveal minimal disturbances. (FHWA Interim Policy, May 18, 1995)

For the Iowa Great River Road, examples of natural qualities include:

- Geology, landforms and river hydrology
- Diverse wildlife including bald eagles
- Caves and natural springs
- Mississippi River tributary crossings and river level fluctuations
- Upper Mississippi National Wildlife and Fish Refuge
- Mark Twain National Wildlife Refuge
- Protected wildlife management properties, state preserves
- State, county and city parks
- Nature centers, interpretation programs and watchable wildlife programs and opportunities



Approximately 60 natural resource sites along the Iowa Great River Road are listed in the inventory of intrinsic resources.



Historic Intrinsic Quality

Historic Quality encompasses legacies of the past that are distinctly associated with physical elements of the landscape, whether natural or manmade, that are of such historic significance that they educate the viewer and stir an appreciation for the past. The historic elements reflect the actions of people and may include buildings, settlement patterns, and other examples of human activity. Historic features can be inventoried, mapped, and interpreted. They possess integrity of location, design, setting, material, workmanship, feeling, and association. (FHWA Interim Policy, May 18, 1995)

For the Iowa Great River Road, examples of historic qualities include:

- National Register of Historic Districts
- National Register of Historic Places
- Historic vehicle and railroad bridges
- Century Farms and classic farm buildings
- Railroad routing, depots and structures
- Locks and Dams of the Mississippi River adjoining Iowa
- Historic cemeteries
- City and county historical museums
- Historic factory buildings, docks, commercial buildings, brewery buildings
- Country schools and small town school buildings
- Churches
- Riverfront parks
- Mormon Trail route
- Pedestrian walkways, stairs and elevators set in the bluff faces of towns and cities
- Historic markers



Approximately 130 historic resource sites along the Iowa Great River Road are listed in the inventory of intrinsic resources.



Archaeological Intrinsic Quality

Archaeological Quality involves those characteristics of the byway corridor that are physical evidence of historic or prehistoric human life or activity that are visible and capable of being inventoried and interpreted. The byway corridor's archeological interest, as identified through ruins, artifacts, structural remains, and other physical evidence have scientific significance that educate the viewer and stir an appreciation for the past. (FHWA Interim Policy, May 18, 1995)

For the Iowa Great River Road, archeological resources include:

- Effigy Mounds National Monument
- Toolesboro Indian Mounds National Historic Landmark
- Various officially identified and protected archeological sites
- Protected native American sites
- Museums and artifacts

Five archeological resource sites along the Iowa Great River Road are listed in the inventory of intrinsic resources.





Cultural Intrinsic Quality

Cultural Quality is evidence and expressions of the customs or traditions of a distinct group of people that are still currently practiced. Cultural features include but are not limited to crafts, music, dance, rituals, festivals, speech, food, special events, and vernacular architecture. (FHWA Interim Policy, May 18, 1995)

For the Iowa Great River Road, examples of cultural qualities include:

- All towns and cities along the Iowa Great River Road
- Various ethnic and community festivals and events
- Farmers markets
- Iowa Main Street Program districts
- Art galleries
- Music performance venues featuring locally-based artists
- Wineries
- Restaurants featuring locally-grown food and immigrant/ethnic food
- Mississippi River commercial barge and recreational boat traffic particularly associated with all locks and dams

Nearly 80 cultural resource sites along the Iowa Great River Road are listed in the inventory of intrinsic resources.





Recreational Intrinsic Quality

Recreational Quality involves outdoor recreational activities directly associated with and dependent upon the natural and cultural elements of the corridor's landscape. The recreational activities provide opportunities for active and passive recreational experiences. They include but are not limited to downhill skiing, rafting, boating, fishing, and hiking. The recreational activities may be seasonal, but the quality and importance of the recreational activities as seasonal operations must be well recognized. (FHWA Interim Policy, May 18, 1995)

For the Iowa Great River Road, examples of recreational qualities include:

- Water-based recreation opportunities for boating, fishing, hunting
- Developed recreation access areas of the Upper Mississippi River National Wildlife and Fish Refuge, the Mark Twain National Wildlife Refuge and the U.S. Army Corps of Engineers
- Protected wildlife management properties, state preserves
- State, county and city parks
- Nature centers
- Many types of hiking and bicycling trails including the Mississippi River Trail
- Primitive and modern campgrounds
- Wildlife viewing
- Antique and art shopping
- Performing arts and cultural events
- Art museums

Approximately 200 recreational resource sites along the Iowa Great River Road are listed in the inventory of intrinsic resources.

A comprehensive inventory of scenic, historic, recreational, archeological, natural, and cultural resources has been compiled as a component of developing an updated Corridor Management Plan for the Iowa Great River Road. These resources have also been mapped on a county level. The table of resources and mapping for each county can be viewed in the **Summary Report of Representative Intrinsic Qualities and Resources**.



3. INTRINSIC QUALITY PROTECTION

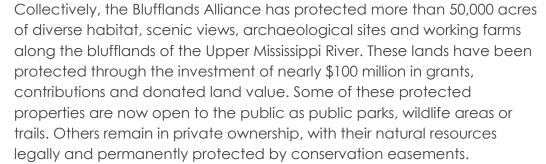
A strategy for maintaining and enhancing those intrinsic qualities. The level of protection for different parts of a National Scenic Byway or All-American Road can vary, with the highest level of protection afforded those parts that most reflect their intrinsic values. All nationally recognized scenic byways should, however, be maintained with particularly high standards, not only for travelers' safety and comfort, but also for preserving the highest levels of visual integrity and attractiveness.

A diverse array of local, state, and federal agencies and organizations have maintained existing or developed new initiatives to protect the various resources present within the Iowa Great River Road corridor since the original Iowa Great River Road Corridor Management Plan was prepared in 2000. Several of these initiatives and protection strategies are summarized below. Many agencies and organization have a stake in the protection of resources within the Corridor, and this listing is representative rather than exhaustive.

Iowa Natural Heritage Foundation – Blufflands Alliance

The core partners of the Blufflands Alliance are six, non-profit, conservation groups working in four states (Iowa, Minnesota, Wisconsin, Illinois), including the Iowa Natural Heritage Foundation. Each organization operates within its own state (or part of the state), working individually with private landowners, public and private agencies and volunteers.

Blufflands Alliance partners have been working together in the region since 1994. Their emphasis is on land protection, restoration, education and outreach programs, and developing relationships with landowners, civic leaders, members and donors.





In addition, 3,179 acres of bluffland habitat such as oak savanna, goat prairie, wetlands and trout streams have been restored by the Blufflands Alliance partners and volunteers. The Alliance partners have led more than 450 workshops and presentations about land protection, conservation and restoration options to community groups, service organizations and landowners.

Driftless Area Initiative

In 2002, 48 private, county, state, and federal organizations in the Driftless Area elected six Resource, Conservation, & Development (RC&D) Councils in Iowa, Minnesota, Wisconsin, and Illinois to coordinate and develop as the Driftless Area Initiative Committee. The Driftless Area Initiative (DAI) focuses on strengthening productive partnerships in this multi-state region by implementing projects of regional significance in support of natural resource conservation, sustainable rural economic development, and strengthened community identity and vitality. DAI serves as a catalyst, providing leadership on projects and issues with crossboundary implications. DAI promotes inter-disciplinary understanding of issues, and integrated, system-based approaches for achieving goals through existing organizations. They work to build the capacity of partner organizations and individuals through funding, acquisition, information sharing and development, and by increasing regional and national visibility and support for Driftless Area resource issues.

The DAI was formed through a process of public participation involving hundreds of people and organizations focused on natural resource stewardship in the Driftless Area. Participating stakeholders include, but are not limited to, RC&D Council members from 4 states, federal and state agencies, private conservation organizations, and concerned individuals.

River Action

River Action strives to foster the environmental, economic, and cultural vitality of the Mississippi River and its riverfront in the Quad City region.

Its core areas of focus are:

• Collaborating and partnering with people who appreciate and understand the importance of the Mississippi River and its place within the Quad Cities region.



You're Dinking the Mississippi River

The Iowa - American Water Company purifies this water. Millions of people from Minnesota to Louisiana drink it too. LET'S KEEP IT CLEAN!

Figure 6 River Action water quality reminder installed above a drinking fountain

- Advocating for the protection and enjoyment of the Mississippi River for people within the Quad Cities region.
- Developing and presenting programs, activities and projects that positively impact the people of the Quad Cities region and provide opportunities to enjoy the Mississippi River.
- Educating people in the Quad Cities region about the history, environmental impact and uniqueness of the Mississippi River.
- Respecting the natural beauty and magnificence of the Mississippi River and recognizing those people who share this respect within the Quad Cities region.

1 Mississippi

1 Mississippi was established in 2009 to organize people dedicated to protecting the Mississippi River into a national constituency of River Citizens. River Citizens live in all 50 states, take simple actions to improve the River and advocate for River protections to local and national decision makers.

The Mississippi River Network (MRN) established the 1 Mississippi campaign to support River Citizens through education, inspiration and opportunities to embrace the Mississippi River. MRN is a coalition of 46 nonprofit organizations and businesses working together to protect the land, water and people of the United States' greatest River.

The Mississippi River Network and 1 Mississippi are financed by the Walton Family Foundation and the McKnight Foundation.

Main Street Iowa

The mission of the Main Street Iowa Program is to improve the social and economic well-being of Iowa's communities by assisting selected communities to capitalize on the unique identity, assets and character of their historic commercial district.



Iowa Great River Road CORRIDOR MANAGEMENT PLAN March 3, 2015 Resources available through the Main Street Iowa Program include Main Street Challenge Grants and technical assistance provided by their Downtown Resource Center. These resources are available to help conserve and protect intrinsic resources such as historic buildings, revitalize streetscapes, and foster locally-based economic development. To date, \$708,000 has been invested in Main Street Challenge Grants to communities along the Iowa Great River Road.

Currently, the following communities are designated as Iowa Main Street communities:

- Lansing
- Dubuque
- Hilltop Campus Village, Davenport
- Burlington
- Fort Madison
- Keokuk

Counties and communities throughout the Iowa Great River Road corridor have also established local historic districts and Historic Preservations Commissioners to protect and preserve historic buildings and neighborhoods. The following counties and communities currently have a Commission in place:

- Allamakee County
- Clayton County
- Guttenberg
- McGregor
- Dubuque County
- Dubuque
- Jackson County
- Clinton County
- Clinton
- Davenport
- Muscatine County
- Muscatine
- Louisa County
- Burlington
- Fort Madison
- Keokuk



4. PARTNERSHIP IDENTIFICATION

A schedule and list of all agency, group and individual responsibilities in the implementation of the corridor management plan, and a description of enforcement and review mechanisms, including a schedule for the continuing review of how well those responsibilities are being met.

Opportunities for partnership abound throughout the Iowa Great River Road corridor. While the Iowa Mississippi River Parkway Commission has partnered with numerous organizations that have received National Scenic Byways Program discretionary grants, a systematic approach to building partnerships for resource enhancement, visitor services, interpretive communications, and administrative support has not been given priority or implemented. In fact, the absence for specific funding for byways as was previously provided through the National Scenic Byways Program and the inadequate funding and support provided by the State of Iowa for the Iowa Great River Road, partnerships among a wide variety of stakeholder groups and organizations perhaps represent the only hope for effectively managing and realizing the potential for this National Scenic Byway.

The following list is a comprehensive outline of all potential partner organizations with formal or potential connections to the Iowa Great River Road.

Principle Fulfillment Partners

Local Entities

01 IA Mississippi River Parkway Commission
02 Iowa Great River Road Interpretive Sites
03 Private Property Owners
04 Family and Corporate Farm Operators
05 Local Businesses
06 Local Travel Attractions
07 River—and GRR Corridor—based Industrial and Commercial Operations
08 County Conservation Boards
09 County Boards of Supervisors and related Departments and Boards
Page 31



10 Municipal Governments and related Departments, Boards and Commissions

11 Local Chambers of Commerce/CVBs

12 Local Charitable Foundations

13 Local Civic and Community Organizations

14 Local Historical Societies

15 Local Main Street Iowa Programs

16 Roadside Beautification Groups, Adopt-a-Highway sponsors, Keep Iowa Beautiful, etc.

17 K-12 Education (Public, private and homeschooling, etc.)

Regional Entities in Multiple Counties

18 Eastern Iowa Tourism

19 Metropolitan Planning Organizations (MPOs)

20 Regional Planning Associations (RPAs)

21 Individual Iowa Scenic Byways and their supporting RC&Ds

22 Agricultural Interest Groups

23 Leisure Travel and Activity Groups (Outdoor recreation, vintage cars, wildlife viewing, boating, bicycling, arts, antiques, wine, food, etc.)

24 River Cruise Operators

25 College and University Programs

26 Dubuque Community Foundation--Mississippi River Parkway Commission Non-profit

State-wide Agencies

27 Iowa Governor's Office

28 Iowa Legislature and State Legislators

29 Iowa Department of Agriculture and Land Stewardship

30 Iowa Department of Cultural Affairs

31 Iowa Department of Cultural Affairs, State Historical Society

32 Iowa Department of Natural Resources

33 Iowa Department of Transportation

34 Iowa Department of Transportation - Iowa Byways Program, the Byways of Iowa Coalition, and the Byways of Iowa Foundation

35 Iowa Economic Development Authority

36 Iowa Economic Development Authority--Travel Iowa

37 Iowa U.S. Congressional Delegation

38 Land Trust Organizations (i.e. Iowa Natural Heritage Foundation, County Conservation Foundations, etc.)



39 Travel Writer/Publisher/Digital Production Company

National and Federal Agencies

40 National Mississippi River Parkway Commission/Mississippi River Country 41 National Park Service

- 42 US Fish and Wildlife Service
- 43 US Army Corps of Engineers
- 44 US Department of Agriculture
- 45 Federal Highway Administration National Scenic Byways Program

46 Dedicated River Interest Organizations (1Mississippi, Mississippi River Collaborative, River Action, etc.)

47 National Travel Promotion Organizations (Brand USA, U.S. Travel Association, etc.)

The Iowa Mississippi River Parkway Commission can focus on facilitating greater awareness and support for the importance and opportunities of the Iowa Great River Road. Each member of the Commission can serve as a communication link to other stakeholder organizations and agencies. The Commission can play an important role in advising local units of government and state agencies about current needs and opportunities for protecting intrinsic resources and enhancing visitor experiences.

Responsibilities for roadway maintenance, safety, and improvements will continue to rest with the Iowa Department of Transportation, counties and municipalities. (See Sections 7 and 13 for additional discussion on these topics)

Promotional activities are currently shared by various organizations including the Iowa Mississippi River Parkway Commission, Travel Iowa (a division of the Iowa Economic Development Authority), Eastern Iowa Tourism, and numerous conventions and visitor bureaus along the Great River Road. Mississippi River Country, the marketing initiative connected to the National Mississippi River Parkway Commission, focuses on attracting international visitors and new visitors from within the United States. (See Section 7 for additional discussion on these topics)



Iowa Great River Road CORRIDOR MANAGEMENT PLAN March 3, 2015

Interpretation of themes and resources is a responsibility of many organizations that currently provide public programs manage resource sites and experiences. Depending on the type and location of intrinsic resource, protection and enhancement activities are shared among a variety of governmental agencies, private organizations and individual property owners. (See Sections 3 and 14 for additional discussion on these topics)

Numerous initiatives to engage stakeholders throughout the process of updating the Iowa Great River Road have revealed a tremendous amount of interest among various partners for continuing and enhancing their level of partnership with the Iowa Mississippi River Parkway Commission to maintain and increase the appeal of the Iowa Great River Road. Expressions of support and commitment can be reviewed in the **Report of Spring 2012 Stakeholder Meetings** and the **Report of Spring 2014 Stakeholder Meetings**. The Iowa Mississippi River Parkway Commission has a significant opportunity to capitalize on the renewed interest in the Iowa Great River Road.



5. DEVELOPMENT STRATEGY

A strategy describing how existing development might be enhanced and new development might be accommodated while still preserving the intrinsic qualities of the corridor. This can be done through design review, and such land-management techniques as zoning, easements and economic incentives.

The Iowa Great River Road is currently underutilized and under-protected as an asset in local, county, and regional development. The route connects communities and counties and forms vital first impressions for travelers new to the state. A review of municipal and county plans reveals that little, if any attention is paid to the Iowa Great River Road. On occasion, the Iowa Great River Road is mentioned in passing as an asset, but no plan brings consideration of the route to a higher level of importance.

Until recently, no guidance was provided to communities and counties from a legislative perspective. In 2010, the Iowa Smart Planning Act was signed into law and articulates ten Iowa Smart Planning Principles for application in local comprehensive plan development and public investment decision-making. These principles must be considered and may be applied when local governments and state agencies deliberate all appropriate planning, zoning, development, and resource management decisions. Application of these principles is intended to produce greater economic opportunity, enhance environmental integrity, improve public health outcomes, and safeguard lowa's quality of life. Six of these ten principles directly relate to the Iowa Great River Road, and consideration of the Byway should be given by each community and county when updating their comprehensive plans and related zoning ordinances. The ten Iowa Smart Planning Principles are listed below, with those that closely pertain to the Iowa Great River Road shown in all capital letters and underlined.



Iowa Great River Road CORRIDOR MANAGEMENT PLAN March 3, 2015 1. **Collaboration** Governmental, community, and individual stakeholders, including those outside the jurisdiction of the entity, are encouraged to be involved and provide comment during deliberation of planning, zoning, development, and resource management decisions and during implementation of such

decisions. The state agency, local government, or other public entity is encouraged to develop and implement a strategy to facilitate such participation.

- 2. Efficiency, Transparency, and Consistency Planning, zoning, development, and resource management should be undertaken to provide efficient, transparent, and consistent outcomes. Individuals, communities, regions, and governmental entities should share in the responsibility to promote the equitable distribution of development benefits and costs.
- 3. Clean, Renewable, and Efficient Energy Planning, zoning, development, and resource management should be undertaken to promote clean and renewable energy use and increased energy efficiency.
- 4. OCCUPATIONAL DIVERSITY Planning, zoning, development, and resource management should promote increased diversity of employment and business opportunities, promote access to education and training, expand entrepreneurial opportunities, and promote the establishment of businesses in locations near existing housing, infrastructure, and transportation.
- 5. <u>**REVITALIZATION**</u> Planning, zoning, development, and resource management should facilitate the revitalization of established town centers and neighborhoods by promoting development that conserves land, protects historic resources, promotes pedestrian accessibility, and integrates different uses of property. Remediation and reuse of existing sites, structures, and infrastructure is preferred over new construction in undeveloped areas.
- 6. **Housing Diversity** Planning, zoning, development, and resource management should encourage diversity in the types of available housing, support the rehabilitation of existing housing, and promote the location of housing near public transportation and employment centers.
- 7. **<u>COMMUNITY CHARACTER</u>** Planning, zoning, development, and resource management should promote activities and



development that are consistent with the character and architectural style of the community and should respond to local values regarding the physical character of the community.

- 8. **NATURAL RESOURCES AND AGRICULTURAL PROTECTION** Planning, zoning, development, and resource management should emphasize protection, preservation, and restoration of natural resources, agricultural land, and cultural and historic landscapes, and should increase the availability of open spaces and recreational facilities.
- SUSTAINABLE DESIGN Planning, zoning, development, and resource management should promote developments, buildings, and infrastructure that utilize sustainable design and construction standards and conserve natural resources by reducing waste and pollution through efficient use of land, energy, water, air, and materials.
- 10. **TRANSPORTATION DIVERSITY** Planning, zoning, development, and resource management should promote expanded transportation options for residents of the community. Consideration should be given to transportation options that maximize mobility, reduce congestion, conserve fuel, and improve air quality.

The Iowa Great River Road is also not currently identified in any overlay zoning within the corridor. Overlay zoning is a powerful planning tool that can help protect and enhance resources while encouraging development of visitor amenities within the overlay district. Communities and counties could develop their own independent overlay districts with unique elements, or could combine to develop an overlay district with contiguous boundaries and shared strategies. The following characteristics could comprise an Iowa Great River Road Zoning Overlay District:

 Creation of an overlay zoning district or districts would not change the underlying use categories (residential, highway commercial, etc.) and would not prohibit development in viewshed areas, but any future development could be subject to more stringent standards designed to reduce the visual impact of new structures, parking, signs, and other features that might obstruct views. The



following are some of the features that could potentially be reviewed through use of overlay zoning:

- o Building height, mass, and siting
- Building materials, colors and styles
- o Parking
- o Signs, billboards, and telecommunications towers
- Outdoor lighting
- Landscaping and grading
- Tree and woodland conservation
- Existing municipal or county agencies would be responsible for implementing the review process, as they currently do for site plan review and permitting. The overlay district would function as a "flag" in the process, and could then trigger responses varying from review and consideration to more specific design requirements.
- Appropriate modifications or exceptions could be given for industrial and agricultural uses.



6. PUBLIC PARTICIPATION

A plan to assure ongoing public participation in the implementation of corridor management objectives.

Relatively few methods of public participation have been employed to implement the objectives of the original 2000 Iowa Great River Road Corridor Management Plan. Primarily, stakeholder engagement has occurred during annual (or periodic dependent upon funding cycles) public meetings focused on announcing the availability of National Scenic Byways Program discretionary grants. During these meetings, the Iowa Department of Transportation and Iowa Mississippi River Parkway Commission provided information about the grant application process and answered related questions. At the county level, individual Commissioners have helped organizations develop grant applications, in hopes that a successful application would bring welcome dollars into their counties and benefit local communities and Iowa Great River Road travelers.

The Iowa Mississippi River Parkway Commission has also periodically published its newsletter, "Along the Byway…" with profiles of Commissioners, summaries of bi-annual and annual Mississippi River Parkway Commission meetings, and notices of National Scenic Byways Grant funding availability.

Throughout the process of updating the Iowa Great River Road Corridor Management Plan, multiple opportunities for public participation and input have been coordinated. Two rounds of stakeholder meetings at six locations in both 2012 and 2014, along with an intensive surveying effort of residents and visitors in 2013, revealed significant interest in engaging with the Iowa Mississippi River Parkway Commission to help support the Iowa Great River Road. A tremendous number of stakeholders support the concept of the Iowa Great River Road and are searching for ways to positively impact the Byway. As this planning process ends, the Iowa Mississippi River Parkway Commission should continue offering venues for public input and engagement. Particularly with the elimination of the National Scenic Byways Program discretionary funding in 2010, there is an opportunity for new engagement methods to move beyond merely functioning as solicitations for grant applications.



Stakeholder engagement methods must be innovative, diverse, and consistent. The Iowa Mississippi River Parkway Commission should continue engaging with stakeholders via electronic newsletters, and additional opportunities include encouraging the formation of "Friends Groups" in each county, establishing an advisory committee of advocates for the Iowa Great River Road, and fostering the development of subcommittees of local and regional professionals who can help implement specific goals and projects. Communication via newspapers, radio, email, websites, and social media can be supplemented by direct Commissioner outreach to local stakeholders. In the absence of a paid administrator for the organization, these stakeholder engagement duties fall upon individual Commissioners.



Along the Byway... Iowa Mississippi River Parkway Commission Newsletter

Greetings!

Welcome to the 2014 Winter Edition of Along the Byway. The lowa Mississippi River Parkway Commission creates this newsletter for stakeholders along **lowa's Great River Road**. We encourage you to read about what's happening along the lowa Great River Road and start planning your trip today!

The Iowa Mississippi River Parkway **Commission Welcomes Four New** Members

Glenn Pelecky | Scott County



Mississippi River or the Missouri River his entire life, Glenn Pelecky of Bettendorf feels a close connection to the water and appreciates the opportunities it provides for recreation and access to resources. Born and raised in Omaha, Nebraska, Glenn served as an educator and education administer during his professional career. Now retired, Glenn and his wife Debbie (Glenn's high school sweetheart) look forward to spending more time with their two grown and married sons and six

Having resided along either the

grandchildren. Glenn has been a member of Rotary for 35 years and served two clubs as President. On his appointment to the Iowa Mississippi River Parkway Commission, Glenn shares, "I thought serving on the committee would give me an opportunity to give back to something that had given me so much joy over so many years. The Great River Road is an extension of the great Mississippi so it seemed like perfect timing since I was retiring and looking for

Figure 7 Winter 2014 Iowa Great River Road Newsletter



Your Iowa MRPC

Chair John Goodman Dubuque County Email: jgoodmann@realgood.com

Vice Chair Edith Pfeffer Clinton County Email: edithrpfeffer@yahoo.com

Secretary Deb Jochims Des Moines County Email: debjochims@aol.com

Treasurer Jane Regan Allamakee County Email: jregan@leschenskyins.com

Lori Wallace Clayton County Email: huknorth@yahoo.com

Lori Roling Jackson County Email: tlroling@yahoo.com

Glenn Pelecky Scott County Email: gpelecky@gmail.com

Dan Petersen Muscatine County Email: srpeters@hotmail.com

MERICA'S Ryways

7. SAFETY ASSESSMENT

A general review of the road's or highway's safety and accident record to identify any correctable faults in highway design, maintenance or operation.

For the most part, the Iowa Great River Road is no more, or no less, safe than other routes throughout the state. Characteristics that increase risks for travelers are also present on many other Iowa roadways. Route safety is a function of both the physical characteristics of the road as well as the information travelers can acquire to help them respond to the environment in a safe manner. General characteristics of the Iowa Great River Road include winter driving conditions, winding and/or steep inclines, the seasonal migration of deer and other wildlife, and agricultural equipment use during planting and harvest seasons.

Particularly scenic sections of the route are prone to drivers traveling at an inconsistent speed, attempting to stop alongside the road when scenic overlooks are unavailable or ill-signed, or at worst, veering into oncoming traffic while "gawking" at the scenery.

The route appropriately transitions at regular intervals between rural and urban environments throughout the ten counties, and both environments present their own challenges for drivers unfamiliar with the area. Urban communities can be visually distracting, and the driver must identify the route guide signs amongst a myriad of other sign types. Several communities have one-way paired street configurations, and these situations increase the risk that travelers will become confused and disoriented, potentially driving erratically to remain on the route. Urban segments are also likely to be congested with heavy traffic counts, particularly during morning and evening hours. Rural sections of the route are often hilly, with periodic "blind" driveways and intersecting roads. While the traffic counts in rural areas are lower than those in urban areas, low traffic counts can encourage speeding, particularly by locals who are more familiar with the roads and may not be patient with travelers who are experiencing the route at leisure.



Iowa Great River Road CORRIDOR MANAGEMENT PLAN March 3, 2015

The Mississippi River Trail (MRT), the designated bicycle trail which runs alongside much of the Iowa Great River Road, is a unique resource for the

Byway and the appeal and awareness of this trail is growing. Visitors to the Byway may not expect to share the road with bicyclists, and bicyclists may not realize they are also traveling along a nationally-designated byway. Unawareness can create safety hazards for both.

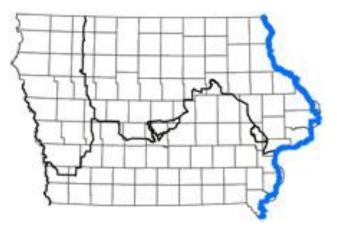


Figure 8 Proposed Mississippi River Trail Route

The Iowa Great River Road route is also paralleled by railroad tracks for much of its length. These freight lines are well-used and connect with river and industrial commercial activities in many communities. While little safety risk is present by traveling alongside these tracks, risks increase for motorists when crossing the tracks to access resource sites.





Iowa Great River Road CORRIDOR MANAGEMENT PLAN March 3, 2015

Figure 9 State of Iowa Railroad System

Three specific safety topics have emerged throughout the stakeholder engagement process. First, sections of the route in northeast Iowa can be prone to falling rocks from the bluffs through which the route passes. Second, Centennial Bridge in Crapo Park in Burlington (Des Moines County) is currently part of the designated route but has been closed for several years and may be so indefinitely due to municipal financial constraints. Travelers attempting to navigate through Burlington report becoming lost while trying to find their way back to the route, and this increases safety risks for both the travelers and residents of the community. Third, a "slide" has developed south of Montrose in Lee County. This segment of the Iowa Great River Road sits atop a bluff directly adjacent the Mississippi River, and a significant portion of the road is crumbling off the edge and is fenced off with temporary orange fencing. The "slide" is within the municipal boundaries of the small community of Montrose, and the town does not have the financial resources to repair the road and is considering closure. While this section has relatively low traffic counts, and there is ample room to drive around the barrier fencing, the experience is likely disconcerting for travelers at best, and potentially fatal, at worst, if travelers are not paying proper attention and do not navigate around the "slide".





Figure 10 Deteriorating route conditions along Great River Road in Lee County



Figure 11 Closed Centennial Bridge in Crapo Park, Burlington, Des Moines County

Several initiatives could be undertaken to maintain and improve the general safety for travelers and residents along the Iowa Great River Road:

- The Iowa Mississippi River Parkway Commission can make it a practice to periodically consult with state and local law enforcement officials, the Iowa DOT, and local road jurisdictions about safety concerns or issues along the route. Review should be given to passing zones; appropriate signage (include "Share the Road" signs for industrial/agricultural equipment); intersections with pedestrian and/or bicycle trails (MRT in particular); and any plans for roadway and/or bridge modifications and improvements. Periodic communication with these entities can build an awareness that the route is not just "local", but is a nationally designated byway and travel destination.
- 2. The Iowa DOT, working with the Iowa Mississippi River Parkway Commission, needs to develop a strategy for handling temporary or permanent closures or rerouting along the Iowa Great River Road. Directional signs for any rerouting could incorporate the Iowa Great River Road graphic identity to aid travelers in understanding how to remain on the route.
- 3. Travelers need to be alerted to the characteristics of the route which could impact their safety and informed of their own



responsibilities for creating a safe driving experience. These "Safe Driving Tips" could be communicated via the Iowa Great River Road website, as part of the route tear-off map, posted at popular travel destinations, or outlined in a separate printed brochure or rack card. Attention should be given to using 511; locations of emergency services and emergency rooms; and the potential absence of cell phone service in particular areas.

Additional information about the safety record of segments of the Iowa Great River Road is available in the supplement, **Iowa Great River Road Route Traffic Data and Safety Report**, developed and provided by the Iowa DOT.



8. COMMERCE ACCOMODATION

A plan to accommodate commerce while maintaining a safe and efficient level of highway service, including convenient user facilities.

The Mississippi River serves as a vital transportation route for the United States. Commodities and goods produced in Iowa are distributed to world markets via the Mississippi River and globally-produced products enter the state via river and rail ports in communities along the river. Significant segments of the Iowa Great River Road provide access to the river and are home to major industries which appreciate this locational advantage. Of the 13 commercial connector hubs in the state of Iowa, six are within Iowa Great River Road communities.

| Facility | Туре | Connector | Connector ownership |
|--|-------------------------|---|---------------------|
| AGRI Grain Marketing, McGregor | Port terminal | IA 76, B St between terminal and US 18 | State |
| Amoco Pipeline Distribution Center, Council Bluffs | Truck/Pipeline terminal | US 275 (eastern ramp termini I-29 to South Expressway), north to WB ramp terminus of I-29/80. | State |
| Big Soo Terminal, Sioux City | Port terminal | Harbor Dr & Industrial Rd between terminal and I-29 | Local |
| Continental Grain Co., Dubuque | Port terminal | Kerper Blvd, E 16th St, E 11th St, E 9th St, 9th-11th W Conn, between terminal and US 61/151 | Local |
| Des Moines International Airport | Airport | Fleur Dr between ML King Parkway and relocated IA 5 | Local |
| Des Moines International Airport | Airport | Park Ave (63rd to Fleur Dr) | Local |
| Determann Industries, Camanche | Port terminal | Washington Blvd, US 67 between terminal and US 30 | State |
| Harvest States Peavey, Davenport | Port terminal | IA 22 between terminal and I-280 | State |
| Harvest States Peavey, Dubuque | Port terminal | E 7th St, Central Ave and White St between Terminal and Commercial | Local |
| Quad Cities Container Terminal, Davenport | Truck/Rail facility | S Rolff St, Rockingham Rd (IA 22), between terminal and I-280 | Local |
| The Eastern Iowa Airport, Cedar Rapids | Airport | Wright Brothers Blvd between I- 380 and Cherry Valley Rd | Local |
| Vandalia Road Pipeline, Des Moines | Truck/Pipeline terminal | E. 30th St/Vandalia Rd (IA 163 to US 65) | Local |
| Williams Pipeline Co., Sioux City | Truck/Pipeline terminal | 41st St & 46th St & Business US 75 (Lewis Blvd) between terminal and US 75 | State |

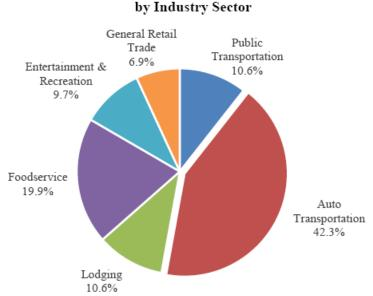


Iowa Great River Road CORRIDOR MANAGEMENT PLAN March 3, 2015

Source: FHWA, Intermodal Connector Assessment Tool (ICAT)

Figure 12 Intermodal Connector Locations in Iowa

According to the most recent research by Travel Iowa, the ten counties through which the Iowa Great River Road passes contribute nearly 20% of the state's overall travel expenditures. Visitors support a variety of industries – gas stations and rental car companies, retail business, entertainment and recreation facilities, restaurants, and Iodging establishments.



Domestic Travel Expenditures in Iowa in 2013 by Industry Sector

Figure 13 Domestic Travel Expenditures in Iowa in 2013 by Industry Sector

Travel-related commerce also brings substantial benefits to the ten Iowa Great River Road communities, and industrial and tourism activities are often present side-by-side along the road. The tension between these two uses within the corridor provides opportunities for all parties to benefit. However, there is presently little to no outreach to private commercial enterprises along the Iowa Great River Road.

Several initiatives could be undertaken to support commerce along the Iowa Great River Road:

1. Inform industrial and commercial enterprises of the existence of the lowa Great River Road. Many of these large facilities have substantial frontage along the Byway, and can take steps to



improve the "first impression" of their operations through landscaping, visual screening, and attractive signage.

- 2. Recognize the importance of commerce and industry by celebrating their contributions to the local economy. Develop a "Guide to Iowa Great River Road Industry", featuring significant commercial enterprises and communicating information about the facilities that travelers will encounter along the Iowa Great River Road. This guide would also set expectations, so travelers are not surprised to see industrial uses and traffic in the corridor. Highlight those commercial enterprises which provide tours for visitors, and encourage additional enterprises to develop tours.
- 3. Encourage industrial and corporate entities to utilize the Iowa Great River Road as they attempt to attract workers. Provide guides which highlight the Byway and its resources, and convey that the Iowa Great River Road and its communities and resources contribute to an attractive "quality of life".
- 4. Partner with Travel Iowa, Easter Iowa Tourism, the Travel Federal of Iowa, and Iocal chambers of commerce and convention and visitors bureaus to continue to communicate the benefits of tourism-related commerce throughout the corridor.
- 5. Consider developing an Iowa Great River Road chamber of commerce, with membership levels and associated benefits.
- 6. Develop a program whereby industrial, commercial, and tourismrelated enterprises can utilize the Iowa Great River Road pilot wheel in their own materials. Possibilities include branding on semitrucks, window clings, and on brochures and websites.
- 7. Partner with organizations such as Travel Iowa or Iowa State University to study the economic impacts of Iowa Great River Road travel.



9. VISITOR EXPERIENCE

A demonstration that intrusions on the visitor experience have been minimized to the extent feasible, and a plan for making improvements to enhance that experience.

The Iowa Great River Road route presently offers a fairly positive visitor experience. Traveler services including public restrooms, overlooks, parking facilities, gas stations, and restaurants are plentiful along the route, though travelers should be made aware that certain stretches of the route do not offer such services and to plan accordingly. For much of the route, cell phone service is reliable.



Figure 14 Port of Burlington Welcome Center, Burlington, Des Moines County

Multiple tourist information centers provide attraction, lodging, and restaurant information. Significant centers include the following:

- Dubuque Welcome Center in Dubuque (a designated Iowa Welcome Center)
- Port of Burlington Welcome Center in Burlington (a designated lowa Welcome Center)
- Guttenberg Development & Tourism Visitors Center
- Marquette Depot Museum & Information Center
- Jackson County Iowa Tourist Center
- Mississippi River Visitors Center, Davenport
- Union State Visitor Center, Davenport
- Fort Madison Area Convention and Visitor Bureau, Fort Madison
- Keokuk Area Visitor's Bureau, Keokuk

Since designation as a National Scenic Byway in 2000, multiple projects to enhance the visitor experience along the Iowa Great River Road have been submitted and funded through the National Scenic Byways Program discretionary grant program. The projects include the creation of interpretive centers, development of MRT segments and other recreational trails, restoration of historic structures, property acquisition for conservation and protection, scenic overlooks, wayshowing signage for the route, public restrooms, and visitor information kiosks. The following 30+ pages provide an overview of funded and submitted applications between 1993 and 2012 when the discretionary grant program ended.



Included in this summary are descriptions of projects from 2006-2012 which were not funded. The totality of these applications reveal the many facets of support for enhancing the visitor experience along the Iowa Great River Road.

Continuing to direct partners and associated resource sites to potential sources of funding will remain an important function of the Iowa Mississippi River Parkway Commission, but the Commission can take other critical steps to supporting the visitor's experience.

The Commission has not periodically evaluate the route to observe any conditions which might negatively impact the visitor's experience. To that end, the Commission can implement a periodic "front seat, back seat" evaluation process. In the "front seat" should be friends, relatives, or colleagues who are relatively inexperienced with the Iowa Great River Road. The Commissioners and invited tourism partners (CVB representatives, etc.) then sit in the "back seat" and observe. "Front seaters" navigate the route using available digital and print media, follow signs, and select where to stop for information, interpretation, recreation, and other visitor services. "Back seaters" then record the experience, making particular note of where "front seaters" encounter confusion in navigating or find frustration with lack of visitor services (restrooms, gas, parking, etc.). "Back seaters" also record instances where the experience along the route is positive - where interpretation was effective, where services were plentiful, and where signage was reliable and consistent. This "front seat, back seat" approach can be a valuable tool for identifying the strengths in visitor experience provision, and importantly, where deficiencies and opportunities for improvement are present. The Commission can then communicate these observations to various stakeholders, agencies, and organizations who have the capability to effect positive change.



Iowa Great River Road CORRIDOR MANAGEMENT PLAN March 3, 2015 The Iowa Mississippi River Parkway Commission is ultimately the only organization solely responsible for considering the entirety of route from the visitor perspective. Other partners can, and do, work to support the Iowa Great River Road visitor experience, but are also appropriately focused on other projects and initiatives.

Iowa Great River Road National Scenic Byways Program Grant Applications, 1993 - 2012

| Year | Funded? Yes/No | State Priority | Project Title | Project Description | County | Category of Eligible Work | Total Grant Request | Federal Funds Awarded | Core Management Direction | CMP Actions | CMP 14 Points | Application for Seed Grants? | Resubmission of Unfunded Project? | Partner Organization(s) | Project Updates provided by Mary Stahlhut, Scenic Byways Program Manager, Iowa DOT, 01-23-15 |
|------|-------------------|-------------------|---|---------------------|--------------|---------------------------------|---------------------------|-----------------------------|---------------------------------|----------------|------------------|------------------------------------|---|----------------------------|--|
| 1993 | Yes | 4 | Great River Road: Program Planning & Development | Unavailable | All | Unavailable | Unavailable | \$41,256 | Administrative Operations | | Unavailable | Unavailable | Unavailable | Unavailable | Project Completed |
| 2001 | Yes | 3 | Iowa Great River Road Corridor Management Plan Implementation: Refinement of Goals and Objectives | Unavailable | All | Unavailable | Unavailable | \$25,000 | Administrative Operations | | All | Unavailable | Unavailable | Unavailable | Project Completed |
| 2002 | Yes | 2 | Great River Road Interpretive Center and Network of Interpretive Centers | Unavailable | Dubuque; All | Unavailable | Unavailable | \$737,376 | Promotion and Interpretation | | 14 | Unavailable | Unavailable | Unavailable | Project Completed |
| 2002 | Yes | Unavailable | Great River Road Birding Trail Maps | Unavailable | | | | \$16,000 | Promotion and Interpretation | | | Unavailable | Unavailable | Unavailable | Project Completed |
| 2003 | Yes | (50) ? | lowa's Great River Road - Corridor Management Plan Implementation | Unavailable | All | Unavailable | Unavailable | \$25,000 | Administrative Operations | | All | Unavailable | Unavailable | Unavailable | Project Completed |
| 2003 | Yes | (50) ? | lowa's Great River Road Facilities Improvement - Guttenberg | Unavailable | Clayton | Unavailable | Unavailable | \$186,402 | Physical Improvements | | Unavailable | Unavailable | Unavailable | Unavailable | Project Completed |
| 2004 | Yes | (51) ? | Corridor Management Plan Implementation - Great River Road | Unavailable | All | Unavailable | Unavailable | \$25,000 | Administrative Operations | | All | Unavailable | Unavailable | Unavailable | Project Completed |
| 2004 | Yes | (51) ? | Interpretive Center Master Plan for Iowa Great River Road | Unavailable | Unavailable | Unavailable | Unavailable | \$55,600 | Promotion and Interpretation | | 14 | Unavailable | Unavailable | Unavailable | Project Completed |
| 2005 | No | Unavailable | Louisa County Paving Project | Unavailable | Louisa | Unavailable | \$1,700,000 | | Physical Improvements | | | Unavailable | Unavailable | Unavailable | |
| 2005 | No | Unavailable | | Unavailable | Allamakee | Unavailable | \$3,920,000 | | Physical Improvements | | | Unavailable | Unavailable | Unavailable | |
| 2005 | No | Unavailable | Rivers to the Sea | Unavailable | Dubuque | Unavailable | \$4,000,000 | | Unavailable | | | Unavailable | Unavailable | Unavailable | |
| 2005 | No | Unavailable | Mud Lake Road | Unavailable | Dubuque | Unavailable | \$480,000 | | Physical Improvements | | | Unavailable | Unavailable | Unavailable | |
| 2005 | No | Unavailable | Mississippi River Trail, Heritage Trail, Dubuque | Unavailable | Dubuque | Unavailable | \$1,344,000 | | Physical Improvements | | | Unavailable | Unavailable | Unavailable | |

| Year | Funded? Yes/No | State Priority | Project Title | Project Description | County | Category of Eligible Work | Total Grant Request | Federal Funds Awarded | Core Management Direction | CMP Actions | CMP 14 Points | Application for Seed Grants? | Resubmission of Unfunded Project? | Partner Organization(s) | Project Updates provided by Mary Stahlhut, Scenic Byways Program Manager, Iowa DOT, 01-23-15 |
|------|-------------------|-------------------|---|--|------------|---------------------------------|---------------------------|-----------------------------|------------------------------------|---|------------------|------------------------------------|---|----------------------------|--|
| 2005 | No | Unavailable | Recreation Trail, Camanche to Clinton | Unavailable | Clinton | Unavailable | \$1,680,000 | | Physical Improvements | | | Unavailable | Unavailable | Unavailable | |
| 2005 | No | Unavailable | Mississippi River Trail, Bridge at Credit Island | Unavailable | Scott | Unavailable | \$1,600,000 | | Physical Improvements | | | Unavailable | Unavailable | Unavailable | |
| 2005 | No | Unavailable | Mississippi River Trail, Leach Park in Bettendorf to Riverdale | Unavailable | Scott | Unavailable | \$1,732,000 | | Physical Improvements | | | Unavailable | Unavailable | Unavailable | |
| 2005 | No | Unavailable | Musser Park to Weggens Road Trail | Unavailable | Muscatine | Unavailable | \$408,000 | | Physical Improvements | | | Unavailable | Unavailable | Unavailable | |
| 2005 | No | Unavailable | Renovating Old Fort Madison | Unavailable | Lee | Unavailable | \$29,956 | | Intrinsic Resource Conservation | | | Unavailable | Unavailable | Unavailable | |
| 2005 | No | Unavailable | Louisa County | Unavailable | Louisa | Unavailable | \$1,360,000 | | Unavailable | | | Unavailable | Unavailable | Unavailable | |
| 2005 | No | Unavailable | Montrose | Unavailable | Lee | Unavailable | \$58,800 | | Unavailable | | | Unavailable | Unavailable | Unavailable | |
| 2006 | Yes | 9 | Aldo Leopold Interpretive CenterMaster Plan | The Leopold Interpretive center will create a unique destination that will pay tribute to Burlington's native son and world renowned conservation icon, Aldo Leopold. The center will recreate the story of Leopold's beginnings along the Mississippi River in Southeast Iowa, prefacing the environmental and social components that molded his conservation ethic. The center will enable the local community, byway travelers and environmentalists to better understand Leopold's work by providing insight to the catalysts that made Leopold and shaped his philosophies. | Des Moines | Byway Facilities | \$72,500 | \$58,000 | Promotion and Interpretation | Interpretive Sites, Stories, and Venues | 14 | No | No | Crapo Park Foundation | Project Completed |

| Year | Funded? Yes/No | State Priority | Project Title | Project Description | County | Category of Eligible Work | Total Grant Request | Federal Funds Awarded | Core Management Direction | CMP Actions | CMP 14 Points | Application for Seed Grants? | Resubmission of Unfunded Project? | Partner Organization(s) | Project Updates provided by Mary Stahlhut, Scenic Byways Program Manager, Iowa DOT, 01-23-15 |
|------|-------------------|-------------------|-----------------------------------|--|---------|---------------------------------|---------------------------|-----------------------------|---------------------------------|---|------------------|------------------------------------|---|----------------------------|--|
| 2006 | No | | North Lee Historical Museum | This project will create a new destination on the Great River Road. The new North Lee County Historical Society building will house a transportation museum. The museum will include displays that tell the story of the various trails that intersect in Southern Iowa such as the Mormon Trail, Santa Fe Trail, and the Mississippi River Trail. Visitors will be able to view a 1867 Silsby Fire Pump and a 1969 Fire Truck. | Lee | Byway Facilities | \$1,014,300 | | | Interpretive Sites, Stories, and Venues | 14 | No | No | City of Fort Madison | Project Completed |
| 2006 | No | 11 | Center Expansion Project | This project will add 6,350 square feet to the existing interpretive center. This addition will provide 2,127 square feet for a multi fun- functional room for traveling and permanent exhibits & special events, 42 square feet for ADA restrooms, and 314 square feet for the Atrium/lobby all on the entrance level of the new addition. The lower level will provide for, 350 square feet for a hands on and exploratory lab for visitors and 1,365 square feet for additional exhibits & storage. Additional information about the expansion project for the interpretive center may viewed at www.minesofspain.org. | Dubuque | Byway Facilities | \$245,896 | | | Interpretive Sites, Stories, and Venues | 14 | No | No | Iowa DNR | Project Completed |

| Year | Funded? Yes/No | State Priority | Project Title | Project Description | County | Category of Eligible Work | Total Grant Request | Federal Funds Awarded | Core Management Direction | CMP Actions | CMP 14 Points | Application for Seed Grants? | Resubmission of Unfunded Project? | Partner Organization(s) | Project Updates provided by Mary Stahlhut, Scenic Byways Program Manager, Iowa DOT, 01-23-15 |
|------|-------------------|-------------------|------------------------|--|--------|---------------------------------|---------------------------|-----------------------------|---------------------------------|--|------------------|------------------------------------|---|--|--|
| 2006 | Yes | | Complex Restoration | This project is the first phase of the Fort Madison Atchison, Topeka and Santa Fe Passenger and Freight Complex restoration, a National Registered Historic District on the Great River Road. The first phase will include partial interior renovation of the depot. This will allow the relocation of the city AMTRAK Station to the mission revival style complex while still leaving interpretive space for the North Lee County Historical Museum. The depot will provide interpretive material to tell the salway played in the expansion of the nation. Additional displays will share the history of the area and will provide a location for scenic byway tourist information. | Lee | Resource Protection | \$320,000 | . , | Promotion and Interpretation | Protect Historical and Cultural Resources; Interpretive Sites, Stories, and Venues | 3, 14 | No | Νο | Southeast Iowa Regional Planning Commission, North Lee Historical Society, City of Fort Madison | Project Completed |

| Year | Funded? Yes/No | State Priority | Project Title | Project Description | County | Category of Eligible Work | Total Grant Request | Federal Funds Awarded | Core Management Direction | CMP Actions | CMP 14 Points | Application for Seed Grants? | Resubmission of Unfunded Project? | Partner Organization(s) | Project Updates provided by Mary Stahlhut, Scenic Byways Program Manager, Iowa DOT, 01-23-15 |
|------|-------------------|-------------------|---|---|-----------|---------------------------------|---------------------------|-----------------------------|--|--|------------------|------------------------------------|---|--|--|
| 2006 | Yes | | Guttenberg Riverfront Access & Interpretation Project Along the GRR Scenic Byway | The project will improve recreation in the Great River Road (GRR) Corridor by enhancing access to, and between, specific sites to maximize and increase leisure opportunities. It recognizes the need for connectivity between sites and implements a plan to take Guttenberg's many and varied resources and develop them into a cohesive experience. It improves parking, completes paving and creates links between existing recreational venues. It also develops and places interpretive and directional signage that mentally connects existing recreational venues and guides, directs and educates byway visitors from one site or experience to the next. | Clayton | Byway Facilities | \$316,500 | \$200,000 | Physical Improvements; Promotion and Interpretation | Wayshowing Components; Parking Areas and Access Points; Public Amenities; Integrated Information and Promotional Media; Interpretive Sites, Stories, and Venues | 14 | No | No | City of Guttenberg | Project Completed |
| 2006 | Yes | 3 | Muscatine Bike Trail Kiosk | This project involves construction of an informational kiosk in the City of Muscatine's Riverside Park to mark the intermodal crossroads of two national bike trails (the American Discovery and Mississippi River Trails), the Great River Road and the City's own bike trail network. The kiosk will include a digital display and a battery-powered bike pump, both powered by photovoltaic cells. Design of the kiosk will be similar to one that is currently in use at Muscatine High School and was funded through a previous lowa Department of Natural Resources grant. | Muscatine | Byway Facilities | \$10,000 | \$8,000 | Physical Improvements; Promotion and Interpretation | Public Amenities; Mississippi River Trail; Integrated Information and Promotional Media | 14 | No | No | City of Muscatine, Melon City Bike Club | Project Completed |

| Year | Funded? Yes/No | State Priority | Project Title | Project Description | County | Category of Eligible Work | Total Grant Request | Federal Funds Awarded | Core Management Direction | CMP Actions | CMP 14 Points | Application for Seed Grants? | Resubmission of Unfunded Project? | Partner Organization(s) | Project Updates provided by Mary Stahlhut, Scenic Byways Program Manager, Iowa DOT, 01-23-15 |
|------|-------------------|-------------------|-----------------|---|--------|---------------------------------|---------------------------|-----------------------------|---------------------------------|---|------------------|------------------------------------|---|--|--|
| 2006 | Yes | 1 | Road Seed Grant | This project will continue implementation of Corridor Management and Interpretive Master Plans for the Iowa Great River Road *Design and implement a website with interactive interpretive activities and virtual tour available on both Iowa and National websites *Coordinate and continue to implement elements of the Corridor Management and Interpretive Plans *Develop and design a Historical, Heritage and Cultural Directory for web and print *Print and distribute the Historical, Heritage and Cultural Directory *Commission members will attend the 2007 National Scenic Byways conference *Continue stakeholder communication efforts with local officials, community leaders and tourist destinations | | Corridor Management | \$31,250 | \$25,000 | Administrative Operations | Regional Stakeholder Communicatio ns; Regional Planning Forums; Commission Support | All | Yes | Νο | IA MRPC | Project Completed |
| 2006 | Yes | | Signage Program | This project will provide a high-quality wayfinding signage system for users of the multi-use RiverWay/Mississippi River Trail system along the Mississippi River in Bettendorf and Davenport, lowa. | | Access to Recreation | \$23,750 | \$19,000 | Physical Improvements | Wayshowing Components | 11 | No | No | City of Davenport, City of Bettendorf | Project Completed |

| Year | Funded? Yes/No | State Priority | Project Title | Project Description | County | Category of Eligible Work | Total Grant Request | Federal Funds Awarded | Core Management Direction | CMP Actions | CMP 14 Points | Application for Seed Grants? | Resubmission of Unfunded Project? | Partner Organization(s) | Project Updates provided by Mary Stahlhut, Scenic Byways Program Manager, Iowa DOT, 01-23-15 |
|------|-------------------|-------------------|---|---|-----------|---------------------------------|---------------------------|-----------------------------|--|---|------------------|------------------------------------|---|---|--|
| 2007 | Yes | | Bridge Tribute Plaza | This project will create a unique and intriguing riverfront destination for byway travelers. A plaza will be constructed as a tribute to the two historical bridges of Muscatine - the old High Bridge and the newer Norbert F. Beckey Bridge. Interpretive panels will provide interesting and educational information, along with historic facts, stories, pictures and poems. The plaza's artistic and functional design incorporates elements of the City's unique character. Other project amenities include sitting walls, a drinking fountain, a kiosk and intrinsic qualities such as, river vistas and easy access from the Great River Road making this a must-see byway attraction. | Muscatine | Byway Facilities | \$88,192 | \$70,552 | Physical Improvements; Promotion and Interpretation | Public Amenities; Interpretive Sites, Stories, and Venues | 14 | N/A | Νο | City of Muscatine | Project Completed |
| 2007 | Yes | | E.B. Lyons Interpretive Center Expansion Project | This Project will be a portion of an entire expansion project for the E.B. Lyons Interpretive Center. This portion of the Project will equal approximately 700 square feet of the total 6,300 square feet of renovation. This Project will include an entrance to the Center, welcome area, ADA compliant restrooms, courtyard and gazebo. The welcome area will include a large regional map of the area depicting the many diverse geographical features of the area. It will also provide maps to the hiking trails and landmarks located on the 1,300 acre recreation area. An audio visual component will be in place to assist the visitor in selecting specific areas of interest in the region. | Dubuque | Byway Facilities | \$229,000 | \$183,200 | Promotion and Interpretation | Interpretive Sites, Stories, and Venues | 14 | N/A | Νο | lowa DNR, The Friends of the Mines of Spain | Project Completed |

| Year | Funded? Yes/No | State Priority | Project Title | Project Description | County | Category of Eligible Work | Total Grant Request | Federal Funds Awarded | Core Management Direction | CMP Actions | CMP 14 Points | Application for Seed Grants? | Resubmission of Unfunded Project? | Partner Organization(s) | Project Updates provided by Mary Stahlhut, Scenic Byways Program Manager, Iowa DOT, 01-23-15 |
|------|-------------------|-------------------|--|---|--------|---------------------------------|---------------------------|-----------------------------|--|--|------------------|------------------------------------|---|---|--|
| 2007 | No | 8 | Fort Madison Historic Depot Complex Restoration | This project is the second phase of the Santa Fe Passenger and Freight Complex rehabilitation, a National Register Historic District on the Great River Road. This phase will renovate the Railway Expressway Agency Building (1926) and Santa Fe Freight Office Building (1930) as recommended by the Secretary of the Interior's Standards for Historic Rehabilitation. The project will restore the mission revival style complex and provide interpretive space for the North Lee County Historical Museum. The interpretive material will tell the story of transportation by river, rail, and road along the Mississippi River. | Lee | Resource Protection | \$289,000 | | Intrinsic Resource Conservation; Promotion and Interpretation | Protect Historical and Cultural Resources; Interpretive Sites, Stories, and Venues | 3, 14 | N/A | Yes | Southeast Iowa Regional Planning Commission, North Lee Historical Society, City of Fort Madison | Project Completed |
| 2007 | No | 7 | Langwood | The project will create a new destination for the byway traveler in a unique setting. The Louisa Interpretive Center will serve as a place for visitors to view exhibits and collect information about the area's cultural and natural resources associated with the Mississippi River. The center's design will incorporate the mound- building architecture of past Native American cultures of the area. Visitors will be drawn from the center to outdoor exhibits as well as to over 15,000 acres of public land located within a 10 minute drive of the center. This project will fund engineering; archeological and geotechnical studies; land acquisition and grading work for construction of the center. | Louisa | Byway Facilities | \$560,000 | | Promotion and Interpretation | Interpretive Sites, Stories, and Venues | 14 | N/A | No | Louisa County Conservation Board, Tri-Rivers Conservation Foundation, Office of the State Archaeologist | Project Completed |

| Yea | Funded? r Yes/No | State Priority | Project Title | Project Description | County | Category of Eligible Work | Total Grant Request | | Core Management Direction | CMP Actions | CMP 14 Points | for Seed Grants? | Resubmission of Unfunded Project? | Partner Organization(s) | Project Updates provided by Mary Stahlhut, Scenic Byways Program Manager, Iowa DOT, 01-23-15 |
|------|---------------------|-------------------|--|--|--------|---------------------------------|---------------------------|----------|---------------------------------|----------------------------|------------------|---------------------|---|---|--|
| 2007 | Yes | 10 | Trail Feasibility Study for Lee County | This project will enrich the byway experience by identifying a recreational trail route stemming from the Old Fort Madison Byway Interpretive Center (Attachment 2). The Mississippi River Road between Keokuk and Montrose is the only signed portion of the Mississippi River Trail in southern Iowa. To the north, the Great River Road follows divided four- lane Highway 61 - ideal for motorists but the high speeds and gravel shoulders are unsafe for bicycles. The proposed feasibility study is the next step in identifying a safe, off-road trail alignment to enrich the recreation and interpretive experience of 1.) Byway travelers; and 2.) cyclists following the Byway on the Mississippi River Trail. | Lee | Access to Recreation | \$64,663 | \$50,200 | Physical Improvements | Mississippi River Trail | 13 | N/A | No | Southeast Iowa Regional Planning Commission | Project Completed |

| Yea | Funded? Yes/No | State Priority | Project Title | Project Description | County | Category of Eligible Work | Total Grant Request | Federal Funds Awarded | Core Management Direction | CMP Actions | CMP 14 Points | for Seed Grants? | Resubmission of Unfunded Project? | Partner Organization(s) | Project Updates provided by Mary Stahlhut, Scenic Byways Program Manager, Iowa DOT, 01-23-15 |
|------|-------------------|-------------------|--|--|--------|---------------------------------|---------------------------|-----------------------------|--|--|------------------|---------------------|---|----------------------------|--|
| 2007 | Yes | | Mississippi GRR and MRT, Bettendorft, Iowa | This project will provide facilities and interpretive areas in Bettendorf, Iowa just off the Great River Road (GRR), on the Mississippi River Trail (MRT) and Mississippi River. Using the theme, "Live, Work and Play", three sites will be developed including interpretive kiosks about the history and settlements related to the River (live), River related industry (work), and River related recreation (play). The largest site, Mississippi Point, will include 3 covered picnic tables, a river observation deck and binoculars, potable water, waterless restroom and parking just 1600' from the GRR and on the MRT. The two remaining interpretive sites will be down river on the MRT spaced 4800' apart. | Scott | Byway Facilities | \$132,865 | | Physical Improvements; Promotion and Interpretation | Mississippi River Trail; Interpretive Sites, Stories, and Venues | 14 | N/A | No | City of Bettendorf | Project Completed |

| Year | Funded? Yes/No | State Priority | Project Title | Project Description | County | Category of Eligible Work | Total Grant Request | Federal Funds Awarded | Core Management Direction | CMP Actions | CMP 14 Points | Application for Seed Grants? | Resubmission of Unfunded Project? | Partner Organization(s) | Project Updates provided by Mary Stahlhut, Scenic Byways Program Manager, Iowa DOT, 01-23-15 |
|------|-------------------|-------------------|--|---|---------|---------------------------------|---------------------------|-----------------------------|--|--|------------------|------------------------------------|---|---|--|
| 2007 | No | 11 | Mississippi River Eco Tourism Center | This project will construct the Mississippi River Eco Tourism Center, an environmental education and visitors center. The education about, and history of the Mississippi River and all the life that it supports draws tourists from all over the country and the world. The state of the art Eco Tourism Center will educate and entertain tourists, families, schools and others and encourage them to explore our Great River Road and Mississippi River heritage. Exhibits will include a 5,000 gallon aquarium, displays on the river ecosystem and Great River Road history, and the many human uses of the river as a starting point for naturalist guided river cruises. | Clinton | Byway Facilities | \$811,200 | | Promotion and Interpretation | Interpretive Sites, Stories, and Venues | | N/A | No | Clinton County Conservation Board, Clinton County Conservation Foundation | Project Completed |
| 2007 | No | 13 | Union Station Visitors Center | This project will enliven a historically significant riverfront structure by improving the appearance and function of the facility as well as housing new community, commercial, and tourism-oriented activities. Union Station will also recognize the important contributions rail service played in our community through interpretive displays. | Scott | Byway Facilities | \$340,000 | | Promotion and Interpretation; Intrinsic Resource Conservation | Interpretive Sites, Stories, and Venues; Integrated Information and Promotional Media; Protect Historical and Cultural Resources | 3, 14 | N/A | No | City of Davenport | Project Completed |

| Yea | Funded? Yes/No | State Priority | Project Title | Project Description | County | Category of Eligible Work | Total Grant Request | Federal Funds Awarded | Core Management Direction | CMP Actions | CMP 14 Points | for Seed Grants? | Resubmission of Unfunded Project? | Partner Organization(s) | Project Updates provided by Mary Stahlhut, Scenic Byways Program Manager, Iowa DOT, 01-23-15 |
|------|-------------------|-------------------|---------------|---|--------|---------------------------------|---------------------------|-----------------------------|---|--|------------------|---------------------|---|---------------------------------------|--|
| 2008 | Yes | | Project | This project will restore and preserve the George M. Verity, a steam powered stern wheel towboat. Built in 1927 with federal funding, she was constructed for the purpose of promoting the expansion of water-borne trade on the upper Mississippi River. Retired in 1960, she has operated as a historic museum and interpretative center since 1961. In 1989, the Verity was designated a National Historic Landmark. Today Historic Landmark. Today the Verity is owned by the City of Keokuk and is maintained and operated by a volunteer organization—the George M. verity Commission. The Commission is dedicated maintaining the vessel as a cultural resource especially for Great River Road Scenic Byway travelers. | Lee | Byway Facilities | \$222,200 | . , | Interpretation; Intrinsic Resource Conservation | Protect Historical and Cultural Resources; Interpretive Sites, Stories, and Venues | 3, 14 | N/A | No | George M. Verity Museum Commission | Project Completed |

| Year | Funded? Yes/No | State Priority | Project Title | Project Description | County | Category of Eligible Work | Total Grant Request | Federal Funds Awarded | Core Management Direction | CMP Actions | CMP 14 Points | Application for Seed Grants? | Resubmission of Unfunded Project? | Partner Organization(s) | Project Updates provided by Mary Stahlhut, Scenic Byways Program Manager, Iowa DOT, 01-23-15 |
|------|-------------------|-------------------|---------------------------------|--|--------|---------------------------------|---------------------------|-----------------------------|--|--|------------------|------------------------------------|---|------------------------------|--|
| 2008 | Yes | | at Montrose Pavilion Project | This project will include the renovation of an old farm elevator storage building on the grounds of Montrose Riverfront, Inc. Museum and Market complex. This three season facility is designed to showcase the Upper Mississippi River's Migratory Flyway. A wrought iron fence will be installed parallel to the railroad tracks to ensure the safety of Byway travelers. Landscaping elements will integrate it into the existing complex. Additional parking will be provided. The installation of a 4-ton HVAC cooling/heating unit and air handler to accommodate the additional 1,600 square feet of new space would complete the renovation of the Hunold Heritage Center. | Lee | Byway Facilities | \$90,600 | | Promotion and Interpretation; Intrinsic Resource Conservation | Protect Historical and Cultural Resources; Interpretive Sites, Stories, and Venues | 3, 14 | N/A | No | Montrose Riverfront, Inc. | Project Completed |

| Year | Funded? Yes/No | State Priority | Project Title | Project Description | County | Category of Eligible Work | Total Grant Request | Federal Funds Awarded | Core Management Direction | CMP Actions | CMP 14 Points | Application for Seed Grants? | Resubmission of Unfunded Project? | Partner Organization(s) | Project Updates provided by Mary Stahlhut, Scenic Byways Program Manager, Iowa DOT, 01-23-15 |
|------|-------------------|-------------------|------------------|---|---------|---------------------------------|---------------------------|-----------------------------|--|---|------------------|------------------------------------|---|--|--|
| 2008 | Yes | | Great River Road | The project will create a new destination for the byway traveler in a unique setting. The Louisa Interpretive Center will serve as a place for visitors to view exhibits and collect information about the area's cultural and natural resources associated with the Mississippi River. The center's design will incorporate the mound- building architecture of past Native American cultures of the area. Visitors will be drawn from the center to outdoor exhibits as well as to 15,000+ acres of public land located within a 10 minute drive of the center. This project will fund engineering; archaeological and geotechnical studies; land acquisition, grading work and LEED certification. | Louisa | Byway Facilities | \$720,000 | \$576,000 | Promotion and Interpretation | Interpretive Sites, Stories, and Venues | 14 | N/A | Yes | Tri-Rivers Conservation Foundation | Project Completed |
| 2008 | Yes | 5 | | This project will provide a distinct interpretation and wildlife observation and photography experience along both the lowa Great River Road National Scenic Byway (Byway) and the Upper Mississippi River National Wildlife and Fish Refuge (Refuge). Located on the Refuge, this project will provide the traveler the opportunity to experience the natural, wild character of a Mississippi River valley bluff-top, while gazing upon the magnificent Refuge and Mississippi River valley below. This project includes an observation deck, accessible trail, and interpretive signs. | Clayton | Byway Facilities | \$132,000 | \$96,000 | Physical Improvements; Promotion and Interpretation | Scenic Overlooks; Public Amenities; Interpretive Sites, Stories, and Venues | 14 | N/A | No | USFWS, Friends Groups | Project Completed |

| Year | Funded? Yes/No | State Priority | Project Title | | County | Category of Eligible Work | Total Grant Request | Federal Funds Awarded | Core Management Direction | CMP Actions | CMP 14 Points | for Seed Grants? | Resubmission of Unfunded Project? | Partner Organization(s) | Project Updates provided by Mary Stahlhut, Scenic Byways Program Manager, Iowa DOT, 01-23-15 |
|------|-------------------|-------------------|--------------------------|---|-----------|---------------------------------|---------------------------|-----------------------------|---------------------------------|----------------------------|------------------|---------------------|---|--|--|
| 2009 | No | | Scenic MRT Bike Trail | This project will complete the addition of paved shoulders to County X52 on the Great River Road. It will benefit the communities of Lansing and Harpers Ferry by providing tourism, recreational and educational connections. It will also increase tourism expenditures. The shoulders will provide a safe route for bikers and vehicles with a pull off. The route will provide spectacular views of the Mississippi River which provides the visitor an unique experience. This portion will continue the county's and state's plans of the greater Mississippi River Trail system initiative. The project will also provide residents the recreational opportunities needed to maintain and increase wellness. | Allamakee | Byway Facilities | \$3,253,600 | | Physical Improvements | Mississippi River Trail | 13 | N/A | No | Allamakee County Economic Development, Allamakee County Engineer | Project Completed |

| Year | Funded? Yes/No | State Priority | Project Title | Project Description | County | Category of Eligible Work | Total Grant Request | Federal Funds Awarded | Core Management Direction | CMP Actions | CMP 14 Points | Application for Seed Grants? | Resubmission of Unfunded Project? | Partner Organization(s) | Project Updates provided by Mary Stahlhut, Scenic Byways Program Manager, Iowa DOT, 01-23-15 |
|------|-------------------|-------------------|--|--|--------|---------------------------------|---------------------------|-----------------------------|--|---|------------------|------------------------------------|---|--|--|
| 2009 | No | 15 | Riverfront Development Project | The project will provide the Byway traveler with two new opportunities to enjoy the Great River Road experience. The project activities include the placement of an observation area including paved parking area with informational kiosk and entrance signage at the junction of the Mississippi River Road (Great River Road) and Athens Avenue. The development of an interpretive center is proposed for the riverfront area south of the US 136 bridge. The project includes the design of an interpretive center that will be the centerpiece of the Keokuk's riverfront development which will offer the Byways traveler experiences found nowhere else along the Great River Road. | Lee | Byway Facilities | \$372,000 | | Physical Improvements; Promotion and Interpretation | Scenic Overlooks; Public Amenities; Interpretive Sites, Stories, and Venues | 14 | N/A | No | City of Keokuk, Southside Boat Club | Project Completed |
| 2009 | No | 17 | Jack Creek Slough Development Project (Montrose) | This project will offer the byway traveler an unique opportunity to experience the Mississippi River by taking a "marsh walk" on the Jack Creek Slough. The project was identified in the concept plan developed through the community's participation in Iowa's Living Roadways Community Visioning Program and the Master Plan produced with a National Scenic Byways grant. The City will purchase Jack Creek Slough and construct a Marsh Walk through the area. | Lee | Byway Facilities | \$536,000 | | Physical Improvements | Scenic Overlooks; Public Amenities | 14 | N/A | No | City of Montrose | Project Completed |

| Year | Funded? Yes/No | State Priority | Project Title | Project Description | County | Category of Eligible Work | Total Grant Request | Federal Funds Awarded | Core Management Direction | CMP Actions | CMP 14 Points | Application for Seed Grants? | Resubmission of Unfunded Project? | Partner Organization(s) | Project Updates provided by Mary Stahlhut, Scenic Byways Program Manager, Iowa DOT, 01-23-15 |
|------|-------------------|-------------------|--|---|---------|---------------------------------|---------------------------|-----------------------------|--|--|------------------|------------------------------------|---|--|--|
| 2009 | Yes | 11 | | This project will construct the Mississippi River Eco Tourism Center, a visitors and environmental education center. The education about, and history of the Mississippi River and all the life that it supports draws tourists from all over the country and the world. The state of the art Eco Tourism Center will educate and entertain tourists, families, schools and others and encourage them to explore our Great River Road and Mississippi River heritage. Exhibits will include a 5,000 gallon aquarium, displays on the river ecosystem and wildlife, local river and Great River Road history, and the many human uses of the river as well as a starting point for naturalist guided river cruises. | Clinton | Byway Facilities | \$1,266,683 | \$760,007 | Promotion and Interpretation | Interpretive Sites, Stories, and Venues | 14 | N/A | Yes | Clinton County Conservation Foundation | Project Completed |
| 2009 | No | 14 | Preservation and Improvement of Old Fort Madison | This project will renovate Old Fort Madison's factory building, which today acts as our gift shop and welcome center. | Lee | Byway Facilities | \$90,000 | | Intrinsic Resource Conservation; Promotion and Interpretation | Protect Historical and Cultural Resources; Interpretive Sites, Stories, and Venues | 3, 14 | N/A | No | | Project Completed |
| 2009 | No | 16 | Santa Fe Depot Project | This project will construct a rail passenger platform enabling the reuse of the historic Santa Fe Depot as a modern passenger rail station. In addition, it will rehabilitate the buildings and artifacts around and within the buildings. | Lee | Byway Facilities | \$1,563,298 | | Physical Improvements; Intrinsic Resource Conservation | Public Amenities; Community Entries; Protect Historical and Cultural Resources | 3 | N/A | Yes | City of Fort Madison | Project Completed |

| Year | Funded? Yes/No | State Priority | Project Title | | County | Category of Eligible Work | Total Grant Request | Core Management Direction | CMP Actions | CMP 14 Points | for Seed Grants? | Resubmission of Unfunded Project? | Partner Organization(s) | Project Updates provided by Mary Stahlhut, Scenic Byways Program Manager, Iowa DOT, 01-23-15 |
|------|-------------------|-------------------|---|--|------------|---------------------------------|---------------------------|------------------------------------|--|------------------|---------------------|---|-----------------------------------|--|
| 2010 | No | | Interpretive Center: Acquiring a Byways Treasure | Pursue corridor resource protection and future environmental interpretation with the acquisition and conservation of a unique 235-acre property near the Mississippi River. Over 70 feet of elevation change occur between the tops of the bluffs and the lowland areas. It is deserving of protection because of its potential for wetland and prairie restoration, and the educational opportunities therein. The property will be the location of the future Leopold Interpretive Center. The property already has a conservation plan and a master plan from the Crapo Park Foundation to locate the Center on the parcel. The foundation received funds from Scenic Byways to conduct a master plan for the Center. | Des Moines | Resource Protection | \$729,900 | Intrinsic Resource Conservation | Protect Historical and Cultural Resources | 3 | N/A | No | Des Moines County Conservation | Project Completed |

| Year | Funded? Yes/No | State Priority | Project Title | Project Description | County | Category of Eligible Work | Total Grant Request | Federal Funds Awarded | Core Management Direction | CMP Actions | CMP 14 Points | Application for Seed Grants? | Resubmission of Unfunded Project? | Partner Organization(s) | Project Updates provided by Mary Stahlhut, Scenic Byways Program Manager, Iowa DOT, 01-23-15 |
|------|-------------------|-------------------|--------------------------|---|--------|---------------------------------|---------------------------|-----------------------------|--|---|------------------|------------------------------------|---|--|--|
| 2010 | No | 17 | Scenic MRT Bike Trail | This project will complete the addition of paved shoulders to County X52 on the Great River Road. It will benefit the communities of Allamakee County, specifically Lansing, by providing tourism, recreational and educational connections. The extended shoulders will provide a safe route for bicyclists. The route will provide spectacular views of the Mississippi River which provides the visitor an unique experience. This portion vill continue Allamakee County's and the State of Iowa's plans of the greater Mississippi River Trail system initiative. The project will also provide individuals the recreational opportunities needed to maintain and increase wellness. | | Byway Facilities | \$909,100 | | Physical Improvements | Mississippi River Trail | 13 | N/A | Yes | Allamakee County Board of Supervisors | Project Completed |
| 2010 | No | 16 | | The project will provide, through the preparation of a Master Design and Engineering Plan for the Keokuk Riverfront, a destination that will strengthen the entire Byway experience. Building on its Phase I planning process, Keokuk is taking the next step to being the gateway showcase for Iowa's Great River Road. The critical mass of the amenities and experiences will attract visitors by rail, water, and bicycle to the Great River Road. The opportunity for all of these modes will be connected and enhanced during the full development of Phase 2 planning of the Keokuk Riverfront Development Project. | Lee | Byway Facilities | \$167,000 | | Physical Improvements; Promotion and Interpretation | Scenic Overlooks; Public Amenities; Interpretive Sites, Stories, and Venues | 14 | N/A | Νο | City of Keokuk | Project Completed |

| Year | Funded? Yes/No | State Priority | Project Title | Project Description | County | Category of Eligible Work | Total Grant Request | Federal Funds Awarded | Core Management Direction | CMP Actions | CMP 14 Points | Application for Seed Grants? | Resubmission of Unfunded Project? | Partner Organization(s) | Project Updates provided by Mary Stahlhut, Scenic Byways Program Manager, Iowa DOT, 01-23-15 |
|------|-------------------|-------------------|--|---|---------|---------------------------------|---------------------------|-----------------------------|---------------------------------|---|------------------|------------------------------------|---|---|--|
| 2010 | Yes | | Great River Road National Scenic Byway Orientation Center | This project will provide a Great River Road Byway Facility – a Visitor Orientation Center and a River Overlook. It will raise awareness for the preservation and enjoyment of the intrinsic qualities of the Great River Road. It provides a unique central orientation which allows Byway travelers to identify key interpretive centers up and down the Great River Road. It also provides a free stop at the very door to the award winning National Mississippi River Museum & Aquarium, and the new Great Rivers Center opening in 2010. | Dubuque | Byway Facilities | \$908,815 | \$450,000 | Promotion and Interpretation | Interpretive Sites, Stories, and Venues | 14 | N/A | Νο | Dubuque County Historical Society | Project Completed |
| 2010 | No | 20 | | This project will offer travelers the opportunity to have access to the Mississippi River directly from US Highway 61 and to adjacent areas by providing a shelter facility, an observation tower and wading pond. The added facilities will entice the byway traveler to visit this unique area that lies close to the Mississippi River and highlights many of the areas natural wonders. These site enhancements are the first step in creating a local conservation education center combined with the local health department to demonstrate to byway travelers the health benefits that outdoor activities can provide the byway traveler. | Lee | Access to Recreation | \$151,240 | | Physical Improvements | Scenic Overlooks; Public Amenities | 14 | N/A | No | Three Rivers Conservation Foundation, Lee County Conservation Board | Project Completed |

| Year | Funded? Yes/No | State Priority | Project Title | Project Description | County | Category of Eligible Work | Total Grant Request | Federal Funds Awarded | Core Management Direction | CMP Actions | CMP 14 Points | Application for Seed Grants? | Resubmission of Unfunded Project? | Partner Organization(s) | Project Updates provided by Mary Stahlhut, Scenic Byways Program Manager, Iowa DOT, 01-23-15 |
|------|-------------------|-------------------|--|---|--------|---------------------------------|---------------------------|-----------------------------|---|--|------------------|------------------------------------|---|---|--|
| 2010 | Yes | | Iowa Great River Road Corridor Management Plan Update | The project will literally draw the next decade's roadmap for the Iowa Great River Road National Scenic Byway by detailing the necessary steps to continue the great achievements it has seen in the past. It will detail the protection of its Mississippi River-based intrinsic resources; tell vital and fascinating stories; and deliver high-quality visitor experiences for local residents and travelers alike. Numerous public and private organizations and others will contribute knowledge, perspectives and wisdom to an intensive two-year multi- jurisdictional regional planning project for the effective stewardship for the "Grandfather of all Byways" set beside the mighty Mississippi River. | All | Corridor Management | \$325,000 | \$260,000 | Administrative Operations | Regional Stakeholder Communicatio ns; Regional Planning Forums; Key Indicators; National Mississippi River Parkway Commission; Iowa Byways Program; Federal and State Agency Engagement; Non-profit and Corporate Engagement | All | N/A | No | Iowa Mississippi River Parkway Commission | Completion date June 31, 2015 |
| 2010 | No | 19 | Montrose Berry Shed Renovation | This project will improve facilities concurrent with the ongoing implementation of the Master Plan for the riverfront at Montrose, IA. Renovation of the historic Berry Shed and attached warehouse will continue improvements previously made to the grounds of Montrose Riverfront, Inc. (MRI) and provide space for interpretive information depicting the connection between the history of Montrose and the Mississippi River. This project is the next piece of the puzzle in uniting the existing buildings on the grounds of MRI around a cohesive theme, emphasizing our unique place on the Mississippi River. | Lee | Byway Facilities | \$124,100 | | Intrinsic Resource Protection; Promotion and Interpretation | Protect Historical and Cultural Resources; Interpretive Sites, Stories, and Venues | 3, 14 | N/A | Νο | Montrose Riverfront, Inc. | Project Completed |

| Year | Funded? Yes/No | State Priority | Project Title | Project Description | County | Category of Eligible Work | Total Grant Request | Federal Funds Awarded | Core Management Direction | CMP Actions | CMP 14 Points | for Seed Grants? | Resubmission of Unfunded Project? | Partner Organization(s) | Project Updates provided by Mary Stahlhut, Scenic Byways Program Manager, Iowa DOT, 01-23-15 |
|------|-------------------|-------------------|--|---|--------|---------------------------------|---------------------------|-----------------------------|---------------------------------|---|------------------|---------------------|---|----------------------------|--|
| 2010 | No | | The Sawmill Museum - Permanent Exhibits | This project will build a world class historical and environmental center in Clinton, Iowa. Our project focuses on the rich history of Clinton as a national lumber center from 1850- 1900. We explore the Great Northwoods, the lumberjack experience, the importance of the Mississippi in shipping, the entrepreneurs who built the lumber industry as well as the immigrants and workers that labored at the mills. We examine the importance that the railroads played in distributing Clinton's lumber and finally, we explore the environmental impacts of the clear-cutting past. We look at the lessons learned from history and we explore the modern day politics, policies, science and technologies that affect our forest. | | Byway Facilities | | | Promotion and Interpretation | Interpretive Sites, Stories, and Venues | 14 | N/A | No | The Sawmill Museum | Project Completed |

| Year | Funded? Yes/No | State Priority | Project Title | Project Description | County | Category of Eligible Work | Total Grant Request | Federal Funds Awarded | | CMP Actions | CMP 14 Points | for Seed Grants? | Resubmission of Unfunded Project? | Partner Organization(s) | Project Updates provided by Mary Stahlhut, Scenic Byways Program Manager, Iowa DOT, 01-23-15 |
|------|-------------------|-------------------|---|--|------------|---------------------------------|---------------------------|-----------------------------|--|--|------------------|---------------------|---|-----------------------------------|--|
| 2011 | Yes | | Interpretive Center: Preserving a Local Legacy | Pursue corridor resource protection and future environmental interpretation by acquiring and preserving a truly unique 235-acre property in southeast lowa. Over 70 feet of elevation change occur on this parcel from the tops of the bluffs to the lowland areas that flank Flint River. It is deserving of protection because of its potential for wetland and prairie restoration, and the educational opportunities that those activities would create. The property is also significant because it is the future home of the Aldo Leopold Interpretive Center, honoring the Burlington native and nationally renown conservationist. The property has a conservation master plan, paid for by a scenic byways grant. | Des Moines | Resource Protection | \$729,900 | \$365,000 | Conservation; Promotion and Interpretation | Protect Historical and Cultural Resources; Interpretive Sites, Stories, and Venues | 3 | N/A | | Des Moines County Conservation | This land acquisition only grant has been fully authorized. It had been started as land deed + an easement section + wetlands work. The scope was narrowed to help ensure timely clearance. The land transfer is still expected to go through this month. It is now fully funded with the addition of a DNR grant. Clearances were complicated and negotiated through DOT Right of Way and DNR in late fall. |

| Year | | State Priority | Project Title | , , | County | Category of Eligible Work | Total Grant Request | Federal Funds Awarded | Core Management Direction | CMP Actions | CMP 14 Points | for Seed Grants? | Resubmission of Unfunded Project? | Partner Organization(s) | Project Updates provided by Mary Stahlhut, Scenic Byways Program Manager, Iowa DOT, 01-23-15 |
|------|-----|-------------------|---------------|--|---------|---------------------------------|---------------------------|-----------------------------|---------------------------------|----------------------------|------------------|---------------------|---|----------------------------|---|
| 2011 | Yes | 5 | | This project will create a unique Byway facility, converting an onstreet bike route to a 1 mile offroad bike/hike trail section of the national Mississippi River Trail (MRT) through Dubuque. The project will be in a linear park along the restored Bee Branch Creek. The project will serve as a focal point of aesthetics, environmental education, outdoor recreation, and cultural interpretation for the Byway traveler. The Bee Branch Creek MRT Route will incorporate bike/hike trails, lighting, benches, trees, sustainable landscaping, and parking, a bike/pedestrian bridge over the creek, a waterfall overlook, an amphitheater /outdoor classroom, and a railroad underpass for connections to tri-state trail. | Dubuque | Byway Facilities | \$6,594,520 | \$1,000,000 | Physical Improvements | Mississippi River Trail | 13 | N/A | No | City of Dubuque | This Mississippi River Trail project sits in the middle of a much larger flood mitigation project in Dubuque. The NSB grant is for construction only, but all the plans still need to go through clearances. We received FHWA approval 1/13 THIS MONTH to narrow the scope of work for this grant to "trail – related" pieces of the project that will be ready to let before the NSB grant deadline. We are waiting for the city to submit a revised Concept Statement to send through the clearance process. That is promised for next week. |

| Year | Funded? Yes/No | State Priority | Project Title | Project Description | County | Category of Eligible Work | Total Grant Request | Federal Funds Awarded | Core Management Direction | CMP Actions | CMP 14 Points | Application for Seed Grants? | Resubmission of Unfunded Project? | Partner Organization(s) | Project Updates provided by Mary Stahlhut, Scenic Byways Program Manager, Iowa DOT, 01-23-15 |
|------|-------------------|-------------------|---|--|--------|---------------------------------|---------------------------|-----------------------------|--|---|------------------|------------------------------------|---|--|--|
| 2011 | Yes | 1 | Outdoor Exhibit and Rest Area at Louisa Interpretive Center | This project will provide a rest stop and interpretive information to the Great River Road traveler. At the site of the future Louisa Interpretive Center, a trail, footbridges and interpretive panels will be constructed. The trail and footbridges will give visitors a close look at a wetland, without getting their feet wet. The panels will provide visitors with information about wetlands helping them understand the importance of these ecosystems to the Mississippi River basin. Brochures with information about other wetlands in the vicinity will be developed and placed on-site, encouraging travelers to explore those areas as well. Additional brochures will explain future site development. | Louisa | Byway Facilities | \$200,000 | \$160,000 | Physical Improvements; Promotion and Interpretation | Public Amenities; Interpretive Sites, Stories, and Venues | 14 | N/A | Νο | Louisa County Conservation Board, Tri-Rivers Conservation Foundation | This Great River Road project in jeopardy is in Louisa County where they "disturbed" the site. This is between the Feds and the Locals. The locals have not taken steps to have the needed archeology study done for the feds. They don't have the \$\$ and finally applied for a grant for archeology in December. They need to do the study, get Fed clearance and then get the grant obligated for construction by August to ensure funds by the September 31 deadline. |
| 2011 | No | | Live, Work and Play Interpretive Artwork on the GRR and MRT | The project will enhance the 2007 Live, Work and Play themed project by adding environmental, cultural and historical interpretive sculptures and informational elements at the byway facility locations along the lowa Great River Road. The "River Spirit" scupiture of a blue heron is an example of how local and twill be incorporated along the byway to interpret intrinsic environmental qualities of the byway and adjacent Mississippi River flyway. | Scott | Interpretive Information | \$23,800 | | Promotion and Interpretation; Physical Improvements | Interpretive Sites, Stories, and Venues; Integrated Information and Promotional Media; Public Amenities | 14 | N/A | No | City of Bettendorf | Project Completed |

| Yea | Funded? Yes/No | State Priority | Project Title | Project Description | County | Category of Eligible Work | Total Grant Request | Federal Funds Awarded | Core Management Direction | CMP Actions | CMP 14 Points | for Seed Grants? | Resubmission of Unfunded Project? | Partner Organization(s) | Project Updates provided by Mary Stahlhut, Scenic Byways Program Manager, Iowa DOT, 01-23-15 |
|------|-------------------|-------------------|---------------------------------------|--|--------|---------------------------------|---------------------------|-----------------------------|---------------------------------|----------------------------|------------------|---------------------|---|---|--|
| 2011 | No | 8 | Great River Road - Shoulder Paving | This project will provide improved bicycle access along the Great River Road. Currently the route is a low traffic road with about 410 vehicles per day. The road is concrete pavement with granular shoulders. A grade and pave project will convert the final three miles of granular surfacing to pavement by the Fall of 2011. It is anticipated that traffic volumes will increase once there is a fully paved roadway. The proposed project will consist of paving a roadway shoulder to provide smooth travel space for bicycling. The shoulder paving will provide a reasonably safe area for bicyclists to ride outside of the stream of high-speed vehicles and the turbulence caused by passing trucks. | Louisa | Byway Facilities | \$1,755,000 | | | Mississippi River Trail | 13 | N/A | No | Louisa County Engineer's Office, IDOT | Project Completed |

| Year | Funded? Yes/No | State Priority | Project Title | Project Description | County | Category of Eligible Work | Total Grant Request | Federal Funds Awarded | Core Management Direction | CMP Actions | CMP 14 Points | Application for Seed Grants? | Resubmission of Unfunded Project? | Partner Organization(s) | Project Updates provided by Mary Stahlhut, Scenic Byways Program Manager, Iowa DOT, 01-23-15 |
|------|-------------------|-------------------|---------------|--|---------|---------------------------------|---------------------------|-----------------------------|---------------------------------|---|------------------|------------------------------------|---|------------------------------|--|
| 2011 | No | 6 | | This project will be a 2 1/2 story tree tower, with an elevator and staircase that will take byway vistors up to the top to a lookout platform, with scenic views of the Mississippi River, and view of our neighboring city, Fulton, Illinois and their city attraction, the Dutch Windmill. The Tree Tower will be part of the 3 acre Sawmill Park that will be open to the public. The park is a green space along the Mississippi River that the community and the byway traveler can come to relax or take a stroll on the River Walking Path. The visitor will have many options to miny the museum's exhibits and to take in the breath taking view of the Mississippi River. | Clinton | Byway Facilities | \$941,000 | | Promotion and Interpretation | Interpretive Sites, Stories, and Venues | 14 | N/A | Νο | The Midwest Lumber Museum | Project Completed |

| Ye | ar ۱ | unded? Yes/No | State Priority | Project Title | Project Description | County | Category of Eligible Work | Total Grant Request | Federal Funds Awarded | Core Management Direction | CMP Actions | CMP 14 Points | for Seed Grants? | Resubmission of Unfunded Project? | Partner Organization(s) | Project Updates provided by Mary Stahlhut, Scenic Byways Program Manager, Iowa DOT, 01-23-15 |
|-----|------|------------------|-------------------|--|---------------------|---------|---------------------------------|---------------------------|-----------------------------|---------------------------------|---|------------------|---------------------|---|--------------------------------------|--|
| 201 | 2 | No | | Product: Working Toward Sustainable Iowa Great River Road Interpretive Centers and Audiences | | Dubuque | Interpretive Information | \$172,000 | | | Interpretive Sites, Stories, and Venues | 14 | N/A | No | Dubuque County Historical Society | Project Completed |

| Year | Funded? Yes/No | State Priority | Project Title | Project Description | County | Category of Eligible Work | Total Grant Request | Federal Funds Awarded | Core Management Direction | CMP Actions | CMP 14 Points | Application for Seed Grants? | Resubmission of Unfunded Project? | Partner Organization(s) | Project Updates provided by Mary Stahlhut, Scenic Byways Program Manager, Iowa DOT, 01-23-15 |
|------|-------------------|-------------------|---|---|-----------|---------------------------------|---------------------------|-----------------------------|---------------------------------|---|------------------|------------------------------------|---|----------------------------|---|
| 2012 | Yes | | and Driftless Area Byway Interpretive Facility | This project will develop a new 10,000 square foot interpretive center with traveler amenities on the Great River Road National Scenic Byway overlooking the Mississippi River Valley at the byway community of Lansing, lowa. The facility will provide a place for visitors to view exhibits, comprehensive interpretive information, displays, programs and receive basic services along a section of the byway that is miles from the nearest interpretive opportunity. It will also serve the byway visitor traveling the Driftless Area State Scenic Byway, which intersects the Great River Road in Lansing and currently has no interpretive infrastructure or byway facilities. | Allamakee | Byway Facilities | \$2,724,037 | \$1,361,400 | | Interpretive Sites, Stories, and Venues | 14 | N/A | No | | January 15th: final public meeting to provide interpretive design input. The consultant plans to finish plans in February and aims for a March/April LOCAL letting. When the county accepts the contract, the federal authorization of funds will occur. There is a change from onsite sanitation to hooking up to the city instead. Plans will be reviewed by DOT and need a final clearance for environmental and archeological considerations. The county assures me that they have all the other clearances lined up with no complications expected. |

| Yea | Funded? r Yes/No | State Priority | Project Title | Project Description | County | Category of Eligible Work | Total Grant Request | Federal Funds Awarded | Core Management Direction | CMP Actions | CMP 14 Points | Application for Seed Grants? | Resubmission of Unfunded Project? | Partner Organization(s) | Project Updates provided by Mary Stahlhut, Scenic Byways Program Manager, Iowa DOT, 01-23-15 |
|------|---------------------|-------------------|---------------------------------------|---|---------|---------------------------------|---------------------------|-----------------------------|--|---|------------------|------------------------------------|---|----------------------------|--|
| 2012 | Yes | 11 | & Boardwalk Enhancement Project | This project will renovate the Marquette-Joliet Bridge scenic overlook observation deck and construct a new boardwalk extending into the Mississippi River. Improvements and construction of the byway- related facilities will provide the visitor with ample viewing opportunities from two new and improved viewpoints. Interpretive panels will be constructed of long lasting weatherproof resins to educate the visitor about the area's natural features and byway resources. | Clayton | Byway Facilities | \$416,000 | \$332,800 | Physical Improvements; Promotion and Interpretation | Scenic Overlooks; Public Amenities; Interpretive Sites, Stories, and Venues | 14 | N/A | Νο | City of Marquette | This project finally received the 404 environmental permit. It went to DOT letting, but Marquette rejected the one bid they received just before their 30 day consideration period (in December). The price estimate was low – the over cost estimate items (as I recall) were mostly in the steel + aluminum. They submitted revised plans and cost estimates 12/17. We immediately turned it around to go back into the letting cycle. It is in queue to go through DOT letting again on 2/17 – hopefully receiving more bids and maybe a better price. This project has taken allot of extra tending and discussions with FHWA to consider options to split it or not. It should be in construction phase for the coming building season. The FHWA authorization for the Construction portion of the grant will occur when the construction contract is approved and signed. |

| Year | Funded? Yes/No | State Priority | Project Title | | County | Category of Eligible Work | Total Grant Request | Core Management Direction | CMP Actions | CMP 14 Points | for Seed Grants? | Resubmission of Unfunded Project? | Partner Organization(s) | Project Updates provided by Mary Stahlhut, Scenic Byways Program Manager, Iowa DOT, 01-23-15 |
|------|-------------------|-------------------|-------------------------------------|--|--------|---------------------------------|---------------------------|---------------------------------|---|------------------|---------------------|---|----------------------------|--|
| 2012 | No | | Midwest Lumber Museum's Facility | Improve the Midwest Lumber Museum's facilities as a part of its ongoing plan to create an exceptional facility that educates travelers about the socio-economic, technological and environmental impact of the lumber industry on the cities and towns along the Great River Road Corridor as well as nationally. This project is Phase II in the Midwest Lumber Museum's Permanent Exhibit Plan and will create an interactive exhibit called "The Lumber Industry's Legacy" which focuses on the environmental impacts of the lumber industry's resource management policies and practices. This project will create approximately 40 jobs in the design, development, construction and installation of the exhibit. | | Byway Facilities | \$982,357 | Promotion and Interpretation | Interpretive Sites, Stories, and Venues | 14 | N/A | No | Midwest Lumber Museum | Project Completed |

| Yea | Funded? Yes/No | State Priority | Project Title | Project Description | County | Category of Eligible Work | Total Grant Request | Federal Funds Awarded | Core Management Direction | CMP Actions | CMP 14 Points | Application for Seed Grants? | Resubmission of Unfunded Project? | Partner Organization(s) | Project Updates provided by Mary Stahlhut, Scenic Byways Program Manager, Iowa DOT, 01-23-15 |
|------|-------------------|-------------------|---|--|--------|---------------------------------|---------------------------|-----------------------------|---------------------------------|--------------------------|------------------|------------------------------------|---|----------------------------|--|
| 2012 | Yes | | Scenic Byway Signage Program Implementation | This project will allow the lowa Department of Transportation to implement proven and effective wayshowing components for the Iowa Great River Road National Scenic Byway. Approximately 738 byway route guide sign assemblies and byway entrance signs will be fabricated and installed in the public rights-of-way of the 328-mile Iowa Great River Road. All signs will be installed according to the official Iowa Byways Signage Policy Manual of the lowa DOT and the removal and proper disposal of existing byway signs is included. This project will complete a statewide implementation of modern byway route guide signage for all of Iowa's national and state designated byways totaling 1,908 miles. | All | Byway Programs | \$432,700 | | Physical Improvements | Wayshowing Components | 11 | N/A | No | IDOT | Consultant selection 1st meeting Monday January 26th |

| Year | Funded? Yes/No | State Priority | Project Title | Project Description | County | Category of Eligible Work | Total Grant Request | Federal Funds Awarded | Core Management Direction | CMP Actions | CMP 14 Points | Application for Seed Grants? | Resubmission of Unfunded Project? | Partner Organization(s) | Project Updates provided by Mary Stahlhut, Scenic Byways Program Manager, Iowa DOT, 01-23-15 |
|------|-------------------|-------------------|------------------------------|--|---------|---------------------------------|---------------------------|-----------------------------|------------------------------------|--|------------------|------------------------------------|---|--|--|
| 2012 | No | 8 | for Mines of Spain | This project will enable the City of Dubuque to acquire 100 acres of agricultural land along the byway for resource protection and conservation purposes as an important addition to the Mines of Spain State Recreation Area, and will expand amenities for the byway traveler, secure a buffer from incompatible uses, create additional wildlife habitat, preserve historic and cultural resources, and provide indirect job creation and contribute to economic competitiveness of the U. S. over the long-term through eco-tourism & visitor attraction. The City is working in partnership with the Iowa Department of Natural Resources, the Friends of the Mines of Spain, and the Iowa Natural Heritage Foundation. | Dubuque | Resource Protection | \$851,600 | | Intrinsic Resource Conservation | Viewshed Management; Protect Historical and Cultural Resources; Botanical and Biological Resources | 3 | N/A | Νο | City of Dubuque, The Friends of the Mines of Spain | Project Completed |
| 2012 | Yes | 14 | - Creating a Bicycle Land | This project will provide improved bicycle and pedestrian access to facilities and sights on the Mississippi River Trail that includes the Great River Road in Louisa County. The road is concrete pavement with granular shoulders. The granular shoulders provides poor rideability for bicyclists and more damaged tires than a paved surface. The proposed project will consist of paving a roadway shoulder to provide a smooth travel space for bicycling. The shoulder paving will provide a reasonably safe area for bicyclists to ride outside of the stream of high-speed vehicles and the turbulence caused by passing trucks. | Louisa | Byway Facilities | \$1,780,000 | \$1,350,000 | Physical Improvements | Mississippi River Trail | 13 | N/A | Yes | Louisa County Engineer's Office, IDOT | This grant is for construction only. The County is finishing the design work this winter. Letting will be in June or July with authorization at that time. The project had been delayed because of County budget issues. They have also now received a State Rec Trail grant (through this office) to ensure the completion. The work will be paving a lane inside the existing right of way but it still need clearance for any disturbance through this sensitive archeological area. |

| Year | Funded? Yes/No | State Priority | Project Title | Project Description | County | Category of Eligible Work | Total Grant Reguest | Federal Funds Awarded | Core Management Direction | CMP Actions | CMP 14 Points | Application for Seed Grants? | Resubmission of Unfunded Project? | Partner Organization(s) | Project Updates provided by Mary Stahlhut, Scenic Byways Program Manager, Iowa DOT, 01-23-15 |
|------|-------------------|-------------------|--|--|---------|---------------------------------|---------------------------|-----------------------------|---------------------------------|---|------------------|------------------------------------|---|--|---|
| 2012 | No | 13 | Mississippi River Eco Tourism Center - Interpretive Displays | This project will construct interpretive displays for the Mississippi River Eco Tourism Center. The Eco Center construction is now underway with a scheduled completion date in March 15, 2012. The construction of the Eco Center was partially funded by a 2009 Scenic Byways grant. The displays that interpret the local Mississippi River ecosystem, its backwaters, fish and wildlife have been designed by Midwest Exhibits, a local exhibit builder. This grant application will provide funds needed to complete the construction of the displays. Included are a backwaters marsh display, a floodplain wildlife display, a display highlighting the area bat species, as well as other local flora and fauna. | Clinton | Information | \$275,598 | | Promotion and Interpretation | Interpretive Sites, Stories, and Venues | 14 | N/A | No | Clinton County Conservation Foundation | Project Completed |
| 2012 | Yes | 16 | Mississippi River Trail - Riverdale | This project will construct a critical 1.3 mile section of the MRT and Educational/Interpretive Area along lowa's Great River Road. The project is a cooperative effort between the City of RiverAclan. Byway users, stakeholders, tourists, and school groups will use the trail for education, recreation, and alternative transportation. It will act as a catalyst for funding by Alcoa for the landscaping and interpretive signage on the trail and along US Highway 67. | Scott | Byway Facilities | \$674,318 | \$494,956 | Physical Improvements | Mississippi River Trail | 13 | N/A | Νο | City of Riverdale | The contract was let and signed. The SB funds, TAP grant and State trails funds have been fully authorized. The contractor and engineer had a walk- through in December. There are already some changes expected. The contractor will submit change orders and the pre- construction meeting should be in February or March with clearing and grubbing to occur before April 1st (required) and construction after when the frost is out. |

| Year | Funded? Yes/No | State Priority | Project Title | Project Description | County | Category of Eligible Work | Total Grant Request | Federal Funds Awarded | Core Management Direction | CMP Actions | CMP 14 Points | Application for Seed Grants? | Resubmission of Unfunded Project? | Partner Organization(s) | Project Updates provided by Mary Stahlhut, Scenic Byways Program Manager, Iowa DOT, 01-23-15 |
|------|-------------------|-------------------|-------------------------------------|--|--------|---------------------------------|---------------------------|-----------------------------|--|--|------------------|------------------------------------|---|---|---|
| 2012 | Yes | 9 | Services on the Great River Road | The project will provide a rest stop for Byway travelers with interpretation of Mississippi River natural resources, and a place to access recreation. Port Louisa National Wildlife Refuge encompasses 8500 acres of lands along the Mississippi and Iowa Rivers. A new office and visitor contact station will be built in 2012 with U.S. Fish and Wildlife Service funds. Scenic byway funds will be used to add interpretive exhibits to the visitor area, improve an existing trail to protect natural resources and make it ADA compliant, and add interpretive signage to the 1 1/2 mile route that runs from the headquarters to the river. A restroom will also be added for use outside office hours. | Louisa | Byway Facilities | \$250,000 | \$200,000 | Physical Improvements; Promotion and Interpretation | Public Amenities; Interpretive Sites, Stories, and Venues | 14 | N/A | Νο | USFWS | This NSB grant was transferred to US Fish and Wildlife. It is fully obligated but not yet complete. |
| 2012 | No | 12 | | This project will return to the public nearly 7 acres of historic riverfront for scenic overlook and interpretive opportunities. For example, this site is the location of the first bridge that spanned the Mississippi River in 1856 giving a nod to westward expansion and bringing to national prominence Abraham Lincoln. Also, adjacent to the site is where the signing of the Blackhawk Treaty occurred. Now, with the industrial setting gone and with public access and interpretive facilities, the City of Davenport and the Levee Improvement Commission will enliven this critical riverfront connection which celebrates our history and culture. | Scott | Byway Facilities | \$469,000 | | | Protect Historical and Cultural Resources; Interpretive Sites, Stories, and Venues; Scenic Overlooks | 3, 14 | N/A | No | Scott County Regional Authority, Davenport Rotary Club, Levee Improvement Commission | Project Completed |

10. OUTDOOR ADVERTISING COMPLIANCE

A demonstration of compliance with all existing local, State and Federal laws on the control of outdoor advertising.

Historically, the importance of reducing visual intrusions along the Great River Road has been recognized. Planning studies that have historically served as a basis for Great River Road improvements emphasize the need to control and regulate billboards.

Federal Requirements

By principle and federal law, outdoor advertising (billboards, etc.) are managed on the Iowa Great River Road. Title 23, Section 131 of the United States Code outlines the specifics for controlling outdoor advertising associated with designated scenic byways.

Title 23, Section 131(s) describes control of outdoor advertising along designated scenic byways:

Scenic Byway Prohibition.--If a State has a scenic byway program, the State may not allow the erection along any highway on the Interstate System or Federal-aid primary system which before, on, or after the effective date of this subsection, is designated as a scenic byway under such program of any sign, display, or device which is not in conformance with subsection (c) of this section. Control of any sign, display, or device on such a highway shall be in accordance with this section. In designating a scenic byway for purposes of this section and section 1047 of the Intermodal Surface Transportation Efficiency Act of 1991, a State may exclude from such designation any segment of a highway that is inconsistent with the State's criteria for designating State scenic byways. Nothing in the preceding sentence shall preclude a State from signing any such excluded segment, including such segment on a map, or carrying out similar activities, solely for purposes of system continuity.

Title 23, Section 131(t) defines the terms "primary system" and "Federal-aid primary system":

Primary System Defined.--For purposes of this section, the terms "primary system" and "Federal-aid primary system" mean the Federal- aid primary system in existence on June 1, 1991, and any highway which is not on such system but which is on the National Highway System.



Title 23, Section 131(s) references subsection 131(c) which explains what signs, displays, or devices are allowable along designated scenic byways: Effective control means that such signs, displays, or devices after January 1, 1968, if located within six hundred and sixty feet of the right-of-way and, on or after July 1, 1975, or after the expiration of the next regular session of the State legislature, whichever is later, if located beyond six hundred and sixty feet of the right-of-way located outside of urban areas, visible from the main traveled way of the system, and erected with the purpose of their message being read from such main traveled way, shall, pursuant to this section, be limited to (1) directional and official signs and notices, which signs and notices shall include, but not be limited to, signs and notices pertaining to natural wonders, scenic and historical attractions, which are required or authorized by law, which shall conform to national standards hereby authorized to be promulgated by the Secretary hereunder, which standards shall contain provisions concerning lighting, size, number, and spacing of signs, and such other requirements as may be appropriate to implement this section, (2) signs, displays, and devices advertising the sale or lease of property upon which they are located, (3) signs, displays, and devices, including those which may be changed at reasonable intervals by electronic process or by remote control, advertising activities conducted on the property on which they are located, (4) signs lawfully in existence on October 22, 1965, determined by the State, subject to the approval of the Secretary, to be landmark signs, including signs on farm structures or natural surfaces, or historic or artistic significance the preservation of which would be consistent with the purposes of this section, and (5) signs, displays, and devices advertising the distribution by nonprofit organizations of free coffee to individuals traveling on the Interstate System or the primary system. For the purposes of this subsection, the term "free coffee" shall include coffee for which a donation may be made, but is not required.

Additional information from FHWA on outdoor advertising control can be found here: <u>http://www.fhwa.dot.gov/realestate/out_ad.htm</u>.

State of Iowa Requirements

The Iowa Department of Transportation Guide to Iowa Outdoor Advertising Sign Regulations provides guidance for issues related to outdoor advertising and specifically states that off-premise signs are disallowed along Iowa Byways in the following section:

Iowa Great River Road CORRIDOR MANAGEMENT PLAN March 3, 2015

Iowa Byways: New signs may not be erected along highways that have been designated as an Iowa Byway. Information about Iowa's byways is available at the Iowa DOT's website at www.iowadot.gov/iowasbyways or by contacting the Iowa DOT's Office of Systems Planning at 515-239-1369.

A number of local jurisdictions and counties have signage and billboard policies that restrict, manage, and in some cases, fully prohibit the installation and maintenance of outdoor advertising. Presently lacking in the majority of these policies is specific mention of the Iowa Great River Road. A review of all county and municipal sign policies available online reveals that only one county, Clayton, provides protection language for the Iowa Great River Road in its Zoning. The Clayton County Zoning Regulations allow billboards or advertising signs as long as they satisfy the following conditions:

- 1. They are not within 300 feet of an intersection, highway structure or residence or other billboard.
- 2. They are not within 300 feet of a park, school, or cemetery, public or semi-public building.
- They are not within 75 feet of the centerline of a city or county road, or 100 feet of a state or federal highway, or 300 feet from the Great River Road.
- 4. They do not exceed 300 square feet in area.
- 5. Other sign regulations pursuant to Iowa Dept. of Transportation Guidelines.

(http://www.claytoncountyia.gov/information/ordinances/720-zoning-regulations.html)

Communities and counties along the Iowa Great River Road should revise their zoning regulations to include similar language. Awareness should be made among municipal and county sign regulatory agencies as to the specific routing of the Iowa Great River Road. An Iowa Great River Road overlay district should be established in rural and municipal areas, and any sign requests within those boundaries should be flagged during the permitting process with a requirement that signs be evaluated with respect to off-premise requirements and visual sensitivity to the Iowa Great River Road. While off-premise signs are currently regulated by federal and state laws, counties and municipalities can take the extra step to establish sign design guidelines for on-premise signs along the Iowa Great River Road.



11. SIGNAGE



Figure 15 Iowa Great River Road guide signs as of February 2015



Iowa Great River Road CORRIDOR MANAGEMENT PLAN March 3, 2015 A signage plan that demonstrates how the State will ensure and make the number and placement of signs more supportive of the visitor experience.

Presently, uniform Great River Road pilot wheel logo signs are posted along the entire length of the Iowa Great River Road to identify the designated route. The signs are maintained by the various jurisdictions having management and maintenance control for the roadway and its right of way.

The Iowa Department of Transportation, the Iowa Mississippi River Parkway Commission, and Iocal road jurisdictions are currently preparing to undertake an important project to replace the aging iconic pilot wheel signs in Iowa.

This project will equip the 328-mile Iowa Great River Road National Scenic Byway with a modern, reliable, and policy-compliant system of byway guide signs. In turn, this project will complete one of the statewide byway wayshowing components that the Iowa DOT provides to all travelers of the 1,900-mile network of state- and nationally-designated byways.

In 2008, the Iowa DOT initiated assessment, planning, design and implementation to bring the outdated system of byway signs up to modern standards. The project involved retaining professional engineers, a graphic designer, and a nationally recognized byway and wayshowing specialist to:

- Assess the effectiveness of Iowa's Byway signage which was installed in the early 1990s well before current wayshowing practices were widely recognized.
- Work with each state byway organization to develop strong and compelling graphic identities to represent the essence of the intrinsic qualities that uniquely characterize each byway.
- Review the approaches taken by other state DOT, federal lands agencies, and tribal communities to identify successful wayshowing improvements and qualities.
- Develop a comprehensive byway signage policy for Iowa's Byways based on the Manual on Uniform Traffic Control Devices and the Iowa DOT Traffic and Safety Policies.




Figure 16 Iowa Great River Road guide signs to be installed summer 2015



• Prepare GIS geo-data base and mapping that would predict the location of approximately 3,900 byway guide signs on State highways, county roads, and municipal streets.

In 2009 and 2010 the project moved forward with the preparation of operating budgets; plans and specifications; and bid documents for installing the new byways guide signs on nine of the state's designated byways as well as the Loess Hills National Scenic Byway. Funding provided by the State of Iowa and a National Scenic Byways Program discretionary grant awarded in 2009 supported the installation in 2011 of approximately 3,100 new byway guide signs and removal of all outdated, 20-year old signs. The implementation of this signage program for the Iowa Great River Road National Scenic Byway will complete one of the nation's most comprehensive projects undertaken in the history of the National Scenic Byways Program.

Implementing this project will offer a number of benefits including but not limited to:

- The system of byway guide signs will assist many people—local residents and traveling tourists alike—in finding their way to and along the Iowa Great River Road National Scenic Byway.
- The byway signage program of the Iowa DOT is expressly intended to aid all types of travelers—pedestrians, bicyclists, motorcyclists, recreation vehicle drivers and average motorists—in traveling to the rural areas and smaller communities that rely on heritage and leisure travel.
- Completing this project will represent a large completion of Iowa DOT's infrastructural improvement to all of the state's byways.
- The Mississippi River Trail (MRT) is one of the nation's most significant bicycle corridors and in Iowa the majority of its route coincides with the route of the Iowa Great River Road National Scenic Byway. This project will be positioned to integrate with developing plans for improving the wayshowing assistance which the MRT offers its users and travelers.
- The project will provide another example for the byway organizers and practitioners across the United States of effective wayshowing for byways.
- The project represents a significant step in the progress all Mississippi River Parkway states are making in sustaining the Great River Road National Scenic Byway as a premier international destination.

Additional measures to improve signage along the route and reinforce the brand identity and awareness of the Iowa Great River Road include community entrance features, directional signs to key attractions, and signs at significant scenic overlooks. Including the Great River Road pilot wheel Iogo on each of these sign types would help unify the experience for travelers choosing to drive the Great River Road and inform those unaware of the Byway.

Additional Signage Recommendations

Once the Iowa Great River Road route is appropriately marked with new route guide signs, additional signage elements should be considered to support the visitor experience. Marked Byway entrances and exits, orientation stops, and the identification of Byway attractions can combine with the marked route to create a cohesive and reliable system of visitor information for travelers. The signage elements should be included and described in all digital and print mapping and promotional materials to allow potential travelers to gain confidence in their choice to visit the Byway during the post-visit stage. The following sections provide an overview of each of the three additional signage projects that should be considered for the Iowa Great River Road.

Marked Byway Entrances and Exits

Road management authorities often use two auxiliary signs prescribed in the Manual on Uniform Traffic Control Devices, the BEGIN auxiliary sign (M4-14) and the END auxiliary sign (M4-6,) to indicate the respective points on designated byways. BEGIN and END auxiliary signs are typically mounted in assemblies with byway guide signs and directly above the standard byway guide signs.

Byway entrance and exit locations offer the opportunity to:

- make a significant positive first impression for travelers;
- provide constant reminder to local residents and travelers of the presence of their byway;
- manifest a sense of community pride and participation in the support and recognition of the byway.

The current initiative to update the route guides signs for the Iowa Great River Road will include the use of BEGIN and END auxiliary signs. However,





Figure 17 Great River Road entrance features on the Minnesota side of the Iowa-Minnesota border



Figure 18 Illinois Great River Road orientation stop



more visually substantive entrances, particularly at the state borders with Minnesota and Missouri, should be considered. Entry monuments at these locations can serve to connect the state-to-state experience for multistate travelers as well as uniquely identify the lowa portion of the route. Marked entrances at major entry intersections, typically in urban communities, can also be paired with orientation stops (see below) to elevate the presence and awareness of the lowa Great River Road.

Orientation Stops

Early in the byway travelers' experience, they benefit from the opportunity to receive an overall orientation to the byway corridor. The knowledge and emotional appreciation that can be gained at the beginning of travel will likely enhance the overall byway experience in many ways. Orientation stops can significantly influence and shape a traveler's early or immature cognitive (mental) map of an unfamiliar area.

Orientation stops prepare travelers for their byway excursion by offering these types of information:

- Overall byway corridor map(s)
- Travel tips for enjoyable and safe travel, what to do in the case of an emergency, and special travel restrictions
- Useful clues to signify "You are here"
- Essential services and locations for restrooms, refreshments, meals, vehicle services, lodging, etc.
- Messages about intrinsic qualities and interpretive themes
- Optional attractions and features that might be further ahead
- Descriptions on where to obtain additional information
- Special travel and detour information
- Identity graphics and information for responsible organizations and agencies

Orientation stops may include roadside pull-offs or turn-outs. Travelers can safely stop and depart their vehicle to access a freestanding wayside exhibit with maps, illustrations and narrative. These orientation stops are usually in an exterior or outdoor setting for around-the-clock accessibility without personnel staffing to assist visitors. Hard surface or all weather walking surfaces should be provided from the designated parking areas. Attractive landscape plantings, benches and trash receptacles are often added features. The principles of Universal Design are important considerations for constructing and maintaining orientation stops. For the Iowa Great River Road, orientation stops should be considered at either end of the Byway as it intersects with Minnesota and Missouri, at popular public attractions and facilities near major intersecting routes, and at visible and well-visited scenic overlooks.

Another approach to providing the orientation stop function for lowa Great River Road travelers could be through partnerships with privately owned and operated commercial establishments. These entities have an inherent stake in the success and viability of the byway. Options include restaurants or coffee shops, gas stations, gift shops, private museums, lodging facilities, more. The vital functions outlined above for freestanding orientation stops apply to the information that might be conveyed at a private or commercially operated facility. Orientation information could include both indoor and outdoor exhibits.

Finally, the Iowa Great River Road experience could be enhanced with the development of Iowa Great River Road-branded identifiers for Byway attractions. The signs currently installed at designated interpretive centers (see Section 14, Interpretation, for additional information) already serve this function, but a myriad of other sites are also vital assets along the route. Throughout the planning process for updating the CMP, numerous stakeholders suggested marking scenic overlooks with the Great River Road pilot wheel, along with text reading, "Mississippi River". Travelers seek opportunities for photographs to memorialize their trips, and pedestrianscale signs that can communicate through photography can build awareness of the Byway. Other examples of resources to sign include historic sites, parks, trails, museums, information stops, interpretive centers, and wayside exhibits. Physical identification should be placed where by byway travelers who want to confirm that they have arrived at an authentic byway attraction can see it.



12. MARKETING AND PROMOTIONS

A narrative describing how the National Scenic Byway will be positioned for marketing.

The Iowa Great River Road and its varied intrinsic qualities are currently being publicized and promoted by the Iowa Mississippi River Parkway Commission and various other tourism development organizations and agencies.

Iowa Mississippi River Parkway Commission Promotional Efforts

The Iowa Mississippi River Parkway Commission currently utilizes three primary methods to promote the Iowa Great River Road.

Great River Road Travel Map/Brochure

First, the Commission purchases and distributes a folded brochure-style guide for the Great River Road developed by Pilch & Barnet for the National Mississippi River Parkway Commission. This guide features an overview of the 10-state route and includes information about each state's designated interpretive centers (See Section 14 for a discussion about interpretive centers and their designation). The Commission has purchased these guides but distributes them at no cost to visitors and interpretive centers through the Iowa Great River Road corridor.




Figure 19 Great River Road Travel Map cover





Figure 20 Great River Road Travel Map interior



Iowa Great River Road Tear-off Map

Second, the Commission produces and distributes a black and white, 11" x 17" tear-off map featuring an overview of the route, designated interpretive centers, and a description of additional attractions and resources in each of the ten counties. The Commission has paid for the development and printing of this map yearly as part of its annual appropriation from the State of Iowa. Each of the ten Commissioners is responsible for delivery tear-off map pads to various interpretive and visitor centers within his or her own county.



Figure 21 2014 Iowa Great River Road Tear-off Map front



VISITOR CENTERS

16 Osborne Nature Center, Iowa Welcome Center Hwy 13, 5 miles south of Elkader T: (563) 245-1516

Guttenberg Development & Tourism Welcome Center 323 S, River Park Drive, Guttenberg T: (563) 252-2323

18 Iowa Welcome Center 300 Main St., Suite 100, Dubuque T: (800) 798 - 8844

Jackson County Welcome Center 60488 Highway 64, Sabula T: (563) 687-2237

20 Mississippi River Visitors Center Arsenal Island, Davenport T: (308) 794-5338

21 Port of Burlington Welcome Center 400 Front Street, Burlington 1: (319) 752-8731

CONVENTION & VISITORS BUREAUS

Dubuque CVB 300 Main St., Suite 200 / Dubuque, IA 52001 T; (800)798-4748 Clinton Area CVB 721 S 2nd St., Clinton, IA 52732 T: (563) 242-5702 Quad Cities CVB 102 S. Harrison St. / Davenport, IA 52801 T: (800) 747-7800 Muscatine CVB 102 Walnut St. / Muscatine, IA 52761 T: (800) 257-3275 Burlington CVB RiverPark Place, 610 N. 4th St., Suite 200 Burlington, M 52601 / T; (319)752-6365 Fort Madison CVB 614 9th St. / Fort Madison, IA 52627 T: (319) 372-5471 Keokuk Area CVB 401 Main St., Suite 1 / Keokuk, IA 52632 T: (800) 383-1219

INFORMATION SOURCES

National Mississippi River Parkway Commission 701 E. Washington Ave., #202, Madison, WI 53703 (866) 763-8310 e-mail: MBPC@pilchbarnet.com

Iowa Mississippi River Parkway Commission PO Box 1088 Dubuque, IA 52004

lowa Tourism Office Iowa Department of Economic Development 200 East Grand Avenue, Des Moines, IA 50309 T: (800) 245-10WA | www.traveliowa.com

Eastern Iowa Tourism Association P.O. Box 189, Dyersville, IA 52040 T: (800) 891-3482 | www.easterniowatou e-mail: eita@easterniowatourism.org lowa Department of Transportation

800 Lincolnway Ames, Iowa 50010 www.iowabzways.org

America's Byways

COUNTIES ALLAMAKEE COUNTY ALLAMAKEE COUNTY Begin near New Albin and drive south through forests and familand to Lansing. This old river town gives access to M. Hosmer Park, a panoramic view of the Mississippi Valley and the tri-state area. Next, explore Yellow River State Forest – 9,000 acres of public hunting, hiking and fishing. Visitors also have Forest = 9,000 acres of public hunting, hiking and fishing. Visitors also have access to 3,000 acres of Mississippi River backwater areas. This area is truly a sports enthusiast's paradise. Visit lowa's only National Monument: Effigy Mounds - at the southern edge of Allamakee and into Clayton County.

IOWA GREAT RIVER ROAD

Cayon County CLAYTON COUNTY Drive south to Marquette and McGregor with their charming historic homes and businesses, and several antique stops. Enjoy Pike's Pesk State Park coverdooking the Mississippi where explorers Marquette and Joiles I ander. The rady with bike path, now winds through magnificent bluffs and alleys to Guttenberg, the home of German stone buildings restored as restaurants and a riverfrom in. Visit the Lockmaster's House Heritage Museum along the mile-long river front park and walkawg. En-route is the historic fishing village. Clayton.

DUBUQUE COUNTY Home of America's River." Be sure to not miss the National Missistippi River Museum & Aquarium, Dubuque Misseum of Art, Five Flags and Grand Theaters; Sundown ski area, trolley and carriage rides, Field of Dreams, and National Farm Toy Museum. Ride the Fenden Place cable car and tour the Mathias Ham House, Rijoy Ho Victorian House tour and Progressive Dinner and Crystal Lake Cave. DUBUQUE COUNTY

JACKSON COUNTY South of Dubuque visit St. Donatus founded by skilled stone masons from Luxembourg. Then discover Bellevue with full length of the town. Watch touboats "Jocking through" or agales feading below the dam. Other sites include a historical museum, the Bellevue State Park with its limestone dlffs and renowned butterfly garder. Or experience nature hands on at the 18 acre complex includes a wetland, reconstructed printing used to be averaging reconstructed printing used to be averaging deck, trails and bird blind. JACKSON COUNTY

deck, trains and bird bind. CLINTON COUNTY Where the Byway meets the Lincoln Highway (U.S. 30), you will find Clinton. Our Riverview Park with the Lillina Russell Showboat Theatre, aquatic center, maning, band shelf, and Ashford University Field, home to the Clinton Lumber Kings (class had shelf, and Ashford University Field, home to the Clinton Lumber Kings (class diverse range of guests, Just north on Highway 67 you can view the wideat point on the upper Mississipp River from a viewpoint in Eagle Point Park. The Bickelhaupt Arboretum, the Feile Adler Children's Discovery Center, Clinton County Historical Society Museum, Thee Sawmill Museum and the River Art Center are open for tourism activery. The Wild Rose Casino and Resort is located at the

junction of Highway 30 and the Millcreek Expressway. The Mississippi River Eco Tourism Center is located south of Camanche in Rock Creek Park along the Great River Road (HWY 67).

SCOTT COUNTY Visit the new IMAX[®] Theatre & Putnam Museum, Bettendorf Family Museum for children, and the Buffalo Bill Museum. Take a cruise on the Channel Cat Water Taxi, Celebration Belle or Twilight. View device achibits at chip Deere Come Taxi, Celebration Belle or Ywlight. View agricultural exhibits a John Derer Commons. Enjoy festivals – Bix Beiderbacke weekend with Bix 7 and Junior Bix 7 toad race, Jazz fostival and street fair, and Mississippi Valley Blues k, Quad Ciry Festival of Trees. Beaux Arts Fair. Shop at historic Village of East Davenport, quaint antique boutiques and two major shopping mails.

MUSCATINE COUNTY

MUSCATINE COUNTY Active and diverse, Muscatine is a community tucked between two river bluffs and is filled with many surprises. Come and experience our first-rate receitional facilities such as Wild at Den State Park, Shady Cieek, Raiport Enb Hatcherg and Weed Park with the new Aquatic Center. Our renovmed Muscatine Art Center and the History and Indust/C Center offer a glimpse of Muscatines kich history. Center and the History and Indust/C Center offer a glimpse don't forget to stroll along the streets of the historic downtown business district and visit the many unique retail shops.

LOUISA COUNTY

LOUISA COUNTY Louisa County is located at the confluence of the lows and Cedar Rivers. The lows River flows mostly southeast to near Calville where is cloins the Mississippi River. Naturally, the area is characterized by broad Moodplains containing many wellands and marsh areas including the Mark Visani Wildliff Refuge. The adjacent wooded Juliffs were favorite also for Nator Americans beaution Uliffs and waterfow. Toolesborn has a series of Indian mounds and a fame visitor center. mounds and a fine visitor center

DES MOINES COUNTY DES MONIES COUNTY Start your tour of historic Burlington at the Port of Burlington low Visitors Center on the Mississippi by the Imposing Great River Bridge. Walk past the site of the First lowa Territorial Capital to the charming downtown West Jefferson Street Historic District: Tour the nearby Heritage Hill Histor District: Tour the grand homes including the Phelps House, just one of three Des Mones County Historical Society Museums. Walk down famous curvy Snake Alley. Don't miss Burlington's beautful parks with their stunning views of the Mississippi River.

LEE COUNTY History lives on, by way of authentically-dressed historic interpreters at Old Fort. Madison, our accurate reconstruction of the first military fort on the upper MSsissippi. Sharing the basevaliti litewise view Park with the Fort, you'l also find Santa Fe Engine 2013 and the Old Santa Fe Deopet Historic Crenter. You can also view the world's largest double-decker swing Span bridge, watching in doen and close to allow barge traffic through and counting the nearly 100 trains that cross the bridge daily! LEE COUNTY

Figure 22 2014 Iowa Great River Road Tear-off Map reverse



Iowa Great River Road Website www.iowagreatriverroad.com

Third, the Commission is currently working in partnership with Travel Iowa, a division of the Iowa Economic Development Authority, to provide a dedicated website for the Iowa Great River Road. While the website is integrated with Travel Iowa's website, it features a unique URL – www.iowagreatriverroad.com. The website provides a map of the route, an overview of communities and attractions, and showcases photography from along the Byway. Travel Iowa has committed to hosting the website indefinitely, and the Commission is responsible for submitting photographs and content ideas.

The development of a fully functioning and effective website for the Iowa Great River Road is one of the major accomplishments to occur during the process of updating the Corridor Management Plan. The Commission had previously contracted with an entity to develop a website for the Iowa Great River Road, and while the former website featured an appealing layout and photographs, content was minimal and it was necessary for Commissioners or local tourism professionals to log information about sites and attractions onto the website. The ineffectiveness of the previous website was a significant source of frustration for the Commission, and time was spent at numerous meetings discussing strategies to improve the situation.

Stakeholder meetings in the spring of 2012 and 2014 revealed that an effective website was the top-most suggested item that could improve the Iowa Great River Road. Representatives from Travel Iowa were involved in these meetings, heard the need, and offered to work with the Commission to develop a website to promote the Iowa Great River Road. One of the website's greatest strengths is its ability to draw directly from Travel Iowa's extensive existing database of resource sites and visitor support entities (restaurants, Iodging, etc.). Tourism professionals at conventions and visitors bureaus along the Iowa Great River Road already regularly submit updates to the Travel Iowa website, and this allows that information to immediately update listings on the Iowa Great River Road website. The website will be updated seasonally with appropriate photographs and story features, and elements of the updated Corridor Management Plan have been and will be provided to enhance the website (updated route mapping, route description, etc.)





Figure 23 Iowa Great River Road website hosted by Travel Iowa



Promotional Efforts by Partner Organizations National Mississippi River Parkway Commission Website www.experiencemississippiriver.com

The National Mississippi River Parkway Commission provides a travelerfocused website developed by its consulting firm, Pilch & Barnet of Madison, Wisconsin. The website features access to the 10-state map/brochure discussed above, and highlights each of the ten states.

While the website may serve as an entry portal for potential visitors to the lowa Great River Road, it is infrequently updated, features a "map" that is supposedly of the Iowa Great River Road but does not correlate with the actual route, and features a photograph of a Civil War reenactment as the primary background photograph for the Iowa page with a predominant Confederate flag (Iowa hosted no Civil War battles). The photograph featured in the center of the Iowa page is of the Boone Scenic Valley Railroad, which is an attraction in central Iowa over three hours from the Iowa Great River Road. The Iowa Mississippi River Parkway Commission is currently working to improve the state's representation on this website, but in the meantime it does not serve as an accurate or effective source of visitor information.




Figure 24 Iowa Page on the Experience Mississippi River Website



Iowa Department of Transportation – Iowa Byways Travel Guide

Published in 2013, the Iowa Byways Travel Guide was developed and produced in-house by the Iowa DOT and provides a visually-appealing overview of Iowa's eleven designated byways, including the Iowa Great River Road. As a National Scenic Byway, the Iowa Great River Road is presented on two full spreads, with a narrative description, map of the route, engaging photographs, the Iowa Great River Road website, and contact information for the current Chair of the Iowa Mississippi River Parkway Commission. The Iowa Byways Travel Guide has received numerous accolades from stakeholders and is a popular resource at visitor centers and resource sites. The Iowa Mississippi River Parkway Commission was involved in reviewing the information included about the Iowa Great River Road. A few relatively minor inaccuracies are present, and the Commission is advised to correct these errors and remain involved if the Guide is updated in the future. The Guide was financed fully by the Iowa DOT. The cover is presented below and the Iowa Great River Road spreads are featured on the following pages.






Figure 25 Iowa Byways Travel Guide cover





Figure 26 Iowa Great River Road page 1 within the Iowa Byways Travel Guide






Figure 27 Iowa Great River Road page 2 within the Iowa Byways Travel Guide

Iowa Department of Transportation – Primary Website <u>www.iowadot.gov/iowasbyways</u>

lowa DOT's website includes a portal page for Iowa Byways. The website connects with the primary Iowa DOT-supported Byways page (see forthcoming discussion) and also provides links to the National Scenic Byways Program page, corridor management plans for Iowa Byways, information about becoming designated as an Iowa Byway, and agendas and information about the Iowa Mississippi River Parkway Commission. The website also features an interactive map of Iowa Byways.





Iowa Great River Road CORRIDOR MANAGEMENT PLAN March 3, 2015

Figure 28 Iowa Byways page on the Iowa DOT website

lowa Department of Transportation – Iowa Byways Website www.iowabyways.org

This website is the primary website promoted to prospective travelers for lowa's eleven byways. The website is visually-appealing and informative. A link for each byway is available on the left. Pages for the other ten byways are included within this website, but the Iowa Great River Road link connects to the dedicated Iowa Great River Road website at <u>www.iowagreatriverroad.com</u>. The Iowa DOT offered to provide the Iowa Great River Road with a page similar to the other byways, but the Commission chose to retain its existing URL and operate somewhat independently. For the traveler, the process of linking to the Iowa Great River Road website is seamless.





Iowa Great River Road CORRIDOR MANAGEMENT PLAN March 3, 2015

Figure 29 Iowa Byways Website

Travel Iowa – Iowa Travel Guide http://www.traveliowa.com/travelGuide

The 2015 version of Iowa Travel Guide, which is published annually by Travel Iowa (a division of the Iowa Economic Development Authority), prominently showcases Iowa Byways and historic trails. The Guide devotes four 8.5" x 11" pages to the Byways, and includes a state map as well as descriptions and graphic identities for each byway.




Figure 30 Iowa Byways feature pages from the 2015 Iowa Travel Guide



Federal Highway Administration – America's Byways Website www.fhwa.dot.gov/byways

Although funding was discontinued for the America's Byways Program in 2012 (VERIFY YEAR), the Federal Highway Administration maintains availability of the website developed to promote National Scenic Byways in the United States. The website provides a brief description of the tenstate route, driving directions, photographs, and maps. The driving directions and maps offer good detail, but as changes to the Iowa Great River Road are implemented, it is unclear if or when this website will be updated to reflect those changes.

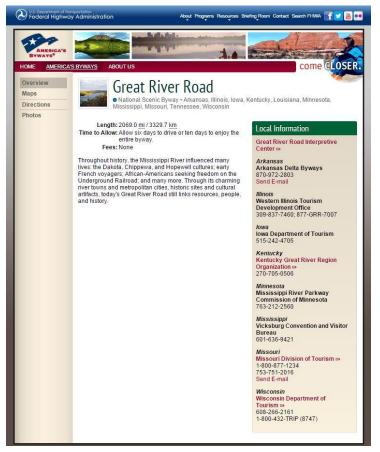


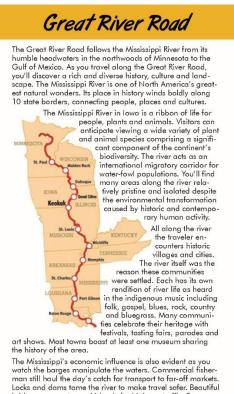


Figure 31 Great River Road page on the America's Byways website

Marketing Efforts by Communities and Counties

A survey of marketing materials available online reveals that the vast majority of communities and counties are under-promoting their relation to the Iowa Great River Road. County and community websites, travel guides, and brochures were reviewed and of those, a small number promote the Iowa Great River Road to a significant extent.

The **Keokuk** tourism brochure devotes a full page to the Iowa Great River Road and includes a map of the ten-state route, a narrative description, and a large Great River Road pilot wheel.



man still haul the day's catch for transport to far-off ma Locks and dams tame the river to make travel safer. Bee bridges span water and islands for highway traffic. Pow plants provide energy for homes, industry and farms. Eleven Interpretive Centers are located along lowa's portion of

www.keokukiowatourism.org

located along lowa's portion of the Mississippi. Each is intended to enhance the travelers' river experience and provide information on events, locations and histories. The George M. Verity Museum in Keokuk is one of the eleven Interpretive Centers. Eccept from www.experiencemissispiprive.com







The **Allamakee County** travel guide provides a brief paragraph description of the Iowa Great River Road route through Allamakee County but provides little indication that the segment is part of the tencounty Iowa Great River Road or the 10-state Great River Road. Although a map of the Driftless Area Scenic Byway is included, a similar map for the Iowa Great River Road is not.

21

ATS ALLAMA

[Web

10 miles

51

DRIFTLESS AREA SCENIC BYWAY WWW.IOWABYWAYS.ORG

The Driftless Area Scenic Byway is a 100-mile zigzag route known for its natural and scenic attrac-

Insufation scening attractions. The byway curves, twists and meanders through the most Northeast corner of bwa in Alamakee County, the heart of a region know as the "Driftless Area". The term Driftless was developed to describe this distinct region of cashed

ፚ

clatinot region of gashed and furrowed terrain that was by-passed by the last continental glacier that passed over the state of lowa, centuries ago.

The byway stretches out across bluffs, hills, rivers, and valleys. The streams and river valleys have carved down into the land encompassing the byway, giving travelers an opportunity to view some of the most esthetically appealing high relief landscape found anywhere within the state. These geograp hic features reward howay travelers with countless panoramic vistas and expansive views of hilbide pastures, hardwood forests, majestic limestone bluffs, outcroppings and scenic river valleys. As might be expected, these natural wonders also provide many outdoor recreation opportunities. You can hike miles of state forest trails, fish for trout in cold water stream, explore the Mississippi, Yellow and Up per lowa Rivers by boat or simply relax and enjoy the peaceful natural scenery Fall is an especially scenic time on the byway as the hardwood timbers blaze with color.

While driving this roller-coaster road, you will discover histo ric gems nestled within the rugged and. The byway embraces five-quaint, historic communities that provide op portunities to experience shopping, entertainment, local foods, town events, festivals and reenactments. Such events provide an insight to the region's heritage, as do 26

the dozens of unique mom-and-pop shops and diners. Human settlement of the area began thousands of years ago. Just outside of Harpers Ferry, Effigy Mounds National Monument features a collection of animal-shaped mounds built by prehistorio Native Americans. The landscape is

Animitatis. The allosage is also obtaid with evidence of all those who have settled in the area since that time. You will find historic sto ne ohurches, pioneer cemeteries and unique bridges, as well as museums interpreting the haritage of the area. The Driftless Area Scenic Byway is a place where the region's scenic beauty and rec-

reational opportunities merge, resulting in a distinctive experience of Alamakee County in Northeast lowa.

THE GREAT RIVER ROAD ALLAMAKEE COUNTY

Begin near New Albin and drive so uth though forests and farm land to Lansing. This old river town gives access to Mt. Hosmer Park a pano ramo view of the Mississippi Valky and the tri-state area. Next, explore Valkow River State Forest 9,000 acres of public hunting, hiking and fahing. Visitors also have access to 3,000 acres of Mis sissippi River backwater areas. This area is truly a sports enthusisatis paradise. Check out the rest of the Great River Poad byway by visiting the web site www.experiencemississippirivercom.

AMERICA'S

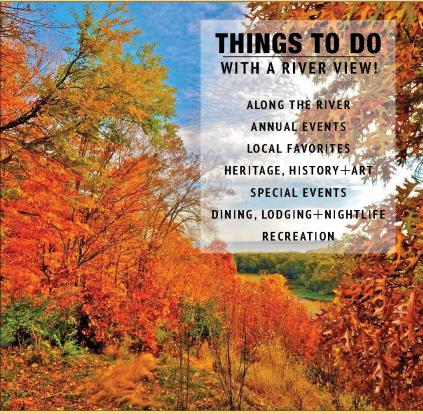
Iowa Great River Road CORRIDOR MANAGEMENT PLAN March 3, 2015 Figure 33 Allamakee County Travel Guide byways page



The **City of Clinton** visitors guide prominently proclaims the community's locations "at the crossroads of the Lincoln Highway and the Great River Road. However, no other mention of the Iowa Great River Road is made within the guide. The City of Clinton also gives brief mention of its location along the Great River Road on its website.



Located at the crossroads of the Lincoln Highway and the Great River Road.





Iowa Great River Road CORRIDOR MANAGEMENT PLAN March 3, 2015 Clinton, Camanche, Fulton and Neighboring Communities.

Figure 34 Clinton, Iowa Visitors Guide cover

Additional promotional efforts by communities and counties:

- Bellevue indicates that the community is along the Great River Road in a narrative description on its website under the "Maps and Directions" category. (http://bellevueia.com/for-visitors/bellevuemap-and-directions.html)
- The Clayton County Development Group features the Iowa Great River Road in their description on the Iowa Group Travel Association website. (http://www.iowagrouptravel.org/east-dest.php)
- Eastern Iowa Tourism provides an itinerary for the full ten-county route on its website, but makes no mention of the Iowa Great River Road (or other byways) in its printed travel guide. (http://www.easterniowatourism.org/great_river.asp)

Future marketing and promotional initiatives will benefit from taking a "total visitor experience" perspective for the Iowa Great River Road. Visitors of all types, segments, and demographic profiles essentially follow a similar sequence of stages to experience any leisure-travel destination. These can be defined as the **visitor experience stages**:

- 1. Pre-visit
 - Select the leisure travel destination
 - Plan the trip
- 2. Visit
 - Conduct the **visit and travel** the byway
- 3. Post-visit
 - **Recall and reflect** on the visit and byway experiences following the trip
 - **Refer** to the byway experience for a future return trip or to another party



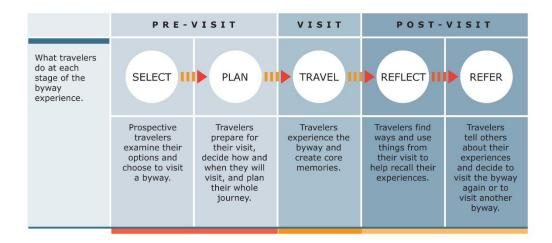


Figure 35 Byway Experience Stages

The role of communicating information during all stages of the visitor experience is critical and is perhaps most important to the market development of the Iowa Great River Road. In the **pre-visit** stage, a travel party must first decide to visit (**select**) the Iowa Great River Road from all options available to them. To make the selection of the Byway as a prospective travel destination, compelling and accurate information needs to be available and the sources of that information can range from brochures, websites, and, perhaps most effectively, positive word-ofmouth recommendations from trusted friends and acquaintances. Next, and before travel begins, people need accurate and complete information to **plan** their visit. Where exactly is the Iowa Great River Road; what specifically is there to do there; what are the likely weather conditions; and what are the overnight lodging choices are among the types of information people need to have available to plan a trip to the Byway. Return visitors as well as first-time travelers require this information.



Iowa Great River Road CORRIDOR MANAGEMENT PLAN March 3, 2015 During the **visit**, a host of information needs to be communicated to travelers to meet their wayfinding, education, interpretive and safety needs and desires. And, **post-visit** is an equally important part of the visitor experience. People need to have information in the form of guide books, brochures, note cards, artwork, etc. to assist them in **recalling** the rewarding and enjoyable experience they had while visiting the lowa Great River Road. The recollections of their positive experience will then likely lead to their return visit or a **referral** to another prospective Byway visitor. Therefore, market development of the lowa Great River Road needs to respect and take advantage of the **pre-visit**, **visit** and **post-visit** stages of the complete byway visit experience.

Types of Byway Visitors

By their very nature, byways provide benefits to many types of visitors with broad and diverse interests and the Iowa Great River Road is no exception. Inherently, the diversity of visitor types related to byways is both an opportunity and challenge: an opportunity because the marketplace of existing and prospective byway visitors is broad and potentially large and a challenge because information and promotional media—brochures, advertisements, websites, etc.—need to be effective at reaching specific and sometimes conflicting interests. For example, features that would "sell" history buffs to visit a byway may not be the same benefits that would attract adventure bicyclists.

Since undertaking in-depth primary market research studies for the Iowa Great River Road and the vast majority of national and state byways is beyond the means of their local organizations, secondary sources of byway visitor information need to supplement local observations to serve as a basis for setting priorities for promoting and developing the market for a broad range of visitor interests in the Byway.

Who Drives a Designated Scenic Byway?

First, it is worthwhile to note that byway travel is a popular travel activity nationwide and is consistently ranked very well when compared to other travel activities. In *The State of the American Traveler*, their most recent report of national travel trends and preferences published in January 2013, the travel research company Destination Analysts, Inc. reveals that "driving a designated scenic byway" is an activity that 15.5% of those surveyed choose during their leisure trips. In recent previous reports, those figures have reached over 20%. It is revealing to examine those leisure activities less reported -- wineries, resorts, golfing, hunting, and a variety of other popular pursuits are ranked lower than driving a designated byway.





(Select all that apply)

What We Do on Our Leisure Trips

| | Dine in restaurants | Camping 16.7% | Take a day cruise |
|-----------|---------------------------------------|--|-------------------------------|
| 212 | Visit friends or relatives | Fishing | Canoeing or kayaking |
| | Shopping | Take a guided tour 15.7% | Astronomy or stargazing |
| 11 | Go to a beach or lake | Drive a designated scenic byway. 15.5% | Hunting |
| 4111 | Sightseeing in cities | Visit a National Forest 14.7% | Horseback riding |
| | Visit an historical place | Visit a winery 13.7% | ATV or off road vehicles |
| 1 | or attraction | Nightclubbing | Visit a Revolutionary War |
| and the | Visit small towns/villages | Foliage or fall scenery watching 11.8% | battlefield or historic |
| - | Visit a theme/amusement park 29.7% | Visit ethnic heritage sites | monument/location |
| | Sightseeing in rural areas | Spa or hot spring | Hiking trip (1 or more nights |
| | Casinos/Gambling 28.5% | Stay in an all-inclusive resort9.7% | on trail)5.3% |
| | Visit a state or local park | Sailing or other water sports8.9% | White water rafting5.1% |
| lid | Visit National Parks 22.7% | Visit a Civil War battlefield or | Tennis |
| t | Day hiking | historic monument/location8.5% | Skiing or snowboarding5.0% |
| xs | Art galleries or museums 20.2% | Golf | Mountain biking |
| way)? | Attend concert, play or musical 18.2% | Visit environmental/ecological | Rock dimbing |
| | Attend a sporting event 17.4% | sites | Ranch vacation |
| | Attend a family reunion | Bird watching | Mountaineering 2.9% |
| | | | |

Figure 36 The State of the American Traveler – leisure trip activity analysis

Byway Travel Segments

A second source of information pertaining to byway traveler types is a landmark study completed more than a decade ago and is referenced by many byway organizations today. In their work for the National Scenic Byway Program, Strategic Marketing and Research, Inc. and Bates Midwest identified six potential travel segments that relate to most byways. These are:

History Buffs

- Historic sites
- Museums and culture
- Archaeological sites
- Educational attractions & activities
- Natural activities and beauty
- Enjoy nostalgia
- Scenic beauty
- Enjoy local flavor
- Memorable attractions



Most of the Iowa Great River Road interpretive sites and resources offer the characteristics listed above.

Iowa Great River Road CORRIDOR MANAGEMENT PLAN

March 3, 2015

- Outdoor recreation opportunities
- Water or beach activities
- Adventure
- Natural beauty and scenery

Outdoor Enthusiasts

- Seasonal variations
- Trails, hiking and biking

The state parks, Mississippi River access points, and federal lands resources associated with the Byway offer these amenities.

Perpetual Shoppers

- Shopping
- Antiquing
- Nightlife
- Interesting dining
- Locally produced goods

Shopping opportunities exist all along the Byway in urban and rural communities.

Variety Seekers

- Period of time to travel
- Unique experiences
- Variety of things to do
- Events

The Iowa Great River Road offers nature-based opportunities and wilderness experiences within short driving distances of larger population centers.

Classic Relaxers

- Unhurried pace
- Chance to relax

Touring the Iowa Great River Road will offer the traveler control over how much time to spend at any site.

Child-oriented

- Cost
- Things children will enjoy

Iowa Great River Road CORRIDOR MANAGEMENT PLAN

March 3, 2015

The Iowa Great River Road offers experiences appropriate for children and their families to enjoy.

Geographic Proximity

Another way to understand customers and users, and how to target market development of the Iowa Great River Road, is to think of users in degrees of familiarity or proximity to the Byway. From this perspective, promotion and market development can reach travelers, customers, and users in these categories:

Local residents living near the Iowa Great River Road who have little or no familiarity with the history or existence of the Byway. Market development for this segment would emphasize an introductory orientation to the overall theme of the Iowa Great River Road. Second home owners or repeat renters and people visiting friends or family are groups which can likely benefit from introductory orientations to the Byway.

Local residents living near the Byway who already know and appreciate the importance of certain local sites and stories. Market development for people in this group might develop the interpretive sub-themes or encourage travel along the Byway to visit other local sites beyond the immediate area.

State residents. A primary motivation for people in this group would be to recognize the Iowa Great River Road as an important and fascinating historic resource of their state's history.

Scenic Byway enthusiasts —people who seek out designated scenic byways as leisure travel destinations—will benefit from market development that relates the Iowa Great River Road to other historic byways of the United States.

State visitors who are the focus of market development programs of the state of Iowa as well as local tourism groups. Market development of the Iowa Great River Road for state visitors can and should complement travel experiences that are intended to develop non-resident tourism.



Iowa Great River Road CORRIDOR MANAGEMENT PLAN March 3, 2015

Specific Leisure Travel Segments Using the Byway

One of the most cost effective means of sustaining as well as expanding the number of visitors to the Iowa Great River Road is to focus on the existing populations of visitors who are already using the Byway. Four manifestations of expanding the existing visitor base are to:

- Extend an existing trip or visit by touring to a previously unvisited site or attraction.
- For repeat visitors, plan their next trip to be longer.
- Return during another time of the year in addition to a visitor's regular visit weekend or week.
- Invite another travel party to travel to the Byway.

Here are a few examples of how the existing population of Iowa Great River Road visitors could be 'expanded':

- 'Day-trippers'' originating from Des Moines, Chicago, or other points between can be encouraged to return during a different season or to stay overnight on their next trip.
- Summer sports enthusiasts can be urged to return during a different season for pursuing another type of outdoor recreation activity.
- State Park visitors can be encouraged to 'get more' from their admission by driving the Byway.
- Campground users can be informed they are staying on a National Scenic Byway and encouraged to take a day trip along the route.
- Motorcyclists can be encouraged to return with several other riders for the thrill of driving the Byway.
- Bicyclists traveling the Mississippi River Trail or other regional trails should be encouraged to return for additional rides or for a non-bicycle based Byway trip.
- Vintage and custom car clubs and enthusiasts can be encouraged and incentivized to return to enjoy the Byway's other experience opportunities.
- Visitors to Dubuque, Clinton, the Quad Cities, Burlington, Keokuk and all the smaller communities in between should be encouraged to explore the Byway.

The 2000 Corridor Management Plan for the Iowa Great River Road suggested the following targeted market segments:



- Local residents who are looking for something different to do close to home
- Local residents who are hosting friends and relatives
- Business that are recruiting new employees
- Schools that are developing curriculums for local study
- History buffs
- Nature seekers
- Business and leisure travelers as targeted by conventions and visitor bureaus along the Mississippi River
- Leisure travelers from Iowa as targeted by Eastern Iowa Tourism and Iowa Division of Tourism
- Leisure travelers from the Midwest as targeted by Eastern Iowa Tourism and Travel Iowa
- International markets develop by the National Mississippi River
 Parkway Commission and the *Mississippi River Country* program

These market segments listed above remain appropriate for future development. **The 2013 Iowa Great River Road Visitor Survey** report provides an overview of visitor segments engaged during the survey and also reveals challenges at engaging with varied market segments, including young travelers with or without children. Further initiatives will be necessary to connect with multiple market segments to determine their perceptions of the Iowa Great River Road and how marketing could be improved to better appeal to their interests and travel characteristics.

Additionally, the Iowa Great River Road would be well served by enhanced outreach to communities and counties to increase their levels of promoting the Iowa Great River Road. A marketing package could be developed to include consistent overview narrative, up-to-date contact and website information, the Iowa Great River Road pilot wheel logo, and appealing photographs.





13. ROADWAY MODIFICATION

A discussion of design standards relating to any proposed modification of the roadway. This discussion should include an evaluation of how the proposed changes may affect the byway corridor's intrinsic qualities.

As discussed in Section 1, Route Identification, several realignments to the official Iowa Great River Road route are recommended to showcase the corridor's intrinsic qualities and support the visitor experience.

Any future roadway projects along the route will be developed utilizing Context Sensitive Solutions (CSS), per the Iowa DOT's Policy 500.02 which outlines the following requirements during the project development process:

- Proactive involvement of the public, regulatory agencies and stakeholders early and throughout the project development process to build consensus.
- Concurrent development.
- Establishment and empowerment of multidisciplinary project management teams to provide project ownership, continuity and communication among the various development disciplines throughout the project development process.
- District oversight of projects.
- Early problem identification.
- Avoidance and mitigation of environmental impacts.
- Compliance with the National Environmental Policy Act (NEPA) and Section 404 of the Clean Water Act.
- Context sensitive solutions (CSS) is a collaborative, interdisciplinary approach that brings all stakeholders together to develop a transportation facility that fits within the physical setting and preserves scenic, aesthetic, historic and environmental resources while maintaining safety, mobility and the Department's commitment to financial stewardship.



Iowa Great River Road CORRIDOR MANAGEMENT PLAN March 3, 2015

In the national Mississippi River Parkway Commission's guide "Applying Context Sensitive Solutions to the Great River Road", the following elements were suggested as principles underlying the concept:

- Balance safety, mobility, community, and environmental goals in all projects
- Involve the public and affected agencies early and continuously
- Use an interdisciplinary team tailored to project needs
- Consider visual quality throughout project development
- Address all modes of travel
- Apply flexibility inherent in design standards

Context Sensitive Solutions asks transportation agencies to use byway stakeholder input to understand opportunities to enhance:

- the experience of the tourist,
- the road as an integral part of the river corridor landscape,
- the meaning of place and stories told,
- the natural setting,
- habitat and water quality,
- the recreational value of travel,
- the economic impact by creating a positive travel experience tourists want to return to,
- the impact of their decisions on the land and on the lives of those who seek a Mississippi River experience.

Context Sensitive Solutions asks stakeholders to:

- Develop an ongoing relationship with local and state road agencies.
- Explain what is unique about the Great River Road, the Mississippi River and the special places in each community.
- Become knowledgeable and active in the Project Development Process, maintenance procedures and road funding cycles.
- Help road officials think like a tourist. Help them help you preserve, protect and enhance those resources that attract and enrich a tourist's journey along the Great River Road.
- Celebrate successful projects and share visitor feedback when they note a positive byway experience or suggest improvements.



Iowa Great River Road CORRIDOR MANAGEMENT PLAN March 3, 2015 Counties and communities along the Iowa Great River Road can also enhance the roadway by implementing, or continuing to implement, Integrated Roadside Vegetation Management (IRVM) programs on city, county or state rights-of-way or areas adjacent to the Byway. The goal of IRVM is to provide an alternative to conventional roadside management practices. These conventional practices, including the extensive use of mowing and herbicides, were costly, frequently ineffective, and contributed to an increased potential for surface water contamination. IRVM integrates the use of native and other select types of vegetation with appropriate management techniques to produce a cost-effective, environmentally sound management alternative for roadsides. IRVM is implemented along federal and state highways through the coordination of the Iowa DOT. Counties and communities are also encouraged to develop and file an IRVM plan, making them then eligible to apply for funding through the Living Roadway Trust Fund (LRTF), established by the Iowa Legislature in July 1989. Examples of projects eligible for funding through this program are planning and public education, installation or initial maintenance and development, special staff training, special equipment, or increased protection for existing vegetation. All project applications must be sponsored by the county engineer or county conservation board.

To date, more than 50,000 acres of federal, state, county and city roadsides in Iowa have been planted to native grasses, wildflowers, and other select types of vegetation. Each of the ten counties along the Iowa Great River Road have an IRVM on file with the state. Additionally, nine counties have received native seeds through the Transportation Alternatives Seed Program, established in 1998.

| County | Years Awarded |
|------------|---------------|
| Allamakee | 13 |
| Clayton | 7 |
| Dubuque | 3 |
| Jackson | 0 |
| Clinton | 15 |
| Scott | 4 |
| Muscatine | 16 |
| Louisa | 6 |
| Des Moines | 17 |
| Lee | 9 |



Iowa Great River Road CORRIDOR MANAGEMENT PLAN March 3, 2015 Figure 37 Iowa Great River Road Counties Transportation Alternative Seed Program Participation

Iowa Transportation Improvement Program Projects

The following pages provide a summary of roadway infrastructure projects planned along state route segments of the Iowa Great River Road for 2015 to 2019. This information was derived from the Iowa DOT's Iowa Transportation Improvement Program report published in June 2014. Nearly \$181,000,000 of highway infrastructure projects are planned through 2019 along the Iowa Great River Road.



IOWA GREAT RIVER ROAD-RELATED TRANSPORTATION IMPROVEMENT PROGRAM PROJECTS, 2015 - 2019

| | | | | | Projec | ct Estimated | Costs | | |
|-----------------|---|-------|--------------------------|-------------|--------------|--------------|--------------|--------------|--------------|
| Route | Location | Miles | Type of Work | 2015 | 2016 | 2017 | 2018 | 2019 | Total |
| ALLAMAKEE COUNT | Ŷ | - | | - | • | - | | | |
| 9 | MISSISSIPPI RIVER IN LANSING (STATE SHARE) | | Bridge Cleaning | \$20,000 | \$20,000 | \$20,000 | \$20,000 | \$20,000 | \$100,000 |
| 26 | NEAR NCL OF LANSING | 0.1 | Grade | \$1,241,000 | | | | | \$1,241,000 |
| | | | | | | | Allan | nakee Total: | \$1,341,000 |
| CLAYTON COUNTY | | | | | | | | | |
| 18 | MISSISSIPPI RIVER IN MARQUETTE (STATE SHARE) | | Bridge Cleaning | \$20,000 | \$20,000 | \$20,000 | \$20,000 | \$20,000 | \$100,000 |
| 18 | MISSISSIPPI RIVER IN MARQUETTE (STATE SHARE) | | Bridge Deck Overlay | | | | \$1,800,000 | | \$1,800,000 |
| | | | | | | | Cl | ayton Total: | \$1,900,000 |
| DUBUQUE COUNTY | | | | | | | | | |
| 20 | MISSISSIPPI RIVER IN DUBUQUE (STATE SHARE) | | Bridge Cleaning | \$25,000 | \$25,000 | \$25,000 | \$25,000 | \$25,000 | \$125,000 |
| | · · · · · · · · · · · · · · · · · · · | | Bridge Painting | \$400,000 | | | | | \$400,000 |
| 20 | MISSISSIPPI RIVER IN DUBUQUE (STATE SHARE) | | Lighting | | | | \$750,000 | | \$750,000 |
| | IN DUBUQUE, FROM US 61/151 TO US 20 (SW ARTERIAL) | 10 | Bridge New | \$2,200,000 | | \$37,700,000 | | | \$39,900,000 |
| | | | Culvert New | \$2,700,000 | | | | | \$2,700,000 |
| | | | Grade | \$6,700,000 | \$23,300,000 | | | | \$30,000,000 |
| | | | Pave | | \$1,300,000 | | \$23,500,000 | | \$24,800,000 |
| 52 | JACKSON CO TO US 61 | 8.1 | Pavement Rehab | \$4,000,000 | | | | | \$4,000,000 |
| 52 | 1.1 Mi S of US 61/151 | | Slope Improvement | \$381,000 | | | | | \$381,000 |
| 52 | GRANDVIEW AVE, 1.2 Mi S OF US 20 IN DUBUQUE | | Bridge Rehabilitation | \$266,000 | | | | | \$266,000 |

| | | | _ | Turne of | | Project | Estimated | Costs | | |
|--------------|------|--|-------|--------------------------|-------------|--------------|-----------|-------------|-------------|---------------|
| | oute | Location | Miles | Type of Work | 2015 | 2016 | 2017 | 2018 | 2019 | Total |
| | 52 | IN DUBUQUE, FROM WHITE ST TO CENTRAL AVE (STATE SHARE) | 0.1 | Pavement Rehab | \$500,000 | | | | | \$500,000 |
| | 52 | STREAM, 0.2 MI S OF CO RD D10 | | Bridge Deck Overlay | | | \$320,000 | | | \$320,000 |
| | 52 | 1.3 MI E OF FIVE POINTS RD/S MOUND RD (E OF RICKARDSVILLE) | 0.1 | Grade | \$51,000 | | | | | \$51,000 |
| | 61 | IN DUBUQUE, FROM LAKE ELEANOR RD TO US 52 | 0.9 | Pavement Rehab | \$1,000,000 | | | | | \$1,000,000 |
| | 61 | MISSISSIPPI RIVER IN DUBUQUE (STATE SHARE) | | Bridge Cleaning | \$20,000 | \$20,000 | \$20,000 | \$20,000 | \$20,000 | \$100,000 |
| | | | | Bridge Rehabilitation | \$100,000 | | | | | \$100,000 |
| | | | | | | | | Dub | uque Total: | \$105,393,000 |
| JACKSON COUL | | | | | | | | | | |
| | 52 | MISSISSIPPI RIVER AT SABULA (STATE SHARE) | | Bridge Cleaning | \$15,000 | \$15,000 | \$15,000 | \$15,000 | \$15,000 | \$75,000 |
| | 52 | MISSISSIPPI RIVER AT SABULA (STATE SHARE) | | Right of Way | \$150,000 | | | | | \$150,000 |
| | | | | Wetland Mitigation | \$350,000 | | | | | \$350,000 |
| | | | | Bridge Replacement | | \$36,600,000 | | | | \$36,600,000 |
| | 52 | MISSISSIPPI RIVER OVERFLOW IN SABULA | | Right of Way | | | \$20,000 | | | \$20,000 |
| | | | | Bridge Replacement | | | | \$8,350,000 | | \$8,350,000 |
| | 52 | MAQUOKETA RIVER, 3.2 MI S OF CO RD Z34 | | Bridge Deck Overlay | | | \$550,000 | | | \$550,000 |
| | 52 | TETE DES MORTS CREEK TO NCL OF ST. DONATUS | 0.6 | Pavement Rehab | \$600,000 | | | | | \$600,000 |
| | 67 | IA 64 INTERSECTION W OF SABULA | 0.1 | Grade | | | \$97,000 | | | \$97,000 |
| CLINTON COUN | TV | | | | | · | | Jac | kson Total: | \$46,792,000 |
| | | | | Deidere | ¢00.000 | ¢00.000 | ¢00.000 | ¢00.000 | #00.000 | ¢400.000 |
| | 30 | MISSISSIPPI RIVER IN CLINTON (STATE SHARE) | | Bridge Cleaning | \$20,000 | \$20,000 | \$20,000 | \$20,000 | \$20,000 | \$100,000 |

| | | | | Tume of | | Project | t Estimated (| Costs | | |
|---------|-------|--|-------|--------------------------|-------------|-----------|---------------|----------|--------------|------------|
| | Route | Location | Miles | Type of Work | 2015 | 2016 | 2017 | 2018 | 2019 | Total |
| | | | | Bridge Rehabilitation | | \$200,000 | | | | \$200,00 |
| | 136 | MISSISSIPPI RIVER IN CLINTON (STATE SHARE) | | Bridge Cleaning | \$20,000 | \$20,000 | \$20,000 | \$20,000 | \$20,000 | \$100,00 |
| | | | | Bridge Painting | \$2,000,000 | | | | | \$2,000,0 |
| | | · | • | | · | | | C | inton Total: | \$2,400,00 |
| сотт со | UNTY | | | | | | | | | |
| | 67 | MISSISSIPPI RIVER IN DAVENPORT (STATE SHARE) | | Bridge Cleaning | \$25,000 | \$25,000 | \$25,000 | \$25,000 | \$25,000 | \$125,00 |
| | | | | Rip Rap | \$250,000 | | | | | \$250,0 |
| | 74 | MISSISSIPPI RIVER BRIDGE APPROACH SPAN IN BETTENDORF (EB & WB) | | Bridge Rehabilitation | \$1,000,000 | | | | | \$1,000,00 |
| | 74 | MISSISSIPPI RIVER IN BETTENDORF (NB) - STATE SHARE | | Bridge Cleaning | \$25,000 | \$25,000 | \$25,000 | \$25,000 | \$25,000 | \$125,0 |
| | | | | Bridge Rehabilitation | \$750,000 | | \$400,000 | | | \$1,150,0 |
| | | | | Lighting | \$250,000 | | | | | \$250,0 |
| | 74 | MISSISSIPPI RIVER IN BETTENDORF (SB) - STATE SHARE | | Bridge Cleaning | \$25,000 | \$25,000 | \$25,000 | \$25,000 | \$25,000 | \$125,0 |
| | | | | Bridge Rehabilitation | \$750,000 | | \$400,000 | | | \$1,150,0 |
| | | | | Lighting | \$250,000 | | | | | \$250,0 |
| | 80 | MISSISSIPPI RIVER IN LE CLAIRE (STATE SHARE) | | Bridge Cleaning | \$75,000 | \$75,000 | \$75,000 | \$75,000 | \$75,000 | \$375,0 |
| | 280 | MISSISSIPPI RIVER IN DAVENPORT (STATE SHARE) | | Bridge Cleaning | \$20,000 | \$20,000 | \$20,000 | \$20,000 | \$20,000 | \$100,0 |
| | 461 | BUSINESS 61 OVER IA 22, IN DAVENPORT | | Bridge Replacement | | | | | \$1,850,000 | \$1,850,0 |
| | 461 | IN DAVENPORT, FROM RIVER DR TO 12TH ST (SB) STATE SHARE | 0.8 | Pavement Rehab | \$800,000 | | | | | \$800,0 |
| | | | | | · | | · | | Scott Total: | \$7,550,0 |

| | | | | | | Projec | t Estimated (| Costs | | |
|------------|--------|--|-------|------------------------|--------------|----------|---------------|----------|--------------|--------------|
| | Route | Location | Miles | Type of Work | 2015 | 2016 | 2017 | 2018 | 2019 | Total |
| MUSCATINE | | | | | | | | | | |
| | 22 | STREAM, 2.9 MI E OF IA 38 | | Bridge Deck Overlay | | | \$150,000 | | | \$150,000 |
| | 92 | US 61 NORTHEASTERLY TO THE INTERSECTION OF IA 92/IA 38 (TRANSFER OF JURISDICTION) | 3.9 | Grade and Pave | \$13,000,000 | | | | | \$13,000,000 |
| | 92 | MISSISSIPPI RÍVER IN MUSCATINE (STATE SHARE) | | Bridge Cleaning | \$25,000 | \$25,000 | \$25,000 | \$25,000 | \$25,000 | \$125,000 |
| | | | | Bridge Painting | | | \$1,500,000 | | | \$1,500,000 |
| | | | | 0 | | | | Musc | atine Total: | \$14,775,000 |
| LOUISA COU | NTY | | | | | | | | | |
| | | | | | | | | Le | ouisa Total: | \$0 |
| DES MOINES | COUNTY | (| | | | | | | | |
| | 34 | MISSISSIPPI RIVER IN BURLINGTON (STATE SHARE) | | Bridge Cleaning | \$25,000 | \$25,000 | \$25,000 | \$25,000 | \$25,000 | \$125,000 |
| | | | | Grade and Pave | \$227,000 | | | | | \$227,000 |
| | | | | | | | | Des Mo | oines Total: | \$352,000 |
| LEE COUNTY | , | | | | | | | | | |
| | 136 | MISSISSIPPI RIVER IN KEOKUK (STATE SHARE) | | Bridge Cleaning | \$20,000 | \$20,000 | \$20,000 | \$20,000 | \$20,000 | \$100,000 |
| | | | | | | | | | Lee Total: | \$100,000 |

GRAND TOTAL: \$180,603,000

14. INTERPRETATION PLAN

A description of plans to interpret the significant resources of the scenic byway.

Byway travelers on the Iowa Great River Road enjoy the benefits of numerous independent and well-established interpretation and education programs. Archaeology; Native American and pre-settlement history; exploration; international, national and lowa history; customs and traditions; natural history; and the arts and folklife are all interpreted with a connection to the Mississippi River along the Iowa Great River Road and in its (XXX number) communities. Interpretation providers range across a broad spectrum including: the National Park Service; the US Fish and Wildlife Service; the US Army Corps of Engineers; county-level conservation board, historical societies, convention and visitor bureaus; and an extensive offering of commercial or private tours and trips. Many travelers take advantage of the myriad of travel, history, and tour guide books available in libraries, bookstores and online to supplement interpreter-led programs and hundreds of static exhibits. Traveling the Iowa Great River Road is rich with opportunities to learn, feel, and engage with its intrinsic qualities.

The **Summary Report of Representative Intrinsic Qualities and Resources** (as discussed in Section 2) provides a comprehensive catalogue of intrinsic qualities, resources and sites that are supplemented by structured interpretation opportunities for Iowa Great River Road travelers.

The National Mississippi River Parkway Commission designates interpretive centers as part of its Great River Roajd Network of Museums and Interpretive Centers. Interested facilities are requirement to submit an application to the Commission and applications are reviewed annually by the Heritage and Culture Committee of the National Mississippi River Parkway Commission. Each application must include a letter of endorsement by a state Commissioner and must answer the following questions:



Iowa Great River Road CORRIDOR MANAGEMENT PLAN March 3, 2015

1. What story does your institution tell about the Mississippi River as part of its regular daily visitor experience? How does it relate to the

themes for interpretation which are attached? Why do you feel that this significant aspect or relationship to the river is presented at a high level of quality? Describe the quality of the visit your guests receive.

- 2. What is the length of stay for the typical visitor experience at your institution?
- 3. Please provide what you consider an average time, what you consider a short stay and what you consider a long stay for regular attendance.
- 4. What educational or interpretive programs beyond exhibits do you conduct that interpret the Mississippi River or some significant aspect or relationship to the river?
- 5. What are your published and regular hours? Please describe hours for various seasons.
- 6. What is the annual attendance for regular museum hours at your site, exclusive of special events? What is the admission fee?
- 7. What is your proximity to the Great River Road?
- 8. Did you enclose a letter of endorsement from your state Mississippi River Parkway Commissioner?

In addition, applicants are required to respond to the following questions about duties and obligations:

- Members of the network must have the Great River Road map at their site, at a minimum for reference, but preferably for sale or for distribution to visitors. One map will be provided as will an order form for additional maps. Will you agree to stock and/or sell the Great River Road map?
- 2. Members of the network must ensure that front line personnel who have contact with the public are knowledgeable of and will promote the Great River Road and the museums and interpretive



centers in the region. Describe how you will ensure that your front line personnel will be trained, briefed and monitored.

- 3. Are you willing to display signage at your center showing that you are a member of the Great River Road Network? This may be inside or outside signage, but must be prominently displayed. Where will you display the Interpretive Center sign?
- 4. Are you willing to secure the needed funds to have an officially approved Great River Road Interpretive Center sign erected at your site?

Finally, applicants are required to respond to the following questions about their capacity:

- Do you have access to the internet? If your facility has a website, what is the address? Do you have the ability to post the www.experiencemississippiriver.com website on your website?
- 2. Do you have traveling exhibit space? If so, what size is it in square footage? Would you be willing or interested in hosting a traveling exhibit?

Seventy-two facilities have received designation as official Great River Road Interpretive Centers along the 10-state route. Iowa contributes an impressive eleven of these, which include:

- Effigy Mounds National Monument, Harpers Ferry | Allamakee and Clayton Counties
- Iowa DNR Guttenberg Fish Hatchery & Aquarium, Guttenberg | Clayton County
- National Mississippi River Museum & Aquarium & National Rivers Hall of Fame, Dubuque | Dubuque County
- Mines of Spain Recreation Area/E.B. Lyons Interpretive Center, Dubuque | Dubuque County
- Hurstville Interpretive Center, Maquoketa | Jackson County
- The Sawmill Museum, Clinton | Clinton County
- Mississippi River Eco Tourism Center, Camanche | Clinton County
- Buffalo Bill Museum & River Pilots Pier, LeClaire | Scott County



- Putnam Museum of History & Natural Science, Davenport | Scott County
- Nahant Marsh Education Center, Davenport | Scott County
- Pine Creek Grist Mill, Muscatine | Muscatine County
- Muscatine History & Industry Center, Muscatine | Muscatine County
- Toolesboro Indian Mounds & Museum, Wapello | Louisa County
- Old Fort Madison, Fort Madison | Lee County
- George M. Verity Riverboat Museum, Keokuk | Lee County

Figure 38 Great River Road Interpretive Plan and Tool Kit cover



Iowa Great River Road CORRIDOR MANAGEMENT PLAN March 3, 2015 Valuable guidance for interpreting the stories of the Iowa Great River Road is provided by the **Great River Road Interpretive Plan and Toolkit** produced by the Mississippi River Parkway Commission in 2004. No other document provides such a thorough and unifying overview for the interpretation of the many resources of the Great River Road across the ten states through which the Great River Road travels.

The Great River Road Interpretive Plan and Toolkit lays out an overall theme and 11 sub-themes which are outlined below. Additionally, the **Great River Road Interpretive Plan and Toolkit** provides more than 50 sample stories to illustrate the various themes.

Overall Interpretive Theme for the Great River Road: **The Mississippi River is the flow of life shaping land and peoples.**

Theme 1: The Mississippi River is a ribbon of life for people, plants, and animals.

Theme 2: As the river has influenced people, people have influenced the river.

Theme 3: The Mississippi River has nurtured prehistoric and historic cultures.

Theme 4: The Mississippi River inspires a variety of folk life, literary, fine art, and musical forms.

Theme 5: The Mississippi River has profoundly shaped American history.

Theme 6: The strategic importance of the Mississippi River has resulted in conflict between nations and peoples.

Theme 7: Mississippi River architecture reflects distinctive styles affected by cultural and natural resources.

Theme 8: The Mississippi River is one of the world's great rivers noted for its beauty, grandeur, and diversity.

Theme 9: The history of Mississippi River transportation is a dramatic story reflecting the river's economic and commercial importance.

Theme 10: Mississippi River towns and cities reflect mid-19th century life.

Theme 11: The Mississippi River is a working river sustaining many industries.

Presently, the **Great River Road Interpretive Plan and Toolkit** has not been utilized in coordinating, developing, or evaluating interpretive experiences along the Iowa Great River Road. The document has not been provided to designated interpretive centers, nor to the myriad of other interpretive resources sites located within the Iowa Great River Road corridor. Existing interpretive providers could benefit greatly from understanding the broader context within which their sites operate. Communities and organizations seeking to develop a new facility or expand programming could draw on the Great River Road Interpretive Plan and Toolkit as a resource for guiding their decisions and actions.

The Iowa Mississippi River Parkway Commission can take the following actions to improve interpretation along the Iowa Great River Road:

- 1. Review the Great River Road Interpretive Plan and Toolkit
- 2. Distribute the Great River Road Interpretive Plan and Toolkit to all designated interpretive centers and interpretive resource sites
- 3. Hire a qualified consultant to develop an Interpretive Master Plan for the Iowa Great River Road which uses the Great River Road Interpretive Plan and Toolkit as a foundation. This plan would identify which of the sub-themes and associated stories would be appropriate for the Iowa Great River Road to focus; establish learning, behavioral and emotional objectives; assess existing interpretive resources; identify gaps in interpretive communication



or determine where duplication can be reduced; suggest opportunities for additional interpretive resource development, enhancement, and coordination; and outline effective media for interpretive communication.





Figure 39 Signs marking all designated Great River Road Interpretive Centers along the 10state route

| Overall The me | The Mississ | sippi River is | the flow o | f life shapin | g land and p | peoples. | | | |
|--|---|--|--|--|---------------------------|--|---|---|---|
| Individual Themes | Theme 1: 1 | The Mississippi | River is a ribb | on of life for p | eople, plants a | nd animals. | | | |
| | | ., | | | | | | | |
| Intrinsic | | | | | | | | | |
| Quality | Natural Recreational Scenic | | | | | | | | |
| | 1-a | 1-b | 1-c | 1-d | 1-e | 1-f | 1-g | 1-h | 1-1 |
| | The Missis sippl River system hosts usatly diverse habitatists, including sloughs, site channels, and oxbour lakes, which support a wide variety of plaint and animal species comprising a significant component of the compares neoconic stepping as a nationally significant ecosystem. | Prior to settlement by Europeans and Hydrologie molification, the Mississippi River flooded approximately 21 million acres (depositing mich alluwid sediments dares offorest weltand Today fewerthan 5 million acres of these forests remain as important sources for timber and wikilife habitat. The rich alluwid s oils support agricultural production. | The Mississipp River is how to many rare, timeatened, and endangered species, no Luding both state-listed species. Federally listed species are bold deagle percegrine fait on, Louisiana black bear, pallid shugeon, Mis sissauga rattler, and hor heshwater millus Sr. Higgins eye and fat pock etbook. | The Missis sippl River has international importance as a migratory contrionform mid-continent under-foout populations. The river kontrol is also important for mainterance, corne ervation, and presentation of diverse mid-continent fish and u faille populations. | in the Mississippi River, | The Mississ ppl River is a dynamic system involving estim entation; ension, charnel charges, floods, and droughts. | The Mississipp River's watershed - about (520,000 square miles - extends from the Alleghery Mourtains and drains parts oftwo Canadian provinces and 31 states. | The natural history of the M is sissippt River, including its geography, geology, floia, fauna, and ex dogy, is a uital component in the river's importance and relationship to the entire United States. | The origin, character, and development of the river's landtoms an effect tuman use of the river contrilor. |
| Effigy Mounds National Monument, Harpers Ferry | | | | | | | | | |
| Iowa DNR Guttenberg Fish Hatchery & Aquarium, Guttenberg | | | | | | | | | |
| National Mississippi River Museum & Aquarium, Dubuque | | | | | | | | | |
| Mines of Spain Recreation Area/E.B. Lyons Interpretive Center, Dubuque | | | | | | | | | |
| Hurstville Interpretive Center, Maquoketa | | | | | | | | | |
| The Sawmill Museum, Clinton | | | | | | | | | |
| Mississippi River Eco Tourism Center, Camanche | | | | | | | | | |
| Buffalo Bill Museum & River Pilots Pier, LeClaire | | | | | | | | | |
| Putnam Museum of History & Natural Science, Davenport | | | | | | | | | |
| Nahant Marsh Education Center, Davenport | | | | | | | | | |
| Muscatine History & Industry Center, Muscatine | | | | | | | | | |
| Toolesboro Indian Mounds & Museum, Wapello | | | | | | | | | |
| Old Fort Madison, Fort Madison | | | | | | | | | |
| George M. Verity Riverboat Museum, Keokuk | | | | | | | | | |

| Overall The me | The Mississ | sippi River is | the flow o | f life shapin | g land and | peoples. | | |
|--|--|-----------------|----------------|---|---|---|---|--|
| Individual Themes | Theme 2: | As the river ha | s influenced p | eople, people | have influence | d the river. | | |
| Intrinsic | | | | | | | | |
| Quality | Historic Natural Recreational Scenic | | | | | | | |
| | 2-a | 2-Ь | 2-c | 2-d | 2-е | 2-f | 2-g | 2-h |
| Example Stories | Local, state, and federal agencies regulate, protext, preserve, and enhance natural resource. State-of the- art resource anaragement and environmental environmental environmental in both the upper and lower hit sissispip River restore wetlands. A large potion of the upper river corridor is a federally designated refuge. | | | Sedmentation alters fish and willife hakitats, impedes commensial and recreational navigation, increase is frequency of dredging and can contaivate to degraded water quality contitions. Historical eros ion and displacement of tich tops oil of the Midwest and way of the, but have nave had negative effects on Midwest agrix dhare and way of the, but have maintain the delta in Louis iana. | Exotic plant and animal species pose severe threads to the huer's natural infabitant's and munk iped, industrial, and recreational activities on the river. | Polidants from a number of sources, including spills, continue to degrade Missis sippi River water quality. This results in fish consumption advisories, non-attainment of water quality standards, gage blooms, nutriert enrichment, high turkishy, populations of intolenant aquatic species. | The cumulative effects of rec ort human intervention in the Mississippi River natural system are many: charrnel motifactions frave athered erosion cycles, charrnel bed stability, and sediment loads. | The M is sissipp River is a major recreational resource. The river's easy access and diverse resources athract millions of people ammuly, but the increasing number of people using the river creates problems and concerns am ong different us or groups. |
| Effigy Mounds National Monument, Harpers Ferry | | | | | | | | |
| Iowa DNR Guttenberg Fish Hatchery & Aquarium, Guttenberg | | | | | | | 0 | |
| National Mississippi River Museum & Aquarium, Dubuque | | | | | | | | |
| Mines of Spain Recreation Area/E.B. Lyons Interpretive Center, Dubuque | | | | | | | 2 | |
| Hurstville Interpretive Center, Maquoketa | | | | | | | | |
| The Sawmill Museum, Clinton | | | | | | | | |
| Mississippi River Eco Tourism Center, Camanche | | | | | | | | |
| Buffalo Bill Museum & River Pilots Pier, LeClaire | | | | | | | | |
| Putnam Museum of History & Natural Science, Davenport | | | | | | | | |
| Nahant Marsh Education Center, Davenport | | | | | | | | |
| Muscatine History & Industry Center, Muscatine | | | | | | | 0 | |
| Toolesboro Indian Mounds & Museum, Wapello | | | | | | | | |
| Old Fort Madison, Fort Madison | | | | | | | | |
| George M. Verity Riverboat Museum, Keokuk | | | | | | | | |

| U.T.L | T1 | | 11 (1 | (4) |
|--|---|---|-------|--|
| Overall The me | | | | filfe |
| | | nd and peop | | |
| Individual Themes | | The Mississippi of historic cult | | tured |
| | | | | |
| Intrinsic Quality | Archaeological Cultural Historic | | | |
| | 3-a | 3-b | 3-c | 3-d |
| Example Stories | European times beginning around 12,000 | Mississippi Rin er system influenced cultural derecopments in the Midwest and Old Southwest that distinguishest these regions from their sourdreparts on the East Coast | | Human initiabilitants of the Mi sissippi River Valley have adapted to its rich biofor resources; these adaptations, which moviee hurding, fishing and resource-gathering techniques, a great valley of underen at and water-related im ateinia suture, and certuries of Tak wisidom, constitute an essential unit of Mi sissippi River es ological analysis. |
| Effigy Mounds National Monument, Harpers Ferry | | | | |
| Iowa DNR Guttenberg Fish Hatchery & Aquarium, Guttenberg | | | | |
| National Mississippi River Museum & Aquarium, Dubuque | | | | |
| Mines of Spain Recreation Area/E.B. Lyons Interpretive Center, Dubuque | | | | |
| Hurstville Interpretive Center, Maquoketa | | | | |
| The Sawmill Museum, Clinton | | | | |
| Mississippi River Eco Tourism Center, Camanche | | | | |
| Buffalo Bill Museum & River Pilots Pier, LeClaire | | | | |
| Putnam Museum of History & Natural Science, Davenport | | | | |
| Nahant Marsh Education Center, Davenport | | | | |
| Muscatine History & Industry Center, Muscatine | | | | |
| Toolesboro Indian Mounds & Museum, Wapello | | | | |
| Old Fort Madison, Fort Madison | | | | |
| George M. Verity Riverboat Museum, Keokuk | | | | |

| Overall The me | The Mississ | ippi River i | s the flow o | f life shapin | g land and I | peoples. |
|--|--|--|---|--|--|--|
| Individual Themes | Theme 4: musical form: | | l River inspires | a variety of fo | lk life, literary | , fine art, and |
| Intrinsic Quality | and the second sec | | | | | |
| Example Stories | includes folk, gospel, | 4-b The Mississ ppi River Valley nourished a rich oral tradition that contributed to a distinctive regional ilterature and nutured and disse minated regional linguistic diversity. | 4 The fluidity of populations in "golden eral" sizer towns (before lock and dum) gaue the settlements a direct e and bolsterous character. Long-lasting starectypes of "hire rat" behavior and character emerged, funishing never-ending fuel for literary in aginations and combinuting to the American frontier's mythology. | folk, and popular culture can be traced both east | River survives among the few people whose | 4-f The Mississ topi Ru er Valley has a multicultural history, with many ethnic peoples pays has significant roles and contrikting to the arts, letters, music, historic events, and traditional culture. |
| Effigy Mounds National Monument, Harpers Ferry | | | | | | |
| Iowa DNR Guttenberg Fish Hatchery & Aquarium, Guttenberg | | | | | | |
| National Mississippi River Museum & Aquarium, Dubuque | | | | | | |
| Mines of Spain Recreation Area/E.B. Lyons Interpretive Center, Dubuque | | | | | | |
| Hurstville Interpretive Center, Maquoketa | | | | | | |
| The Sawmill Museum, Clinton | | | | | | |
| Mississippi River Eco Tourism Center, Camanche | | | | | | |
| Buffalo Bill Museum & River Pilots Pier, LeClaire | | | | | | |
| Putnam Museum of History & Natural Science, Davenport | | | | | | |
| Nahant Marsh Education Center, Davenport | | | | | | |
| Muscatine History & Industry Center, Muscatine | | | | | | |
| Toolesboro Indian Mounds & Museum, Wapello | | | | | | |
| Old Fort Madison, Fort Madison | | | | | | |
| George M. Verity Riverboat Museum, Keokuk | | | | | | |

| Overall The me | The Mississ | ilppi River is | the flow o | f life shapin | g land and | peoples. | | |
|--|---|---|--|--|--|--|---|--|
| Individual Themes | Theme 5: " | Theme 6: The strategic importance of the Mississippi River has resulted in conflict between nations and peoples. | | | | | | |
| Intrinsic Quality | 10 between tot in the | | | | | | Cultural Historic | |
| | 5-2 The historical Mississippi River fur bade merged Indian and European outhrees. Native people, trappers, and the parent interacted to have an impact on European settlement; regional economic growth, European American and American Indian cuture, and American American Indian cuture, and American American Indian cuture, American Indian Cuture, As the fur bade moved thans-Mississippi west opened to American settlement. | 5-b The central story of post- Columbian American Indian Inistory in the Mississippi fixer valler jis the process by utilidh European and American settlers displaced native tribes and disrupted their outbrail base. | 5-c The History of the Mississippi River is significant not only to Americans but to Europeans, as the river was an important border zone between rival colonial powers and pigwed a major nole in opening the continent to French, Spanish, British, and America exploration trade, and settlement | 5-4 The M is sissippi River system (including the provided access to the interior and southern outlet for surplus goods, with the west instead of with the west instead of politic at unity uith the Louis inna Purchase, supported the spread of the southern cotion economy and size ary- based labor system, and sustained a distinct American outbure | 5-c Shurary became a significant political economic, and social issue in American history because of its expansion into the Mississippi River V Valley. The view musa central to the operations acentral to the operations or the plantical or anto on di a planting "bristooracy" in the antebiellum South, which dominated political, economic, and social affairs in the lower Mississippi River Valley. The river also seried to transport enslawed people downiver and offered a route noth to | 5-f By providing growth and opportunity, the Mississippi River Valey supported an American democracy composed of individuals with strong beliefs in social ideals, responsibility, and populist reform. | 6-a The Mis sissippi River has played a central role in American an Indian, American, and riternational military ristory. The river was a prize of war and a boundary in treatiles. It also served as home to Chill War presidents and generals, and became key to the Chill War's outo ome Later, I supported mobilization in World War II. | |
| ffigy Mounds National Monument, Iarpers Ferry | | | | | | | | |
| owa DNR Guttenberg Fish łatchery & Aquarium, Guttenberg | | | | | | | · · · · · | |
| lational Mississippi River Museum & Aquarium, Dubuque | | | | | | | 2 | |
| fines of Spain Recreation vrea/E.B. Lyons Interpretive Center, Jubuque | | | | | | | | |
| lurstville Interpretive Center, Naquoketa | | | | | | | | |
| he Sawmill Museum, Clinton | | | | | | | | |
| Aississippi River Eco Tourism Center, Camanche | | | | | | | 9 | |
| Buffalo Bill Museum & River Pilots Pier, LeClaire | | | | | | | | |
| Putnam Museum of History & latural Science, Davenport | | | | | | | | |
| lahant Marsh Education Center, Javenport | | | | | | | | |
| Auscatine History & Industry Senter, Muscatine | | | | | | | | |
| oolesboro Indian Mounds & Auseum, Wapello | | | | | | | | |
| Did Fort Madison, Fort Madison | | | | | | | | |
| George M. Verity Riverboat Juseum, Keokuk | | | | | | | | |

| Overall The me | The Mississ | sippi River is | the flow o | f life shapin | g land and | peoples. | |
|--|---|--|---|--|--|--|---|
| Individual Themes | | Mississippi Rive Itural and nat | Theme 8: The Mississippi River is one of the world's great rivers noted for its beauty, grandeur and diversity. | | | | |
| Intrinsic Quality | - battering that has a second seco | Natural Recreational Scenic | | | | | |
| Example Stories | 7-2 Architectural styles in Missi sispip Rivertowns were affected by climate, topography, natural resources, ethnic outbure, and construction dates. | 7-b Consistent an intectual styles in M is sissipi River towns reflect rapid communication and flow of ideas along the iver, the rapidity within the inter was settled, the outharal backgrounds of the first imigrants to make permanent settlements, and a deep outharal and communicative gap between river people and intend farming people. | 7-c Vernacular architecture along the MS sissippi Riber eveals many ethnic influences. | 7-4 Surviving river town architecture represents the boom years of weath along the river, weath generated through transportation and other river-tassed commercial activities. | 7-e The ethnic diversity of the small in er tourns provides international violitors with shared architecture, language, cutural events, and history. | River conidor remain one of the nation's "best-kept | |
| Effigy Mounds National Monument, Harpers Ferry | | | | | | | |
| Iowa DNR Guttenberg Fish Hatchery & Aquarium, Guttenberg | | | | | | | |
| National Mississippi River Museum & Aquarium, Dubuque | | | | | | | |
| Mines of Spain Recreation Area/E.B. Lyons Interpretive Center, Dubuque | | | | | | | |
| Hurstville Interpretive Center, Maquoketa | | | | | | | |
| The Sawmill Museum, Clinton | | | | | | | |
| Mississippi River Eco Tourism Center, Camanche | | | | | | | |
| Buffalo Bill Museum & River Pilots Pier, LeClaire | | | | | | | |
| Putnam Museum of History & Natural Science, Davenport | | | | | | | |
| Nahant Marsh Education Center, Davenport | | | | | | | |
| Muscatine History & Industry Center, Muscatine | | | | | | | 0 |
| Toolesboro Indian Mounds & Museum, Wapello | | | | | | | |
| Old Fort Madison, Fort Madison | | | | | | | |
| George M. Verity Riverboat Museum, Keokuk | | | | | | | |

| Overall The me | The Mississippi River is the flow of life shaping land and peoples. | | | | | | | | |
|--|---|--|---|---|---|---|--|--|--|
| Individual Themes | Theme 9: The history of Mississippi River transportation is a dramatic story reflecting the river's economic and commercial importance. | | | | | | | | |
| Intrinsic | | | | | | | | | |
| Quality | a barranta tot t | | | | | | | | |
| Example Stories | uital interstate trade route | 9-b Mississippi navigation has evolved from the thrare portation of goods in digoots, progress, inits, bateaux, flathoats, and keeboats to the heyday of the steamboat en to establish ment of the presert hiand waterway system with its towhoat and barges. | 9-c Eastern attempts to reach the Mississippi, the interoriver of commence, resulted in internal improvement such as canab, tumpikes, knodges, and nailroads. | 9-4 Evidence of Historic river transportation is preserved in the numerous adoutmented and undocumented shipures is that are recorded for the Mi sissippi River channels and its loadkwaters. | 9-e The Missis sippi River plays an important role in buk commodity transportation and world trade and provides the nation's most inexpensive means of transportation. | 9-f The Mississippi Ruer System is a federally designated navigation channel, providing economic bendits to river communities and the region | | | |
| Effigy Mounds National Monument, Harpers Ferry | | | · | | | | | | |
| Iowa DNR Guttenberg Fish Hatchery & Aquarium, Guttenberg | | | | | | | | | |
| National Mississippi River Museum & Aquarium, Dubuque | | | | | | | | | |
| Mines of Spain Recreation Area/E.B. Lyons Interpretive Center, Dubuque | | | | | | | | | |
| Hurstville Interpretive Center, Maquoketa | | | | | | | | | |
| The Sawmill Museum, Clinton | | | | | | | | | |
| Mississippi River Eco Tourism Center, Camanche | | | | | | | | | |
| Buffalo Bill Museum & River Pilots Pier, LeClaire | | | | | | | | | |
| Putnam Museum of History & Natural Science, Davenport | | | | | | | | | |
| Nahant Marsh Education Center, Davenport | | | | | | | | | |
| Muscatine History & Industry Center, Muscatine | | | | | | | | | |
| Toolesboro Indian Mounds & Museum, Wapello | | | | | | | | | |
| Old Fort Madison, Fort Madison | | | | | | | | | |
| George M. Verity Riverboat Museum, Keokuk | | | | | | | | | |

| Overall The me | The Mississippi River is the flow of life shaping land and peoples. | | | | | | | |
|--|---|---|---|---|---|--|--|--|
| Individual Themes | Theme 10: | Mississippi Ri nid-19 th centu | Theme 11: The Mississippi River is a working river sustaining many industries. | | | | | |
| Intrinsic Quality | (a) (a) (b) (b) (b) (b) (b) (b) (b) (b) (b) (b | | | Cultural Historic | | | | |
| Example Stories | 10-a | 10-b The physical by out of nier tours provides access to the river and to adjacent lands, securing an exoronic and cuthual advartage over inland towns. | 10-c Navigation and flood control improvements on the Missispipi have changed the iver's landscape to such an extent flast both the upper and lower Missis sippi markedly from the natural iver viewed by Indians, explores, and early settlers. | 11-a Many industries depend on the river for water sower and transportation and use the river for its natural resources. | 11-b Historia river-based industries, including commercial fishing, pearl button, ice lead, and timber, have given way to the prosent-day oil, cement, limestone, grain, and coal industries, Other industries, including milling and hydrolectric generation, have spanned the decades. | | | |
| Effigy Mounds National Monument, Harpers Ferry | | | | | | | | |
| lowa DNR Guttenberg Fish Hatchery & Aquarium, Guttenberg | | | | | | | | |
| National Mississippi River Museum & Aquarium, Dubuque | | | | | | | | |
| Mines of Spain Recreation Area/E.B. Lyons Interpretive Center, Dubuque | | | | | | | | |
| Hurstville Interpretive Center, Naquoketa | | | | | | | | |
| The Sawmill Museum, Clinton | | | | | | | | |
| Mississippi River Eco Tourism Center, Camanche | | | | | | | | |
| Buffalo Bill Museum & River Pilots Pier, LeClaire | | | | | | | | |
| Putnam Museum of History & Natural Science, Davenport | | | | | | | | |
| Nahant Marsh Education Center, Davenport | | | | | | | | |
| Muscatine History & Industry Center, Muscatine | | | | | | | | |
| Foolesboro Indian Mounds & Museum, Wapello | | | | | | | | |
| Old Fort Madison, Fort Madison | | | | | | | | |
| George M. Verity Riverboat Nuseum, Keokuk | | | | | | | | |

