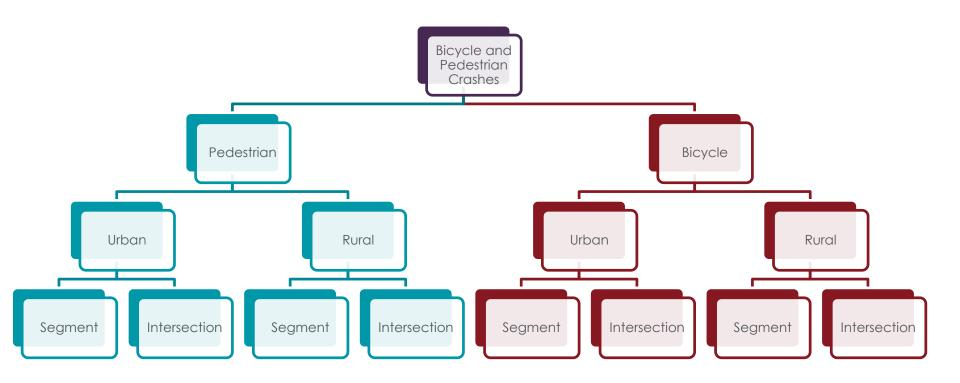




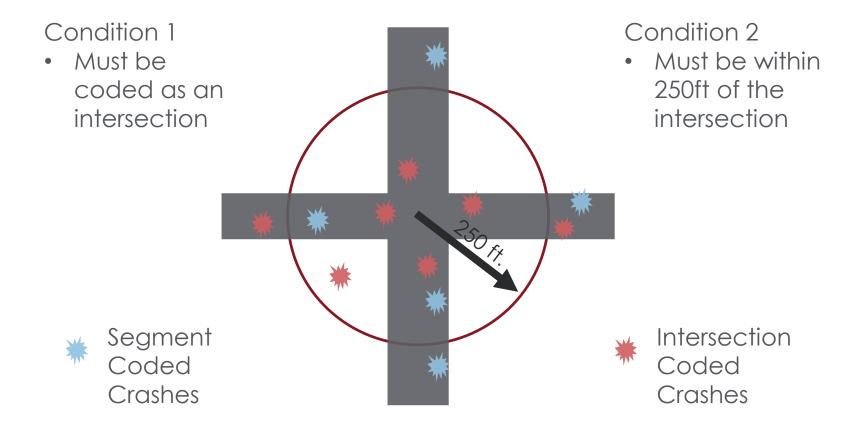
• Data Sources

- Crash Data 2009-2018
- Intersection Database
- Roadway Data (RAMS)
- Software
 - ArcGIS
 - SQL Developer





Defining Intersection Crashes



4



Intersections

- Attributes included
 - AADT
 - Intersection Angle
 - Intersection type
 - Number of Lanes
 - Number of Legs
 - Speed Limit
 - Traffic Control



Segments

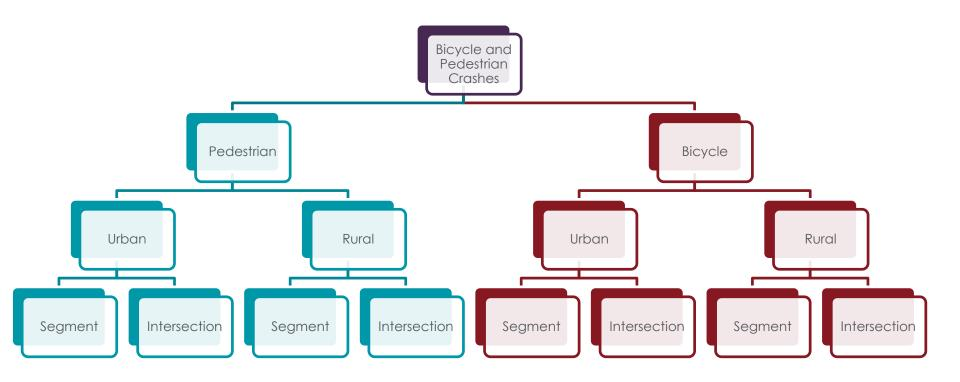
- Attributes included
 - AADT
 - Median Type
 - Number of Lanes
 - Parking Type
 - Shoulder Rumble
 - Shoulder Type
 - Shoulder Width
 - Speed Limit



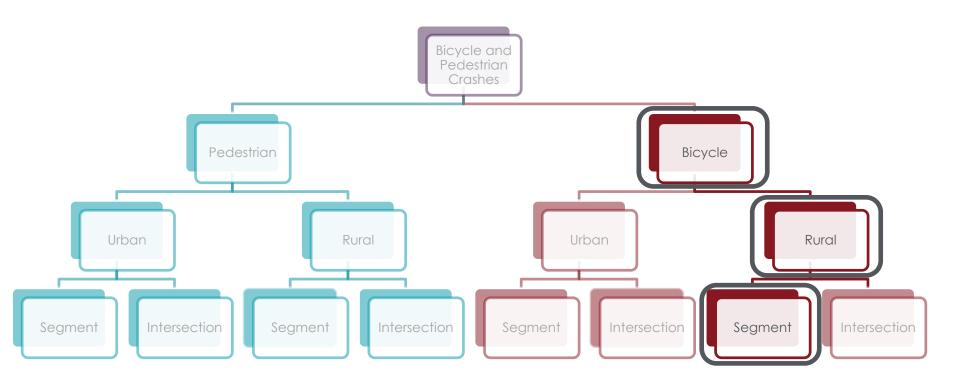
Normalization, Weighting, and Composite score

- Normalization
 - For each element a rate is developed based on the number of crashes and associated mileage related to that attribute.
 - A normalized Score of 1-10 is developed based on the range of possible values for each element attribute.
- Weighting
 - Once all the elements have been normalized to a common scale a weighting multiplier is applied.
 - This is essentially done for two reasons
 - To eventually have a composite score from 0-100
 - In the future the ability to emphasize elements over each other.
- Composite Scores
 - After weighting, all the weighted element scores are added together for each segment or intersection which makes up a composite score.









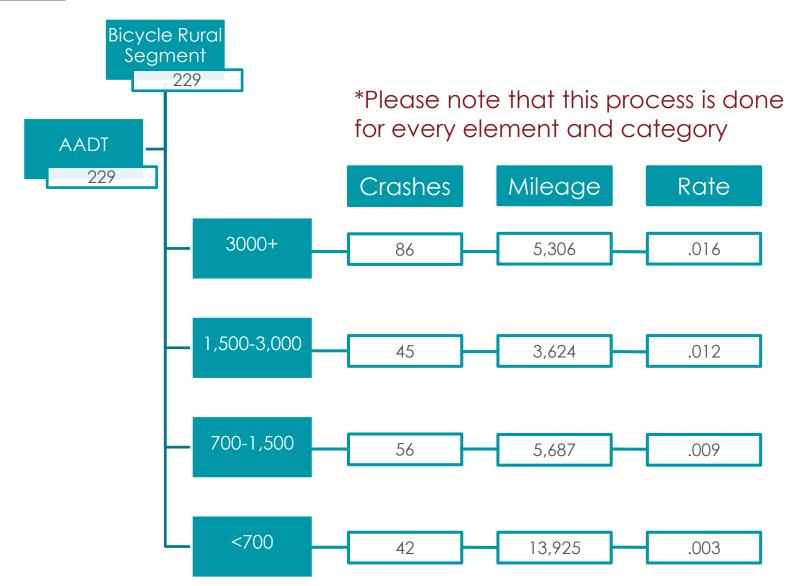


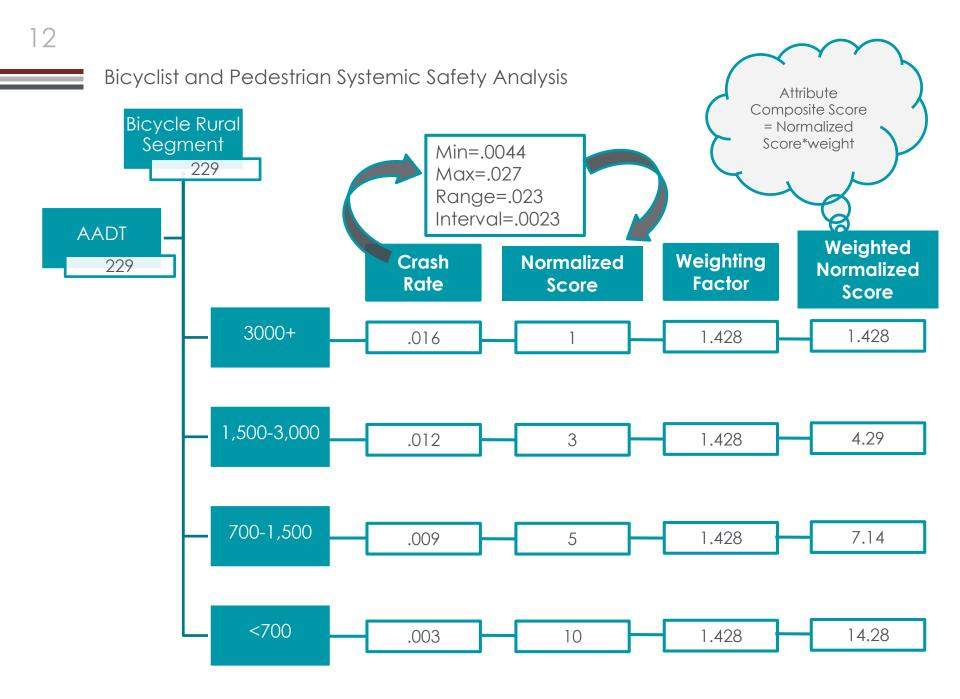
Segments

Attributes included



- Median Type
- Number of Lanes
- Parking Type
- Shoulder Rumble
- Shoulder Type
- Shoulder Width
- Speed Limit







Composite Scoring

• Elements - AADT 14.28 - Speed Limit 12.85 Number of Lanes 14.28 71.38 Shoulder Width 1.42 – Shoulder Type 12.85 - Median Type 1.42 - Shoulder Rumble 14.28



Additional Elements to Consider

- Spatial Elements
 - Proximity to existing non-motorist infrastructure
 - Proximity to transit stops
 - Proximity to schools
- Crash Data
 - Segment level non-motorist crashes
- Estimated exposure
 - University of Iowa study/analysis



Anticipated Outputs

- Segment and intersection
 based results
 - Statewide network screening
- Deliverables
 - Technical memo
 - Interactive online maps
 - Special Requests
- Emphasis
 - User friendly
 - Interactive





THANK YOU FOR YOUR TIME AND ATTENTION

Samuel Sturtz

Transportation Planner Systems Planning Bureau 515-239-1788 Samuel.sturtz@iowadot.us