

Mobilizing Tomorrow

GOAL 2: Manage and Optimize Transportation Infrastructure and Services

MAP-21 focuses on a fix-it first mentality, encouraging regions to prioritize the protection of prior investments and to improve upon their safety and reliability.





Data Bike

- Bike-based data-collection vehicle
- Collect pavement-condition data for all paved trails within Central Iowa
- Inform a long-term maintenance strategy for Central lowa's trail network

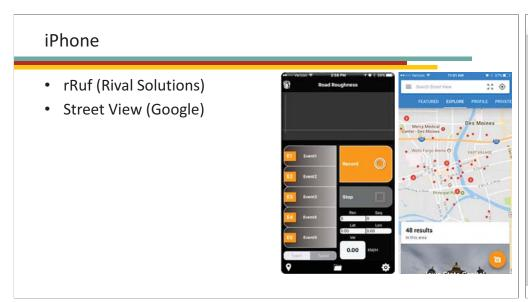


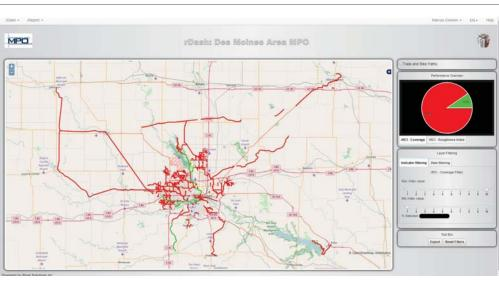








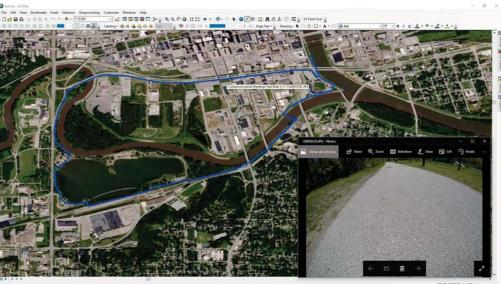
















Data Collection

- Data Collection began June 21
- Data Collection completed by intern from partnering organization INHF
- 52% of trails collected
- 2,700+ photos uploaded to Google Street View
 - Over 30,000 views to date
- 75,000+ photos taken via GoPro



Project Partners





