Division Director Legal

State Director

DEPARTMENT OF TRANSPORTATION COMMISSION ORDER

Division/Burea		ing, Programming arms Planning Bureau	nd Modal Divis	sion	Order No.			
Submitted by	Craig Markl	ey	Phone No.	515-239-1027	Meeting Date	Septer	mber 8, 202	20
Title Sta	te Recreation	al Trails Program	Funding Reco	mmendations				
DISCUSSION	BACKGROUND:							
		ent round of application. The following re		_		al Trails	s Program	
H L	ligh Trestle T ittle River Sc accoon River	il – Bluff Road Co rail Extension to O enic Pathway – Ph Valley Trail to Hi n (Dallas County O	ralabor Road ase I (Decatur gh Trestle Tra	(Ankeny) r County Conservail Connector Pha		\$ 2 \$ 1	65,000 95,060 61,800	
T		race Rail Trail Pha					76,522	
Total						\$1,0	000,000	
PROPOSAL/A	CTION RECOMN	IENDATION:						
	ecommended mendations, a	the Commission ap as listed.	oprove the Sta	nte Recreational 7	Гrails Progran	n fundin	g	
COMMISSIO	N ACTION:				Arnold Fehrman Juckette	Aye	Vote Nay	Pass
Moved by		Seconded by			Maher			
					Putney Rielly			

Yanney







State Recreational Trail Program

- Created in 1988
- Available to cities, counties, state agencies, local governments, or non-profit organizations through an application program
- Purpose is to establish recreational trails in lowa for the use, enjoyment and participation of the public.



Project Evaluation Criteria

- Need in terms of population to be served and existing trails in the area (25 points)
- Compatibility with local, areawide, regional or statewide plans (15 points)
- Benefits of multiple uses and recreational opportunities (20 points)
- Quality of the site (25 points)
- Economic benefits to the local area (10 points)
- Special facilities for disabled users (5 points)
- Project is "shovel ready" and will be completed by 6-30-2023 (25 points)
- Projects with cash match (5 points)



Available Funding and Application Summary

- Available Funding:
 - FY 2021 Legislative appropriation from the Rebuild lowa Infrastructure Fund: \$1,000,000
- Application Summary:
 - Total number of projects: 24
 - Total project costs: \$24,214,380
 - Total amount requested: \$7,219,414



List of Applications Recommended

PROJECT NAME	SPONSOR	SCORE	TOTAL PROJECT COST	REQUESTED AMOUNT (% of Total Project Cost)	RECOMMENDED AMOUNT (% of Total Project Cost)
Raccoon River Valley Trail to High Trestle Trail Connector Phase IV Construction	Dallas County Conservation	113	\$669,300	\$201,618 (30%)	\$201,618 (30%)
High Trestle Trail Extension to Oralabor Road (Ankeny)	Ankeny	112	\$2,231,700	\$400,000 (17%)	\$295,060 (13%)
<u>Tatonka Ska Trace</u> <u>Rail Trail Phase III(c)</u>	Dickinson County	111	\$867,022	\$176,522 (20%)	\$176,522 (20%)

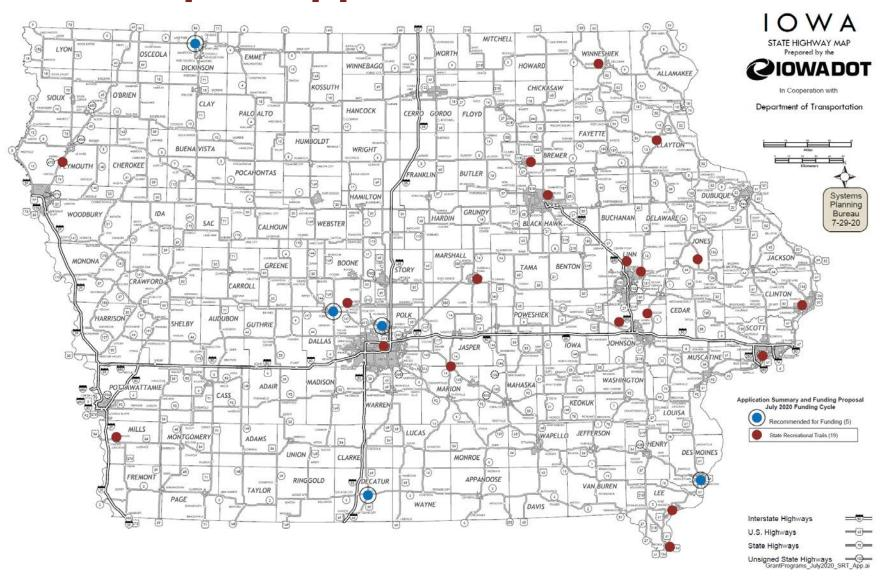


List of Applications Recommended

PROJECT NAME	SPONSOR	SCORE	TOTAL PROJECT COST	REQUESTED AMOUNT (% of Total Project Cost)	RECOMMENDED AMOUNT (% of Total Project Cost)
Flint River Trail-Bluff Road Connector	Burlington	106	\$515,000	\$165,000 (32%)	\$165,000 (32%)
<u>Little River Scenic</u> <u>Pathway – Phase 1</u>	Decatur County Conservation	104	\$631,800	\$161,800 (25%)	\$161,800 (25%)



Map of Applications Received





QUESTIONS?

Craig Markley, Systems Planning Bureau craig.markley@iowadot.us
515-239-1027

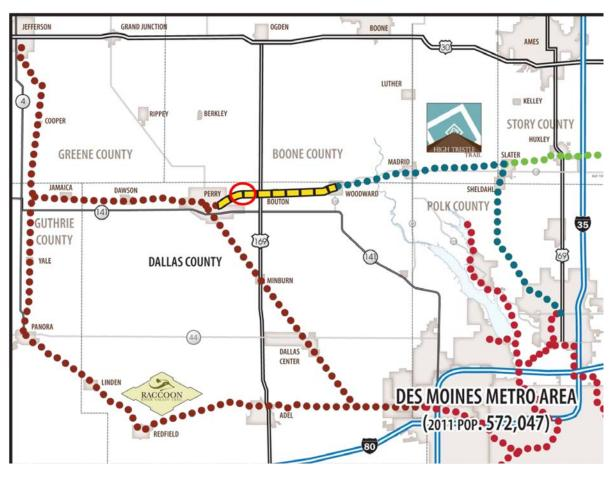


Raccoon River Valley Trail to High Trestle Trail Connector Phase III Construction (Dallas County Conservation Board)

This project is a 0.34-mile paved segment of the connector trail from 130th Street to M Avenue in Dallas County. Upon completion of all phases of construction, the 9-mile connector trail will link the Raccoon River Valley Trail and the High Trestle Trail between Perry and Woodward.

Total Cost: \$669,000

Requested: \$201,618 (30%)





High Trestle Trail Extension to Oralabor Road Project(Ankeny)

This project extends the High
Trestle Trail 1.15 miles from SE
Magazine Road to a direct
connection with the Gay Lea Wilson
and Oralabor Gateway Regional
Trails, located on the south side of
SE Oralabor/Iowa 150. The project
will include a trail bridge at SE
Oralabor/Iowa 150.

Total Cost: \$2,231,700

Requested: \$ 400,000 (17%) Recommended: \$ 295,060 (13%)





Tatonka Ska Trace Rail Trail Phase III(c) (Dickinson County)

This project starts at the North Harbor Tunnel (West Okoboji Trail) at the junction of Iowa 86 and 155th Street. It then travels 1.15 miles north where it connects with Tatonka Ska Trace –Phase III(b), approximately 0.55 miles north of Jct. Hwy 86 and Hwy 9. This project connects West Okoboji Trail and Spine Trail. Over 35 miles of trail.

Total Cost: \$867,022

Requested: \$176,522 (20%)





Flint River Trail-Bluff Road/North Bottoms Connector (Burlington)

This project will construct 0.23 mile of paved trail parallel to Bluff Road. Bluff Road is the designated route of the Mississippi River Trail. This segment will finalize the Flint River Trail within the city of Burlington and create a continuous 3.0 mile trail connecting 2.25 miles of existing trail from the north city limits with 0.80 mile of existing trail to the Burlington Riverfront in the south.

Total Cost: \$ 515,000

Requested: \$ 165,000 (32%)



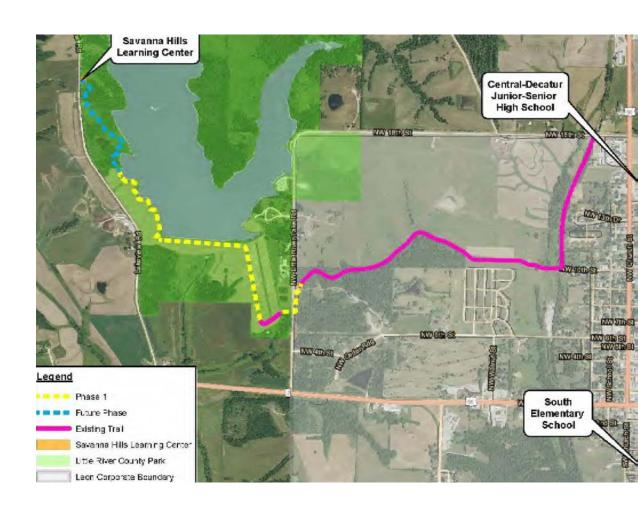


Little River Scenic Pathway Phase 1 (Decatur County Conservation Board)

This project extends the Little River Scenic Pathway (which connects to the city of Leon) 1.2 miles from the current trailhead east of Little River Recreation Area, crossing NW Little River Lake Road into the park, along the dam on the south side of the lake and to the north along the lake's shoreline.

Total Cost: \$631,800

Requested: \$161,800 (25%)





PROJECT NAME	SPONSOR	SCORE	TOTAL PROJECT COST	REQUESTED AMOUNT (% of Total Project Cost)	RECOMMENDED AMOUNT (% of Total Project Cost)
Rolling Prairie Trail Extension	Waverly	101	\$294,000	\$220,000 (75%)	\$0
Pony Hollow Trail Extension - Phase 1	Clayton County Conservation Board	99	\$854,233	\$640,400 (74%)	\$0
Connecting Fort Madison! Phase 4 - 48 th Street Trail Connection	Fort Madison	97	\$440,840	\$300,000 (68%)	\$0
Red Rock Prairie Trail	Jasper County Conservation Board	96	\$3,398,000	\$312,249 (9%)	\$0
Let's Konnect! Riverfront Trail	Keokuk	95	\$1,058,316	\$334,072 (31%)	\$0



PROJECT NAME	SPONSOR	SCORE	TOTAL PROJECT COST	REQUESTED AMOUNT (% of Total Project Cost)	RECOMMENDED AMOUNT (% of Total Project Cost)
Plywood Trail Phase 1A	Le Mars	94	\$1,279,973	\$350,000 (27%)	\$0
Wapsipinicon Trail Phase 2	Jones County Conservation Board	92	\$513,240	\$170,000 (32%)	\$0
Grant Wood Trail Gap Connection	Linn County Conservation Board	92	\$1,271,000	\$200,000 (15%)	\$0
Cedar Valley Nature Trail Bridge C1 Repairs	Black Hawk County Conservation Board	91	\$208,800	\$156,600 (75%)	\$0



PROJECT NAME	SPONSOR	SCORE	TOTAL PROJECT COST	REQUESTED AMOUNT (% of Total Project Cost)	RECOMME NDED AMOUNT (% of Total Project Cost)
High Trestle Trail to City of Boone Trail Phase I	Boone County Conservation Board	87	\$929,000	\$350,000 (37%)	\$0
13 th Avenue North Recreational Trail	Clinton	87	\$740,653	\$340,653 (45%)	\$0
Glenwood Trail Project	Glenwood	86	\$723,000	\$143,000 (19%)	\$0
Clear Creek Trail Half Moon Avenue to F. W. Kent Park	Johnson County Conservation Board	86	\$1,015,000	\$350,000 (34%)	\$0
Grant Wood Trail Paving – Waldo's Rock to Oxley Road	Linn County Conservation Board	83	\$790,000	\$400,000 (50%)	\$0



PROJECT NAME	SPONSOR	SCORE	TOTAL PROJECT COST	REQUESTED AMOUNT (% of Total Project Cost)	RECOMMENDED AMOUNT (% of Total Project Cost)
Solon Recreation and Nature Area (SRNA)/Hoover Trailhead Restroom and Shelter	Solon	80	\$107,620	\$80,715 (75%)	\$0
Dry Run Trail Segment 1 Connection to the Greenbelt	Winneshiek County Conservation Board	77	\$1,106,600	\$500,000 (45%)	\$0
Neal Smith Rehabilitation Phase 2	Des Moines	74	\$900,000	\$450,000 (50%)	\$0
Iowa's River Edge Trail Paving Towards Iowa River	Marshalltown	72	\$950,000	\$300,000 (31%)	\$0



PROJECT NAME	SPONSOR	SCORE	TOTAL PROJECT COST	REQUESTED AMOUNT (% of Total Project Cost)	RECOMMENDED AMOUNT (% of Total Project Cost)
First Bridge	River Action	69	\$2,696,903	\$500,000 (18%)	\$0