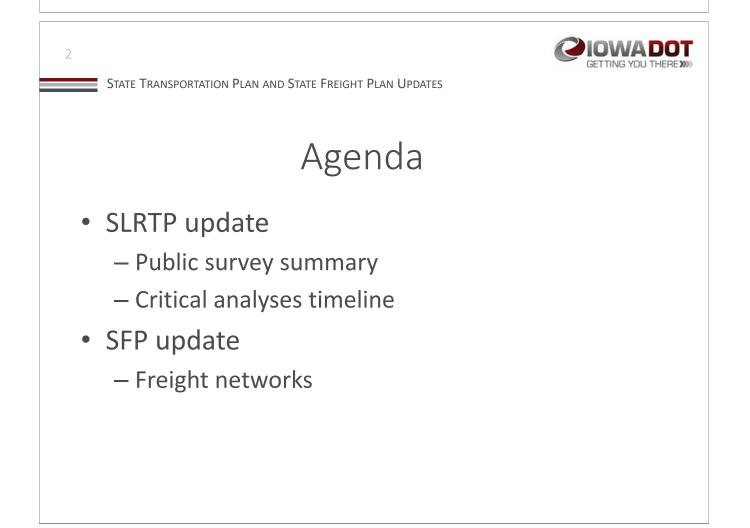


State Transportation Plan & State Freight Plan 2022 Updates

MPO/RPA Quarterly Meeting June 23, 2021





Long Range Transportation Plan **Public survey summary**



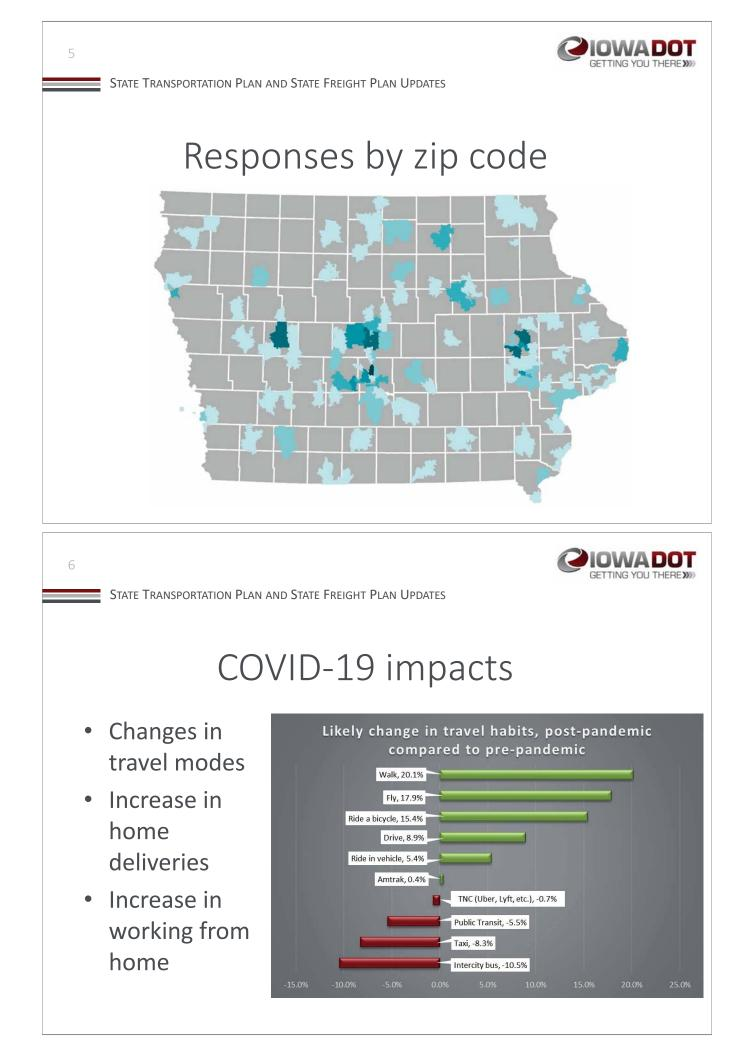
STATE TRANSPORTATION PLAN AND STATE FREIGHT PLAN UPDATES

Public input survey

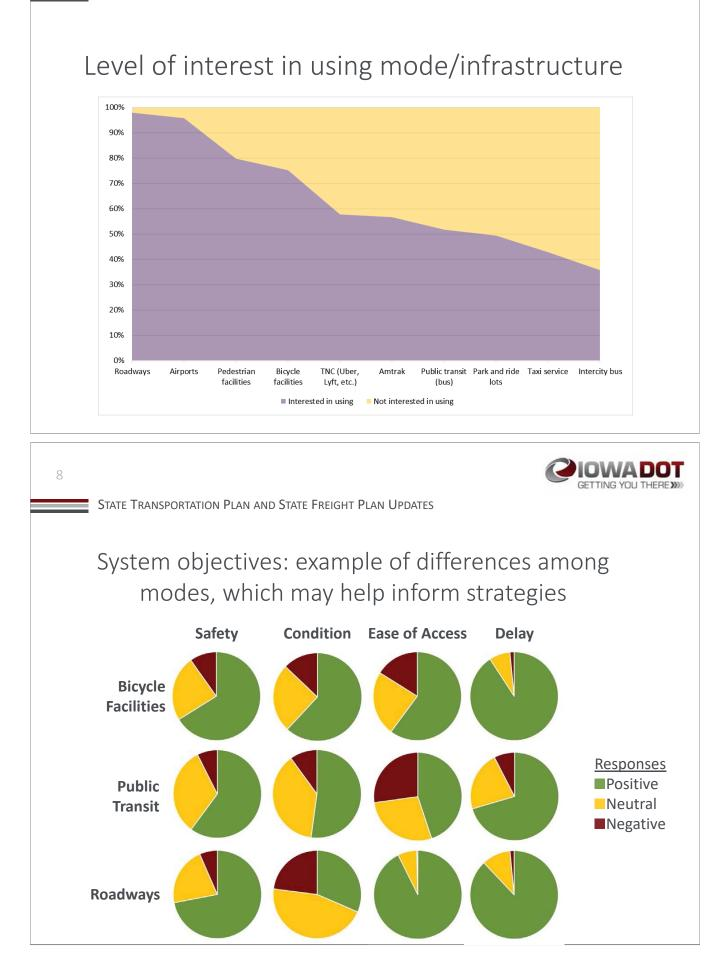
- Was available May 19 June 8
- Advertised through press release, social media, and extensive stakeholder distribution
- 281 responses

4

- Good geographic coverage, but limited media coverage and general participation
- Results still provide good feedback; considering options for conducting another similar survey





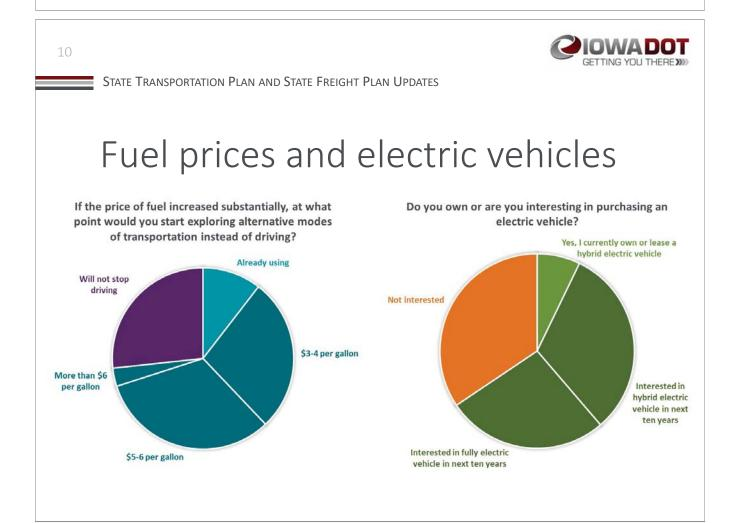




System objectives

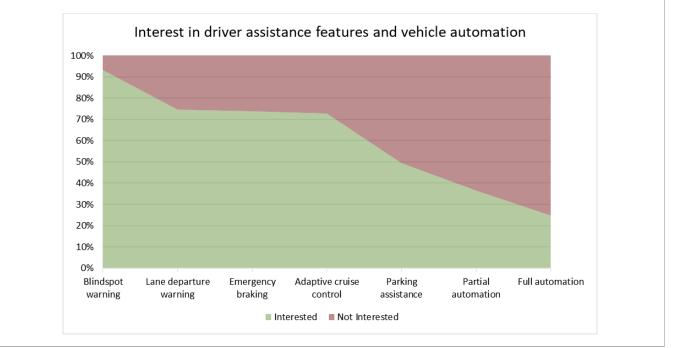
• Modes/infrastructure ranked by percent of positive responses

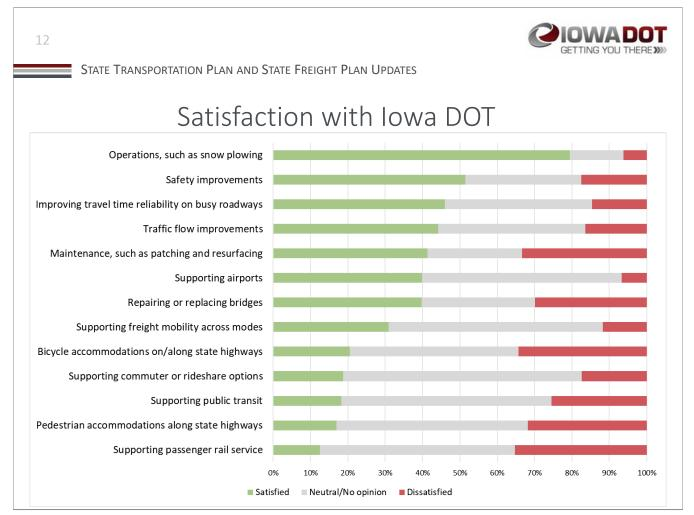
	Safety	Condition	Accessibility	Delay	Average
Airports	1	1	2	7	2.75
Pedestrian facilities	3	4	3	1	2.75
Bicycle facilities	4	2	4	2	3
Roadways	2	8	1	3	3.5
TNC (Uber, Lyft, etc.)	8	3	5	5	5.25
Public transit (bus)	6	5	7	6	6
Park and ride lots	7	6	8	4	6.25
Amtrak	5	7	10	10	8
Taxi service	10	9	6	9	8.5
Intercity bus	9	10	9	8	9





Future technology options







Long Range Transportation Plan Critical analyses timeline


14



STATE TRANSPORTATION PLAN AND STATE FREIGHT PLAN UPDATES

Critical analyses timeline

- Infrastructure condition analysis (ICE) complete
- Operations analysis (ICE-OPS) complete
- Freight network updates complete
- Bottlenecks analysis (INRIX) complete
- Capacity analysis (iTRAM) July
- Safety analysis late summer
- Resiliency analysis late summer
- Modal systems analysis ongoing
- Accessibility/equity analysis TBD



State Freight Plan Freight Networks

MPO/RPA Quarterly | June 23, 2021



Multimodal networks

- Objective
 - Designate freight network locations to protect and enhance for improved freight mobility
- Methodology and components
 - Iowa Multimodal Freight Network
 - National Multimodal Freight Network
- Next steps



STATE TRANSPORTATION PLAN AND STATE FREIGHT PLAN UPDATES

Iowa Multimodal Freight Network

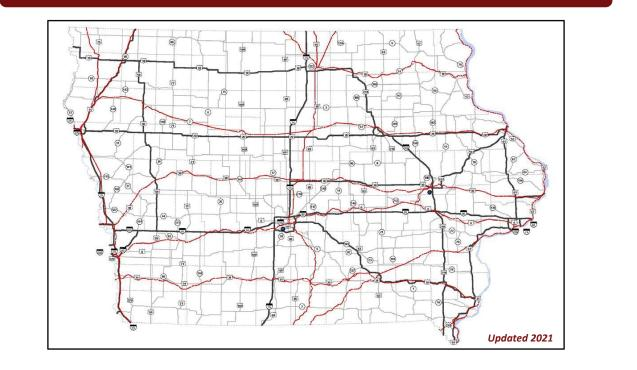
AIR	Top cargo airports
HIGHWAY	Truck traffic (30% truck traffic* or 1,000 AADT*) Oversize/overweight permitted loads (1,000 permits annually*)
RAIL	Tonnage per line (5 million tons per mile*)
WATERWAY	Marine highways

*based on a multiyear average

18



Iowa Multimodal Freight Network





STATE TRANSPORTATION PLAN AND STATE FREIGHT PLAN UPDATES

National Multimodal Freight Network

AIR	Top 50 cargo airports
HIGHWAY	National Highway Freight Network (Primary Highway Freight System, Interstates, Critical Rural and Urban Freight Corridors)
RAIL	Class I railroads Other strategic Class II and III railroads
WATERWAY	Major coastal ports Inland and intercoastal waterways Great Lakes, St. Lawrence Seaway Coastal and ocean routes

20





MAPA S. Expressway, 23rd, 29th (I-29/80 to Bartlett Grain) IA 92, H. Langdon Blvd (I-29 to Intermodal Yard)

AAMPO 13th, Dayton (I-35 to Old Bloomington) Dayton (US 30 to 13th) US 30, Dayton, 18th (I-35 to Mannatts)

DMAMPO US 69, Maury, 15th, MLK (I-235 to DSM Transload) IA 160, State (I-35 to John Deere DSM Works)

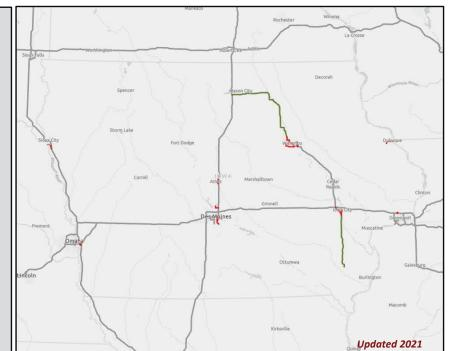
INRCOG US 218 (I-380 to Waterloo boundary) Plaza, Dubuque, Elk Run (I-380 to Newell) US 20, IA 58 (I-380 to Greenhill)

CORRIDOR US 30 (C St SW to Edgewood) Wright Bros Blvd (I-380 to Cessna)

MPOJC US 218 (I-80 to Poweshiek) Old Hwy 218 (US 218 to Gringer Ag) IA 1, US 6, Gilbert, Court (US 218 to Front)

ECIA US 20 (IL to Swiss Valley Rd)

BISTATE IA 130, Hillandale, Enterprise (I-80 to Transload)

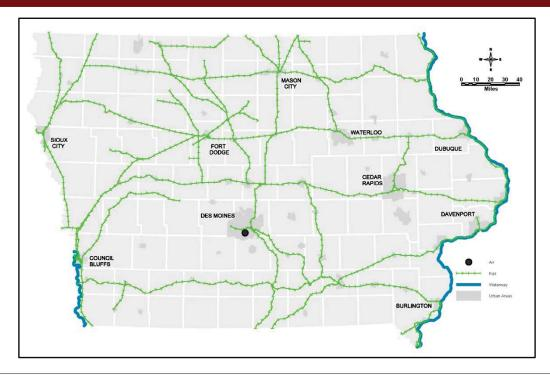


22



STATE TRANSPORTATION PLAN AND STATE FREIGHT PLAN UPDATES

National Multimodal Freight Network - nonhighway





Next steps

- Submit formal request to FHWA for CUFC/CRFC designations
- Utilize for design considerations, implementation strategies, improvements, prioritization, etc.



THANK YOU FOR YOUR TIME AND ATTENTION

Sam Hiscocks Freight Planning Coordinator 515-239-1004 samuel.hiscocks@iowadot.us