Division Director Legal

State Director

DEPARTMENT OF TRANSPORTATION COMMISSION ORDER

			COMMISSIC	ON ORDER				
Division/Burea	u/Office		velopment Division Bureau		Order No.			
Submitted by	Debra	Arp	Phone No.	515-239-1681	Meeting Date	April 9	, 2024	
Title Sta	atewide	Transportation A	lternatives Set-aside	Program Funding	Recommend	lations		
DISCUSSION	/BACKGF	ROUND:						
Alten		Set-aside Progran	applications for fundamental has been completed					
Safe l	Routes 1	to School Projects						
S 3	Counc Safe Rou ord Street	il of Governments utes to School & I et Sidewalk Exten	ship (Iowa Northlands) Recreational Trails Pl sion Project (Anamo Routes to School (G	hase I (Logan) sa)		\$ 258 \$ 652 \$ 650 \$ 581	,212 ,000	
<u>All O</u>	ther Pro	ojects						
((F J.	County Clear Cr Grant St Iickman owa Riv Replac	y Conservation Boreek Trail (Johnson reet South Realign Interchange Bicyver's Edge Trail Scement (Hardin Co	ridge Rehabilitation (pard) In County Conservationment (Bondurant) In Vicle/Pedestrian Facility and South Founty Conservation In Indiana Inches Inche	on Board) ities (Clive) Fork Bridge Board)	ire)	\$1,612 \$1,800 \$ 500 \$ 800 \$2,000 \$1,014	,000 ,000 ,000 ,000	
Total						\$9,869	,044	
It is re	ecomm	RECOMMENDATION: ended the Commi ding recommenda	ssion approve the Stations as listed.	ntewide Transport	ation Alterna	tives Set-	-aside	
COMMISSIO	ON ACTIO	N:			Arnold Fehrman	Aye	Vote Nay	Pass
Moved by		Se	conded by		Gaesser Juckette			
, <u> </u>			-		Rielly Stutsman			

Yanney







- Current version of former Transportation Enhancement program that has existed since 1991
- Majority of funding is distributed to Iowa's MPOs and RPAs, but \$5 million reserved for statewide projects annually with 20% target for Safe Routes to School projects
- Eligible activities may include:
 - On-road and off-road non-motorized trail facilities, safe routes for nondrivers, conversion of abandoned rail corridors for trails, preservation/rehabilitation of historic transportation facilities among others
 - Federal Recreational Trails Program eligible activities
 - Infrastructure-related or non-infrastructure related Safe Routes to School Projects
 - Scenic Byways



Project Evaluation Criteria

- Statewide or multi-regional impact of the project (25 points)
- Connectivity and Completion of Trail Linkages (15 points)
- Alignment with Local, Regional, or Statewide Planning Documents (15 points)
- Federal-aid Highway Project Development Process, Understanding and Capacity (10 points)
- Contribution Toward Safety for All Transportation Modes (10 points)
- Enhancement of Statewide Tourism Benefits (10 points)



Project Evaluation Criteria (continued)

- Leverage of other funding sources(10 points)
- Need for the proposed project (10 points)
- Addresses high-need areas (10 points)
- Improve accessibility (5 points)
- Long-term maintenance plan (5 points)
- Project readiness (5 points)



Available Funding and Application Summary

Available Funding

Safe Routes to School (SRTS) Funding Target: \$2,000,000

All Other Projects Funding Target: \$8,000,000

- Total Funding Available: \$10,000,000

Application Summary

Total number of projects: 28

Total project costs: \$50,078,218

Total amount requested: \$20,962,374

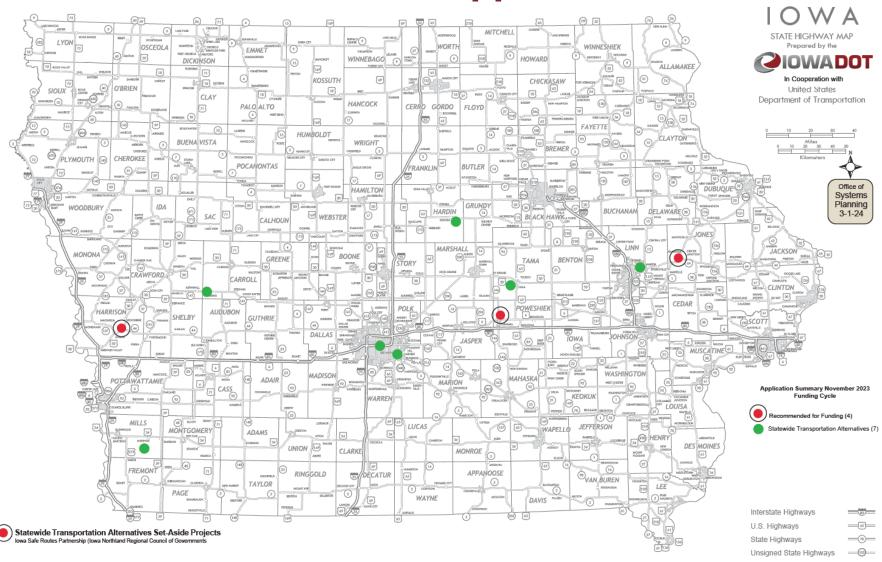


Safe Routes to School Applications Recommended

PROJECT NAME	SPONSOR	SCORE	TOTAL PROJECT COST	REQUESTED AMOUNT (% of Total Project Cost)	RECOMMENDED AMOUNT (% of Total Project Cost)
<u>Iowa Safe Routes</u> <u>Partnership</u>	lowa Northland Regional Council of Governments	97	\$322,635	\$258,108 (80%)	\$258,108 (80%)
Safe Routes to School & Recreational Trails Phase 1	Logan	80	\$1,193,761	\$652,212 (55%)	\$652,212 (55%)
3rd Street Sidewalk Extension Project	Anamosa	73	\$1,208,300	\$650,000 (54%)	\$650,000 (54%)
Washington Avenue Safe Routes to School	Grinnell	72	\$727,364	\$581,891 (80%)	\$581,891 (80%)



Safe Routes to School Applications Received



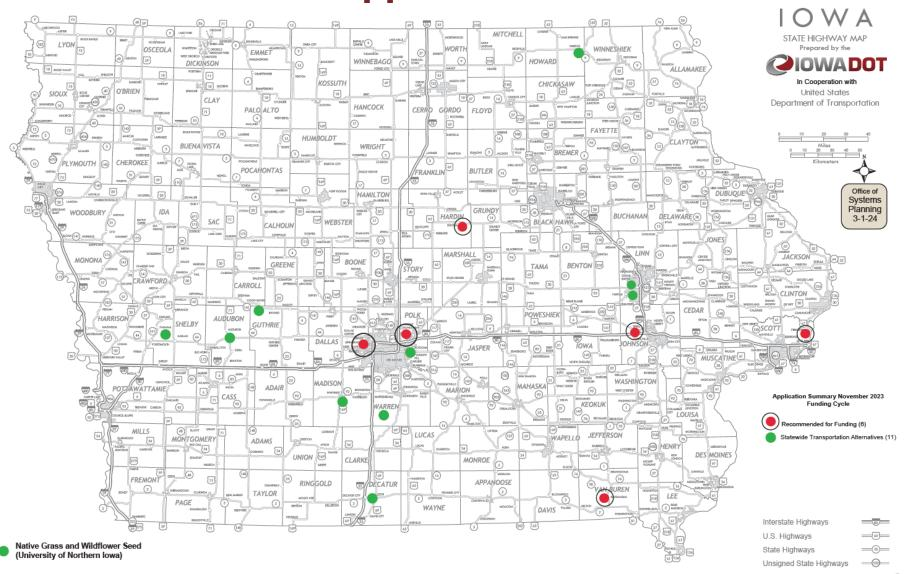


All Other Applications Recommended

PROJECT NAME	SPONSOR	SCORE	TOTAL PROJECT COST	REQUESTED AMOUNT (% of Total Project Cost)	RECOMMENDED AMOUNT (% of Total Project Cost)
lowa River's Edge Trail Surfacing and South Fork Bridge Replacement	Hardin County Conservation Board	118	\$3,990,000	\$2,000,000 (50%)	\$2,000,000 (50%)
Clear Creek Trail	Johnson County Conservation Board	109	\$3,714,481	\$1,800,000 (48%)	\$1,800,000 (48%)
Grant Street South Realignment	Bondurant	102	\$3,251,000	\$500,000 (15%)	\$500,000 (15%)
Hickman Interchange Bicycle/Pedestrian Facilities	Clive	98	\$6,830,000	\$800,000 (12%)	\$800,000 (12%)
Bentonsport Pedestrian Bridge Rehabilitation	Van Buren County Conservation	96	\$2,039,500	\$1,612,000 (79%)	\$1,612,000 (79%)
Mississippi River Trail Eagle Ridge Road to May Street	LeClaire	95	\$1,268,542	\$1,014,833 (80%)	\$1,014,833 (80%)



All Other Applications Received





QUESTIONS?



Iowa Safe Routes Partnership (Iowa Northland Regional Council of Governments)

A comprehensive program that provides support to communities by implementing SRTS initiatives, including pedestrian and bicycle safety education through encouragement activities both inside and outside the classroom. The project is a collaboration among INRCOG, Upper Explorerland Regional Planning Commission (UERPC), and the Iowa Bicycle Coalition.

Total Cost: \$322,635

Requested: \$258,108 (80%)



CIOWADOT

Safe Routes to School & Recreational Trails Phase 1 (Logan)

This project will construct a 0.81-mile trail and improvements to an at-grade crosswalk at Iowa 127 to improve connectivity between west and east sides of town and address a significant community concern of connectivity to Logan-Magnolia Community School District (Lo-Ma CSD), a Pre-K-12 school located on the north side of town. The project is the first phase of an over 5-mile planned trail in Logan.

Total Cost: \$1,193,761

Requested: \$652,212 (55%)





3rd Street Sidewalk Extension Project (Anamosa)

The 3rd Street Sidewalk Extension Project in Anamosa will connect students in east Anamosa with the schools located in west Anamosa across U.S. 151 by constructing sidewalk and trail segments approximately 1-mile in length and a pedestrian crossing of Iowa 64.

Total Cost: \$1,208,300

Requested: \$650,000 (54%)





Washington Avenue Safe Routes to School (Grinnell)

This Project will add 0.6-mile of sidewalk on Washington Avenue allowing students to walk or bike to Davis Elementary school safely from both the east and west sides of Grinnell.

Total Cost: \$727,364

Requested: \$581,891 (80%)



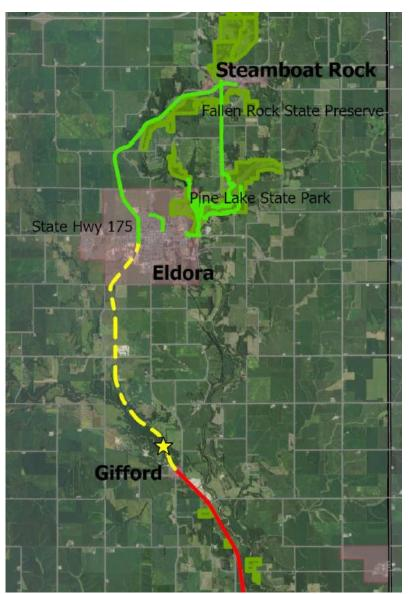


Iowa River's Edge Trail Surfacing and South Fork Bridge Replacement (Hardin County Conservation Board)

This project phase will extend paving of the Iowa River's Edge Trail 5.5 miles from Iowa 175 in Eldora, crossing 5 rehabilitated rail bridges, to 285th Street in Gifford. It will also rehabilitate a 235 linear foot bridge over the South Fork of the Iowa River. The Iowa River's Edge Trail is a planned 34-mile trail connecting Steamboat Rock in Hardin County and Marshalltown in Marshall County.

Total Cost: \$3,990,000

Requested: \$2,000,000 (50%)





Clear Creek Trail to F.W. Kent Park (Johnson County Conservation Board)

This project includes trail construction along two segments of the Clear Creek Trail that will contribute to connecting Iowa City to F.W. Kent Park and eventually the Amana Colonies. Grading, excavation, retaining wall construction and subbase installation along Half Moon Avenue as well as an underpass of U.S. 6 near F. W. Kent Park will be completed.

Total Cost: \$3,714,481

Requested: \$1,800,000 (48%)



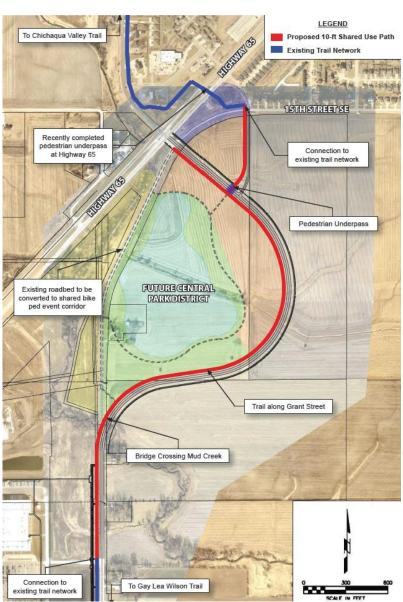


Grant Street South Realignment (Bondurant)

This project will construct a 6,200-foot trail parallel to realigned Grant Street South between U.S. 65 to the north and 32nd Street to the South as well as a pedestrian underpass connecting 15th Street South with realigned Grant Street South. The project contributes to a future connection between the Chichaqua Valley Trail and Gay Lea Wilson Trail.

Total Cost: \$3,251,000

Requested: \$500,000 (15%)



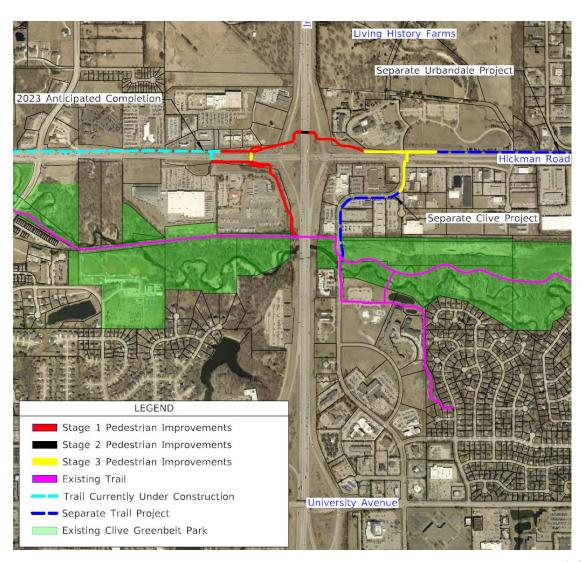


Hickman Interchange Bicycle/Pedestrian Facilities (Clive)

This project will construct bicycle and pedestrian facilities as part of the Interstate 35/80 and Hickman Road interchange reconstruction project. The project includes construction of a regional trail connection between the Raccoon River Valley Trail and the Clive Greenbelt Park and trail system.

Total Cost: \$6,830,000

Requested: \$800,000 (12%)





Bentonsport Pedestrian Bridge Rehabilitation (Van Buren County Conservation Board)

This project will repair and retrofit damaged iron members, tuckpoint stone supports, remove remnants of the old wood and asphalt roadbed, and replace the aging wood pedestrian walkway on the 1882 five-span Des Moines River truss bridge in the Bentonsport National Historic District.

Total Cost: \$2,039,500

Requested: \$1,612,000 (79%)



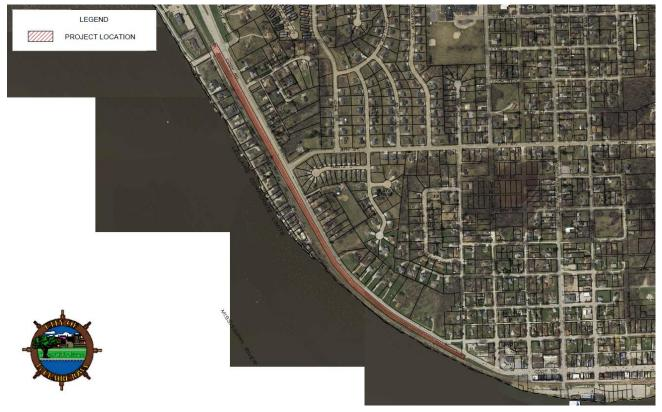


Mississippi River Trail Eagle Ridge Road to May Street (LeClaire)

This project will construct a 4,500-foot trail along U.S. 67 in LeClaire as part of the Mississippi River Trail connecting commercial districts from Eagle Ridge Road to May Street.

Total Cost: \$1,268,542

Requested: \$1,014,833 (80%)



Program

CIOWADOT

Safe Routes to School

Applications Not Recommended for Award

PROJECT NAME	SPONSOR	SCORE	TOTAL PROJECT COST	REQUESTED AMOUNT (% of Total	RECOMMENDED AMOUNT (% of Total Project Cost)
Independence Trail	Manning	67	\$636,000	\$508,800 (80%)	\$0
Des Moines Metropolitan Safe Routes to School Project	lowa Bicycle Coalition	64	\$226,786	\$181,429 (80%)	\$0
Eldora Safe Routes to School	Eldora	62	\$311,000	\$248,000 (50%)	\$0
Pedestrian Hybrid Beacon at W.16th Street and U.S. 63	Tama	54	\$210,000	\$168,000 (80%)	\$0
Malvern Safe Route to School Wolverine Trail	Malvern	50	\$529,183	\$303,680 (57%)	\$0
Marion Schools Sidewalk Gap Infill	Marion	45	\$562,520	\$402,000 (71%)	\$0
Carlisle Safe Routes to School	Carlisle	30	\$805,305	\$644,244 (80%)	\$0

Program



All Other Applications Not Recommended for Award

PROJECT NAME	SPONSOR	SCORE	TOTAL PROJECT COST	REQUESTED AMOUNT (% of Total Project Cost)	RECOMMENDED AMOUNT (% of Total Project Cost)
Great Western Trail Rehabilitation Phase 2	Warren County Conservation Board	87	\$2,154,000	\$1,200,000 (56%)	\$0
Wapsi Great Western Line Trail Renovation Elma to Acme	Howard County Conservation Board	85	\$2,447,411	\$1,957,928 (80%)	\$0
Native Grass and Wildflower Seed	University of Northern Iowa	79	\$400,676	\$320,541 (80%)	\$0
Little River Scenic Pathway Extension Phase 2	Decatur County Conservation Board	71	\$555,000	\$184,000 (33%)	\$0
Ballpark to Ballpark Trail Phase 2	Shelby County	68	\$903,975	\$124,885 (14%)	\$0
T-Bone Trail Resurfacing Audubon to Hamlin	Audubon County Conservation Board	64	\$1,170,000	\$936,000 (80%)	\$0

Program



All Other Applications Not Recommended for Award

PROJECT NAME	SPONSOR	SCORE	TOTAL PROJECT COST	REQUESTED AMOUNT (% of Total Project Cost)	RECOMMENDED AMOUNT (% of Total Project Cost)
Adventureland Drive NW Reconstruction 17th Ave NW to 9th Ave NW Bicycle/Pedestrian Improvements	Altoona	64	\$9,807,500	\$540,800 (6%)	\$0
Morgan Creek Trail Phase 4	Linn County Conservation Board	63	\$1,910,000	\$1,280,000 (67%)	\$0
Morgan Creek Trail Cedar River Bridge	Linn County Conservation Board	63	\$500,000	\$400,000 (80%)	\$0
Riverside Trail Rehabilitation	Coon Rapids	59	\$1,174,000	\$804,800 (69%)	\$0
Holliwell Covered Bridge Rehabilitation	Madison County	58	\$1,229,280	\$887,424 (72%)	\$0